


503. Labortan vil



503 Intertant 41

LAHONTAN'S NEW VOYAGES TO NORTH-AMERICA

EDITED BY
REUBEN GOLD THWAITES, LL.D.

VOLUME I

Volumes in A. C. McCLURG & CO.'S series of LIBRARY REPRINTS OF AMERICANA

THE EXPEDITION OF LEWIS

Reprinted from the Edition of 1814. With Introduction and Index by James K. Hosmer, LL.D. In two volumes, with photogravure portraits and maps. \$5.00 net.

HENNEPIN'S "A NEW DISCOVERY"


Exact Reprint of the Second Issue of 1698. With Introduction, Notes, and an analytical Index by Reuben Gold Thwaites, LL.D. In two volumes, with facsimiles of original title-pages and of the seven original full-page illustrations, and two large folding maps. \$6.00 net.


GASS'S JOURNAL OF THE LEWIS AND CLARK EXPEDITION

Reprinted from the Edition of 1811. With an analytical Index, and Introduction by James Kendall Hosmer, LL.D. In one volume, with facsimiles of the original title-page and of the five original illustrations, and a reproduction of a rare portrait of Gass. \$3.50 net.

LAHONTAN'S NEW VOYAGES TO NORTH AMERICA

Exact Reprint of the English Edition of 1703. With Introduction, Notes, and an analytical Index by Reuben Gold Thwaites, LL.D. In two volumes, with facsimiles of the original title-pages, and of the twenty-four maps and illustrations. \$7.50 net.





VOYAGES

THE S

TH-AMERICA

BY THE

SARON DE LAHONTAN

Now the English edition of 1703, with factivilles of that tele-pages, maps, and illustrations, and the activities of Introduction, Notes, and Index

By Reuben Gold Thornies, LLD.

"The Tour Strains and Mind Deposits," Heavy's

In Cisa Resource

CHICAGO A. C. McCLURG & CO.

NEW VOYAGES

TO

NORTH-AMERICA

BY THE

BARON DE LAHONTAN

Reprinted from the English edition of 1703, with facsimiles of original title-pages, maps, and illustrations, and the addition of Introduction, Notes, and Index

By Reuben Gold Thwaites, LL.D.

Editor of "The Jesuit Relations and Allied Documents," Hennepin's "New Discovery," etc.

In Two Volumes

VOLUME I

CHICAGO A. C. McCLURG & CO. 1905 Copyright
A. C. McCLURG & CO.
1905
Published February 25, 1905

Composition by The Dial Press, Chicago.
Presswork by The University Press, Cambridge.

CONTENTS-VOLUME I

	PAGE				
Introduction—The Editor	. ix				
LAHONTON BIBLIOGRAPHY — Victor Hugo Paltsits .	. li				
LAHONTAN'S "New Voyages to North-America"—					
Volume I.					
Title-page (facsimile of original)	. і				
Dedication to the Duke of Devonshire	. 3				
Preface	. 5				
Contents of Letters, Memoirs, Discourses, Dialogue	,				
etc., in both Volumes	. 13				
Letters I (November 8, 1683)-XXV (January 31	,				
1694)	. 25				
Memoirs of North-America; containing a Geograph-					
ical Description of that vast Continent; the Customs	3				
and Commerce of the Inhabitants, &c.					
Introductory Remarks	299				
A short Description of Canada	301				
A List of the Savage Nations of Canada	339				
A List of the Animals of Canada	343				
A Description of such Animals or Beasts, as are					
not mention'd in the Letters	345				
A List of the Fowl or Birds that frequent the South					
Countries of Canada	350				
The Birds of the North Countries of Canada .	351				


Contents

	FAGE
A Description of such Birds as are not accounted	
for in my Letters	353
A Description of the Insects of Canada	357
The Names of the Fish in the River of St. Laurence,	
from its Mouth to the Lakes of Canada .	358
The Fish that are found in the Lakes of Canada,	
and in the Rivers that fall into 'em	359
The Fish found in the River of Missispi	
A Description of the Fish that are not mention'd	
in the Letters	360
The Trees and Fruits of the South Countries of	
Canada	
The Trees and Fruits of the North Countries of	
Canada	364
A Description of the above-mention'd Trees and	
Fruits	
A Description of the Trees and Fruits of the	
Northern Countries	
A General view of the Commerce of Canada	
The Names of the Skins given in exchange, with	
their Rates	
An Account of the Government of Canada in	
General	
A Discourse of the Interest of the French, and of	
the English, in North-America	
A Table explaining fome Terms made use of in	
both Volumes	401

ILLUSTRATIONS—VOLUME I

(FACSIMILES OF ORIGINALS)

		PAGE			
A beaver; the hunting of buffaloes; savages					
drying their meat	Fronti	spiece			
Map of the Great Lakes	Facing	I			
Map of the straits of Mackinac	"	36			
"Canows made of Birch-bark" — sketches and					
plans	"	80			
"M ^r . De la Barre's camp"	"	124			
"A General Map of New France, Com. call'd					
Canada''	"	156			
"The curiofity of the Rackets, and the way of					
hunting Elks"	99	188			
"The Hunting of divers Animals"	"	220			
"The Discovery of an Ambuscade"	"	254			
"A Map of ye Long River and of some others					
that fall into that fmall part of ye Great River					
of Missispi which is here laid down " - with					
sketch-plans of a house, a vessel, and a medal	"	284			
"The Attack of Quebec"	"	316			
"The Great bay of Placentia"	"	344			
Map of Newfoundland	"	384			



INTRODUCTION

In the frontier department of the Basse-Pyrenées, once a part of the ancient province of Béarn, on gently-undulating hillsides which occupy middle ground between the broadvillage of stretching pastures and marshes of the Landes and Lahontan. the over-topping escarpments of the Pyrenées, lies the pleasant little village of Lahontan. A community of twelve hundred souls, it boasts of an interesting history, but is now almost unknown in its dreamy isolation, save that the scholar may remember that it was once the fief of the illustrious Montaigne.

About the middle of the seventeenth century, Lahontan was erected into a barony, of which Isaac de Lom, Sieur d'Arce, the father of our author, was the second baron. The Lahontan's Sieur d'Arce was famous as a civil engineer, having father. made the port of Bayonne navigable for sea-going vessels (1630–48). As a recompense for this and certain military services, Louis XIV granted to him and his heirs forever (1658) a monopoly of navigation and transportation in the harbor of Bayonne, and a pension of three thousand livres per annum for a dozen years; in later years, he was made reformer-general of Béarn, a councillor of the parlement of Navarre, a chevalier of St. Michel, and a bourgeois of Bayonne.

His first wife (Jeanne Guérin), with whom he had lived for fifteen years, having died in 1663 without issue, he contracted in his old age a second marriage, this time with Birth of Jeanne-Françoise le Fascheux de Couttes. To them our author. was born at Lahontan, the ninth of June, 1666, Louis-Armand, whose book of adventurous travel in the heart of North America we are here reprinting. The infant was presented at the baptismal font by no less personages than the Comte de Guiche, then governor of Béarn, and his sister, the Marquise de Lons,—a distinguished welcome to the stage of life, in strong contrast to the experiences incident to his departure.

When young Louis was but eight years old, his father died at the age of eighty. Honors and wealth had accompanied Baron Isaac until about the time of his son's birth; there-A shattered after, he became involved in the toils of obligations estate. incurred by his great engineering operations, and of the lawsuits incidental thereto. The son inherited the title of Le Baron de Lahontan et Heslèche (to-day, d'Esleich), and a shattered estate which went from bad to worse. It is small wonder that one of the characteristic features of his Voyages is an unquenchable bitterness against lawyers and legal processes.

After the fashion of the times, the third baron had from his cradle been destined for the army; and while still a child, family influence secured for him a cadetship in the famous Bourbon regiment. Later, in the effort to secure for the Dedicated to young nobleman a more rapid advancement, he the army. was entered as a "garde" in the marine corps—the Department of the Marine being then entrusted with the

care of colonies. From earliest boyhood, Louis had heard much of Canada. From a neighboring seignory had gone forth the Baron de St. Castin, famous in the annals of Maine; the land of the Basques, on both the Spanish and the French slopes of the Pyrenées, had for nearly two centuries been a recruiting ground for adventurers to the New World; and Louis's relative, Claude Bragelonne, a high official in the French army, had been one of the Company of the Hundred Associates, whose monopoly long exploited the commerce of the king's ambitious colony over seas. Lefebvre de la Barre had but just succeeded Count Frontenac as governor of New France. His petition to the court for eight hundred regular troops to be used in proposed chastisements of the deathdealing Iroquois, had been in part met by sending to his assistance three companies of French marines in the autumn of 1683. Enrolled among the members of this detachment exactly in what official capacity, we do not know - was Louis-Armand de Lom d'Arce, the youthful Baron de Lahontan, then seventeen years of age.

Lahontan's outlook on a life of reverses had thus early made of him a cynic. The first Letter in his Voyages, describing the trip to America, contains premonitory symptoms of that caustic humor which was soon to be characteristic of his pen; here, as later, description is freely mingled with scoffing, and information with persiflage. The season was Arrival in late when the frigate left Rochelle; it was already November, with drift ice in the St. Lawrence and its rugged shores white with snow, when Quebec was reached after a

tempestuous voyage. "I cannot," Lahontan tells his anonymous correspondent, "as yet give you any account of the Country, excepting that 'tis mortally cold." The day following the arrival of the troops, the great La Salle left the little wilderness capital on his voyage to France, whence he was to embark for the Gulf of Mexico upon his final, fateful

enterprise.

The marines at once went into winter quarters "in some Villages or Cantons adjacent." It fell to Lahontan's share to be billeted among the habitants of Beaupré, some seventeen miles down the river from Quebec. There, he declares, "the boors of those Manors live with more ease and at Beaupré. conveniency than an infinity of the Gentlemen in France;" and he has many pleasant words for this "free fort of People," every one of whom "lives in a good and a well furnish'd House." He remarks the vast fire-places, and the enormous quantities of wood consumed, "by reason of the prodigious Fires they make to guard themselves from the Cold, which is there beyond all measure, from the month of December, to that of April." Despite the nipping and protracted frost, the lad appears to have been contented with his lot. Hunting in company with the Indians, acquiring the dialects of the tribesmen, and visiting their villages in sledges and upon snow-shoes, with a few official duties intermingled, and now and then a gay assembly at the little colonial court on the hill-top in neighboring Quebec, furnished agreeable diversity of occupation. His letters give us a pleasing picture of life among the easy-going habitants in the suburbs; and from them we also obtain a vivid notion of the aspect of the little frontier capital, in this hey-day of New France.

In the spring (1684), Lahontan proceeded under orders to Montreal. Along the way, during a leisurely progress, he picked up odds and ends of information, and in brief phrase cleverly described what he saw. Late in June, he An Iroquois accompanied an expedition which Governor La Barre undertook against the recalcitrant Iroquois, and on the eleventh of the following month arrived with the advance party at Fort Frontenac, where they awaited the main body of the army; but owing to the delays incident to such enterprises under primitive conditions, it was some five weeks later before a start could be made. Crossing Lake Ontario the little column took up a position near Famine River, being there so wasted by malarial fever that La Barre was forced to an ignominious peace, which soon led to his recall from the colony. The story of this unfortunate expedition is skilfully told by Lahontan, who gives the speeches of the governor and of the Iroquois envoys in phrases which have become classic examples of Indian oratory and diplomacy.

The following winter, the young baron passed in garrison at Montreal. With the opening of spring (1685) he was sent with a detachment to the frontier fort of Chambly, where the summer was spent in the congenial occupation of accompanying the neighboring habitants and tribesmen upon their hunting and fishing parties, which he defishing expeditions. Scribes with the gusto of a true sportsman and a close observer of nature. In September he was ordered to

Boucherville, to be quartered on the habitants for the space of a year and a half—a protracted sojourn, but without ennui, for he was given his fill of sport, especially of elk hunting, at one time being absent upon such an excursion for three months in mid-winter. On another occasion, he spent an autumn month "in a Canow upon feveral Rivers, Marshes, and Pools, that disembogue in the Champlain Lake, being accompany'd with thirty or forty of the Savages that are very expert in Shooting and Hunting, and perfectly well acquainted with the proper places for finding Water-foul, Deer, and other fallow Beasts." He gives us careful reports not only of the methods of the chase, but of the habits of the birds and animals, spiced with much humor and keen comment on men and things.

Dearly as the baron loved sport, he appears to have devoted much of his spare time, even when in forest camps amid rude wood-rangers and savages, to study and to mental growth. "Besides the pleasure of so many different A student forts of Diversion," he writes, "I was likewise enterclassics. tain'd in the Woods with the company of the honest old Gentlemen that liv'd in former Ages. Honest Homer, the amiable Anacreon, and my dear Lucian, were my inseperable Companions. Aristotle too defir'd passionately to go along with us, but my Canow was too little to hold his bulky Equipage of Peripatetick Silogisms: So that he was e'en fain to trudge back to the Jesuits, who vouchsaf'd him a very honourable Reception." We doubtless obtain here a glimpse of the source of the Dialogues with Adario, which occupy so

large a share of the second volume; Lucian apparently furnished the model for those caustic satires on the Christianity and civilization of the seventeenth century.

The studies and pleasures of this interesting young manat-arms were occasionally interfered with by the austerities of the priests about him. He indignantly relates that when stationed in Montreal he was "inrag'd at the impertinent Zeal of the Curate of this City." Seeking his room in his absence, this over-zealous ecclesiastic "finding the Romance of the Adventures of Petronius upon my Table, he fell upon it with an unimaginable fury, and tore out almost all the Leaves. This Book I valued more than my Life, because 'twas not castrated; and indeed I was so provok'd when I saw it all in wrack, that if my Landlord had not held me, I had gone immediately to that turbulent Pastor's House, and would have pluck'd out the Hairs of his Beard with as little mercy as he did the Leaves of my Book."

In the spring of 1687 all was bustling confusion in the settlements on the St. Lawrence. Denonville, the new governor, was about to try his hand at subduing the irrepressible Iroquois, whom Champlain had unwittingly converted into sworn enemies of the French. The largest second Iroquois expedition yet projected was fitted out by the soldier-governor, and rendezvoused at the island of St. Helen, opposite Montreal. Eight hundred regulars had been sent over from France, doubling the number already in the colony. With the new troops came an order from the ministry to allow the return of young Lahontan, whose tangled affairs

were sadly in need of his presence in Paris; his relatives had secured his furlough by the exercise of much personal influence. But the governor, needing all his useful men, deferred compliance, promising it for the close of the campaign, and Lahontan had no alternative but to advance a second time into the country of the Iroquois.

This campaign, while more fruitful than the preceding, effected nothing further than an invasion of the land of the Seneca, the laying waste of their villages and harvests, and the construction at Niagara of a fort designed to check their aggressions. It was upon this expedition that the few friendly Iroquois, who had, under missionary tutelage, settled around Fort Frontenac, were captured by the French and sent prisoners to France to serve in the royal galleys-a piece of arrant treachery, which the wretched and misguided colony was to expiate two years later in the fire and blood of the massacre at Lachine. Lahontan's sympathies were so keenly aroused by the unmerited sufferings of these innocent prisoners at Fort Frontenac, that he stood in close danger of falling a victim to the wrath of the Algonkin allies, who, in their savage fashion, delighted in maltreating the ill-fated Iroquois, whom the missionaries had segregated from the care of their own people. The baron had soundly thrashed some of the young tormentors, but was immediately set upon by the infuriated band, who "flew to their Fusees, in order to kill me." He was saved only by the interposition of the Canadians, who "affur'd 'em I was drunk (Among the Savages, drunken Persons are always excus'd: for, the Bottle attones

for all Crimes), that all the French were prohibited to give me either Wine or Brandy, and that I should certainly be imprison'd as soon as the Campaign were over."

The campaign finished, Lahontan hoped to be allowed to return to France, but before having an opportunity of reminding Denonville of his promise of a furlough, the luckless officer was summoned to the great man's presence and informed that because of his knowledge the Upper of native languages and his skill in forest diplomacy, he was detailed forthwith to the command of a detachment destined to the upper lakes, in response to the request of the wily Huron and Ottawa of Lake Huron, who wished to "fee a Fort so conveniently plac'd, which might favour their retreat upon any Expedition against the Iroquese . . . At the fame time he affur'd me, he would inform the Court of the Reasons that mov'd him to detain me in Canada, notwithstanding that he had orders to give me leave to go home. You may eafily guess, Sir, that I was thunderstruck with these News, when I had fed myfelf all along with the hopes of returning to France, and promoting my Interest, which is now fo much thwarted."

The commands of the governor were not to be questioned by a subordinate, so the disappointed Lahontan, smothering his grief with reflections upon his professional advancement, once more turned his back on home, and hastily made preparations for his journey into the vast and almost unknown region of the Northwest. "The Men of my Detachment," he writes, "are brisk proper fellows, and my Canows are both

new and large. I am to go along with Mr. Dulhut, a Lions Gentleman, who is a Person of great Merit, and has done his king and his Country very considerable Services. M. de Tonti makes another of our Company; and a Company of Savages is to follow us."

Among the motley war-party which Denonville had led to his assault on the insolent Iroquois, was a band of the "far Indians" brought by their commandant, La Durantaye, from the distant post of Mackinac. Sweeping down in a flotilla of birch-bark canoes, La Durantaye had halted Joseph. his savage forces at the head of the strait leading from Lake Huron to Lake St. Clair; and there, on "the seventh of June, 1687, in the presence of the reverend Father Angeleran, superior of the mission of the Outaouas at Michilimachinac, of Ste. Marie du Sault, of the Miamis, of the Illinois, of the Baie des Puans and of the Sioux, of M. de la Forest, late commandant of the fort at St. Louis at the Illinois, and of M. de Beauvais, our lieutenant of the fort of St. Joseph at the strait of Lakes Huron and Erie," had erected the arms of France and taken formal possession of this vast region in the name of the king.1

The little fort of St. Joseph was a bastioned block-house of logs, built the previous year by Duluth upon the orders of the governor—one of the long chain of French posts designed to keep English negotiants from the fur country,

¹ Prise de possession (vol. x, fol. 206, Archives du Canada, at Paris), quoted in Roy's excellent paper on "Le Baron de Lahontan," in Can. Roy. Soc. Proceedings, 1894, sec. i, p. 79, note.

and to control the vagrant coureurs des bois. This important vantage point, refounded (1701) some miles below by La Mothe de la Cadillac, was the place to which the young Gascon was designated, and for whose command he was required to abandon the gayeties of Paris, and the more important business regarding his estates. Setting forth from Fort Niagara on the third of August, Lahontan and his companions proceeded westward as fast as the crude transportation facilities of their day would permit. The first stage was the long Niagara portage, "being oblig'd to transport our Canows from a League and a half below the great Fall of Niagara, to half a League above it. Before we got at any beaten or level Path, we were forc'd to climb up three Mountains, upon which an hundred Iroquese might have knock'd us all on the head with Stones." Frequently attacked by these "cruel Fellows," Lahontan was naturally much alarmed at the danger of falling into the hands of such expert torturers, declaring that "To die is nothing but to live in the midst of Fire is too much." This constant fear apparently paralyzed our author's usual powers of description, for he dismisses with a scant paragraph the "fearful Cataract," which nine years before the garrulous Friar Hennepin had so carefully pictured with both pen and pencil.

The little company of whites and savages "coasted along the North-Coast of the Lake of Erie," feasting abundantly on fish and wild turkeys, and arrived at the mouth of Lake Huron on the fourteenth of September. "You cannot imagine," he assures his correspondent, "the pleasant prospect of this Streight, and of the little Lake [of St. Clair]; for their banks are cover'd with all forts of wild Fruit-Trees." The garrison of the little log fortress "surrendered their Post very chearfully" to the newcomers and, being now relieved from duty, in the way of their kind at once turned fur-traders, and quickly scattered throughout the distant camps of the savages.

Duluth and Tonty tarried for a few days, the former having left some supplies at this station and being interested in a crop of Indian corn which he had sown the previous Life at Fort spring. Charmed with the beauty and free life of St. Joseph. the country, the youthful commandant passed the autumn agreeably enough, occupied with the chase, to which he had become passionately devoted, and dallying with parties of tribesmen that passed up and down bent on war, plunder, or hunting. But the ensuing winter was rigorous to a degree that restricted hunting, and the consequent short commons is suggested by Lahontan's sly remark that the Jesuit Father Claude Aveneau, who arrived towards the end of November to serve as chaplain, "found no occasion to trouble himself with preaching Abstinance from Meat in the time of Lent."

By the first of April (1688), the restless commander, no doubt intensely wearied by the long and inactive winter, sought excuse in his lack of provisions to set out with the majority of Departure his force—a small garrison being left at the fort for Mackinac.—for the little French military and trading station then on the north shore of the strait of Mackinac, to "buy up Corn from the Hurons and Outaouans." Soon after his

arrival at that distant outpost, there appeared there Abbé Cavelier, La Salle's austere brother, and the other survivors of the lost Texan colony of that ill-fated explorer.

At Mackinac Lahontan learned also that his own affairs in France were in desperate straits. From the "fagg end of the World" he thereupon addressed a letter to the Marquis de Seignelay, then powerful at court, craving his pro- An appeal tection for the "Son of a Gentleman that spent for protection. three hundred Crowns in deepening the Water of the two Gaves of Bearn . . . rendering the Bar of Bayonne paffable by a fifty Gun Ship, whereas in former times a Frigot of ten Guns durst not venture over it . . . and the bringing down of Masts and Yards from the Pyrenean Mountains, which could never have been effected, if he had not by his Care, and by the disburfing of immense Sums, enlarged the quantity of Water in the Gave of Oleron to a double proportion." Not only, pleads our petitioner, had the entailed privileges and fees been cut off at his father's death, but the son had been denied several high political positions, "all which were mine by Inheritance"; and now there followed "an unjust Seizure that some pretended Creditors have made of the Barony of la Hontan, of a piece of Ground that lies contiguous to it, and of a hundred thousand Livres that lay in the hands of the Chamber of Bayonne." He is confident that his absence in the American wilds is the sole justification of his creditors, and asks for "Leave to come home the next Year," that he may confront and rout them.

The wander lust strong within his veins, the adventurous

lieutenant roved as far afield as Sault Ste. Marie and the neighboring regions, and in July joined a party of Chippewa Rovings in on an inglorious raid into the Iroquois country, the Northwest. east of Lake Huron, stopping at his fort only to land a few sacks of corn. It was upon this excursion, far removed from his field of duty, that Lahontan was accompanied by the Huron chief, The Rat, whom he has idealized and immortalized in his Voyages, under the title "Adario."

Late in the summer he returned to Fort St. Joseph, but found the situation now untenable. Parties of Indians who had stopped at the post for the usual parleying and presentbegging, brought news of the reduction of the gar-Fort St. rison at Niagara by disease and destitution, of its Joseph abandoned. probable abandonment, also of the peace which Denonville was "clapping up" with their common foe, the Iroquois. Lahontan reasoned that all this rendered his fort of no value, that he had an accumulation of scarce two months' provisions, and having received neither orders nor supplies from the governor, was thus thrown upon his own discretion. He therefore abandoned his command, burned the blockhouse and its stockade, and on the twenty-seventh of August embarked with all his men for Mackinac, where he arrived on the tenth of the following month. In the French edition of his work, the commandant elaborately argues that while the abandonment of his post would be a misdemeanor in an officer in Europe, it was in the far interior of America an example of military sagacity. Whatever may be one's judgment on this question, there is no evidence that Lahontan because of this action was either reprimanded or degraded in rank. Doubless Fort St. Joseph was valueless at this juncture of affairs, and its destruction certainly resulted in no disadvantage to New France.

Upon reaching Mackinac with his detachment, the baron found advices to the effect that he had been relieved, and ordered to return with his men to Quebec, provided "the Season and other Circumstances permit; or to tarry Ordered to here till the Spring if I foresee unsurmountable Difficulties in the Passage." But the convoys for that year had returned to the lower country, and the commandant at Mackinac and the savages united in representing to him the difficulties of the journey, the rapids to be run, the hazardous portages to be made. With comparatively inexperienced soldiers this was all but impossible, and they must perforce content themselves in the upper country until the arrival of spring.

Thus far Lahontan himself has been our guide; his accounts of his own adventures and shortcomings have been recorded in the letters with a naïveté and a wealth of detail that bear the stamp of verity. But we now come to that apochryphal relation in the Voyages, which for to the many years has caused the entire work to be rejected by historians as fiction—the alleged journey to the River Long. Writing to his friend under date of September 18, he announces his intention "to travel through the Southern Countries that I have so often heard of," for "I cannot mew my self up here all this Winter." The following May he gives

to his correspondent a particularized and highly readable account of the tour which he pretends to have made, accompanied by "my own Detachment and five good Huntsmen of the Outaouas," later supplemented by Fox (Outagami) guides.

Leaving Mackinac on the twenty-fourth of September, the story goes, the explorers coasted along the northwest shore of Lake Michigan, visited the Sauk, Potawatomi, and Menominee villages on Green Bay, ascended Fox River, made the mile-and-a-half swampy portage to the Wisconsin (October 16-19), and arrived at the Mississippi four days later. Working their way up that river, the party reached the mouth of the River Long on the second of November. This the baron claims to have ascended for many leagues, visiting upon its banks the wonderful nations of the Eokoros, Esanapes, and Gnacsitares, from whom he gathered information concerning the Mozeemlek and Tahuglauk beyond; also of a river in the far West that emptied itself into a salt lake of three hundred leagues in circumference. At the western limit of this voyage, Lahontan, as was the custom of French explorers in that day, set up a long pole, bearing the "Arms of France done upon a Plate of Lead."

Upon the twenty-sixth of January (1689), the adventurers set out upon the return, reaching the Mississippi on the second of March. Continuing their trip as far down stream as the mouth of the Ohio, they returned to Illinois River, by means of which and the Chicago portage they entered Lake Michigan, finally arriving at Mackinac the twenty-second of May. Two weeks later, in the company of twelve Ottawa

Indians, in two canoes, our author set out for Montreal by the Ottawa River route, after an absence of two years in the wilderness and among the savages of the Northwest.

"July the 9th I arriv'd at Montreal, after venturing down feveral fearful Cataracts in the River of the Outaouas, and enduring the hardships of fifteen or twenty Land-carriages, some of which are above a League in length." Near-The return ing Montreal, his canoe overturned in the Sault St. to Quebec. Louis, but he was saved by the adroitness of the Chevalier de Vaudreuil—"The only time I was in danger," he exclaims, "through the whole course of my Voyages." He found the colony calmly watching the departure of the unpopular Governor Denonville, but eagerly awaiting the return of the Count de Frontenac, "for that Governour drew Esteem and Veneration, not only from the French, but from all the Nations of this vast Continent, who look'd upon him as their Guardian Angel."

But when the new governor came on the fitteenth of October, he "countermanded the leave I had to go for France, and has offer'd me a free access to his Pocket and his Table . . . and so I am bound to obey." Frontenac made The friend of of the penniless and now disconsolate baron a companion on his journeyings, and, because of his wide experience at the farthest outposts, and his close studies of the aborigines, took counsel of him in regard to remedies for the desperate condition of New France. In the spring (1690), the governor offered to send his protegé on an embassy to the Iroquois; but having no wish again to place his head within

the lion's jaws, Lahontan skilfully obtained an excuse from the mission. He records with self-gratulation that the Chevalier d'Aux, going in his stead, was seized, bound, and sent to a long imprisonment at Boston.

Lahontan, meanwhile following the governor's train, was at Montreal when news came of the English invasion under Phips. Hurrying to the capital with his chief, he was in time to witness the withdrawal of the discomfited English admiral (October), and to be chosen by Frontenac to carry the glad tidings to the king and court. Thus, after seven years of life upon the frontiers of civilization, the bronzed young officer reappeared at the social capital of the world, a solicitor of favors at the court of the great Louis. Unfortunately his protector Seignelay was now dead, and the new ministers, the Messrs. Pontchartrain, looked with slight favor upon the nonchalant adventurer from America. They coldly made answer to his petitions for redress, that he could have but the summer to regulate his affairs, for in the autumn he must embark once more for Quebec. However, by way of reward for the welcome news he had brought, Lahontan was promoted to a captaincy in his corps, and created a chevalier of the order of Notre Dame of Mont-Carmel and of St. Lazarre. With his customary cynicism the recipient, who had paid roundly in fees for this last empty title, declares that "The Ceremony of that Instalment was perform'd in Mr. de Louvois his Chamber, and did not last so long as the telling of the Money." The new chevalier had entertained hopes that his uncle, the generous Abbé des Couttes, might bestow upon him some simple benefice; but a scruple of conscience stood in the way of granting church money to one who, like Lahontan, scoffed at religion and its priests, and the infidel applicant was sent away empty-handed. With parting jibes at the venality and favoritism prevalent at the court, the young captain left Versailles, and, with no apparent reluctance, for his estate was now beyond resuscitation, started for La Rochelle, where he again embarked for Canada.

The eighteenth of September, 1691, found captain the Baron de Lahontan, now in his twenty-fifth year, once more climbing the steep and winding roadway which ascends the cliff of Quebec, and meeting at the chateau of his Again in friend Frontenac the same generous hospitality which Canada. had previously been his, and that of many another luckless gentleman of that day. The winter was exceptionally gay at the governor's little court. Balls and theatricals were much in vogue among the official class and the fur-trade and rustic aristocracy; but the Jesuits vigorously condemned these practices, and declaimed publicly against the satellites who hung about the head of the colony. The anti-clerical Lahontan was no doubt spurred thereby into a still more active participation in the sports and vices of the capital.

To this period probably belongs his experience with Mlle. Geneviève d'Amours, a romance which he relates under an easily-penetrated disguise. No doubt the young people met freely during the winter's amusements, since the Lahontan's lady was a god-daughter of the governor, and be-romance. longed to the family of one of the royal councillors. Her

brothers were, as well, prominent young Canadians, whose attachment for the life of the woods, common to the young gentlemen of New France, had tempted them to the wilderness of Pentagoët and the picturesque River St. John, where among the Abenaki savages they had encountered a pleasant English gentleman from Boston, who traded thither. The fortunes of war had brought this trader a prisoner to Quebec, where the genial Frontenac treated him with marked courtesy, and releasing him on parole made him a participant in the pleasures of the court. All of these friends conspired in making a match between our baron and the brilliant young beauty. On his part, the governor promised licenses to the sum of seven to eight thousand livres; the English guest requested leave to add a thousand more—this, with the dowry of a thousand already possessed by the lady, would have recuperated the ruined baron's fortunes; and, basking as they did in the governor's favor, might have started the couple on the high road to prosperity. But suddenly the negotiations came to a standstill; the young cynic proved stubborn, and would not sign the contract. He requested two months in which to consider, then two months more which causes one to wonder at the young woman's patience; but no doubt Lahontan was a handsome fellow, with many social graces, and considered a most eligible parti. At last he found his liberty more precious than an establishment in life, and repented of having desired to make her as unhappy as himself. "They were far from expecting any fuch retractation; fo the poor reform'd Captain suffer'd for it, for some

time after Mr. de Frontenac did him a piece of Injustice, in bestowing a vacant Company over his Head, upon Madame de Pontchartrain's Nephew, notwithstanding that the Court had sent orders on his behalf."

Our author's nonchalance, however, did not forsake him; it was not long before he presented a memorial concerning the defences of the upper country against the ravaging Iroquois, in which plan the forgiving Frontenac discovered so again desmuch merit that it pleased him to order Lahontan to patched to France.

In the summer of 1692, therefore, the captain once more started for the Old World, again bearing the governor's despatches to the court at Versailles.

Putting in at Plaisance (the Placentia of our day), a new French post upon the southeastern peninsula of Newfoundland, the frigate which bore him awaited the fishing fleet which it was, according to custom, to convoy to The defense France. Just as they were about weighing anchor, of Plaisance. in the third week of September, a fisherman arrived at the fort with the startling news that five English frigates were bearing up the bay. Governor de Brouillon, despite his deficient fortifications and scarcity of ammunition, made immediate arrangements for a vigorous defense. Lahontan was sent with sixty habitants to repulse the landing of the English marines. This being skilfully achieved, the English offered to parley, whereupon Lahontan and a companion were chosen to go aboard the admiral's ship, where they were received with much courtesy. Negotiations failing, the governor

pushed the defenses with such vigor that the English were obliged to withdraw, after firing two thousand cannon shots at the fort and burning some neighboring fishing villages and their drying scaffolds.

A second time the fortune befell Lahontan to be the bearer of good tidings to the royal ear, again to tell of the repulse of a powerful English fleet by a handful of defenders better equipped with courage and energy than with assistance and powder. Armed with this pleasing message, the At Versailles. captain arrived in France after a comparatively brief voyage of seventeen days, and shortly after presented himself at Versailles. The court, however, was more ready to receive agreeable news than to furnish the sinews of war for the far-away colony. Lahontan's ingenious project for the defense of the upper lake region smacked of large expenditures, hence was dismissed with scant ceremony; but he himself was rewarded with the command of an independent company of a hundred men, and the highly honorable position of lieutenant of the king for Newfoundland and Acadia. Our author correctly ascribes his good fortune to no other patron than good chance, remarking at the same time: "I should have been better pleas'd if I could have put the abovemention'd Project in execution, for a folitary Life is most grateful to me, and the manners of the Savages are perfectly agreeable to my Palate." The free, roving life of the Great West of his day was vastly superior, in the opinion of this man of spirit, to immolation upon the storm-swept fjords of gloomy Newfoundland, second in command to a governor of suspicious habits and capricious temper.

His new honors proved the undoing of our unfortunate adventurer. The coming upon the scene of a royal lieutenant sadly disarranged De Brouillon's plans for his own emolument and the advancement of his family. Lahontan was Royal lieutenreceived at Plaisance with grudging welcome, and ant in Newfoundland. Soon an open feud broke out between the new official and his chief. It was not soothing to the irascible governor's spirits, that the inhabitants took the part of the subordinate who would not become his puppet; that the ready pen and caustic wit of the latter made lampoons concerning his superior, which were sung publicly in the taverns of Plaisance; and that even the Recollect friars protected the young gallant in his escapades, and spoke in his behalf.

After the autumnal departure of the ships for France, carrying to the court De Brouillon's accusations against his lieutenant, the former began more freely to show his temper. One evening Lahontan was entertaining some of the residents, when his door was suddenly burst open, persecution of the governor and his train of serving men entered masked, and began to break the glass and windows, handle the furniture roughly, and destroy all else that came beneath their hands. By the time the baron could load his pistols, the intruders were gone; but only to fall upon his servants the

The lieutenant, alleging fear for his own life, determined

next morning, and give them an unmerciful drubbing.

to escape. The skipper of a small fishing boat that lay in the harbor accepted the offer of a thousand livres to carry the An unwise fugitive to Europe; and thus, a second time desertescape. ing his post of duty, he fled from the hateful situation—an unwise step, which brought a sweet revenge for De Brouillon, for it wrought the gallant young officer's downfall. It was the fourteenth of December, nearly always a boisterous month off the dread coast of wreck-strewn Newfoundland; but the risk was taken, several "terrible Storms" were encountered, and once they were shot at by a French privateer—at last, however, the little vessel landed her passenger safely in a harbor of Portugal, for he dared not attempt to seek shelter in France, where the only welcome he might expect was disgrace and the Bastille.

By slow stages the unfortunate runaway now journeyed into Holland, the home of refugees who were "awaiting patiently till it pleases God that M. de Pontchartrain should either remove to Paradise or do Justice" to the wronged. Wanderings of From Holland he visited Hamburg, whence the refugee. (June 19, 1694), he sent a letter which was intended to fall under the notice of the French court, containing an account of the survivors of La Salle's last expedition, whom he claimed to have met in that city. The ministry at once authorized investigation, only to find that Lahontan had invented the tale out of whole cloth. in the vain hope of winning favor at court.¹

¹ Margry, Découvertes et établissements des Français (Paris, 1876-85), iv, pp. 6-8.

Meanwhile, our author had proceeded to Copenhagen, where he ingratiated himself with the French ambassador, De Bonrépaux, who sent him to Versailles with favorable letters designed to secure his pardon and re-instatement in the king's favor; but his majesty, ever a severe disciplinarian, declined to receive the justification of an officer who had transgressed against his superior, and Lahontan had no recourse but to betake himself in disgrace to his native province, where, his barony having long since been confiscated, he found himself an unwelcome guest. An order having gone forth for his arrest, he avoided it in the nick of time by escaping across the border into Spain, whence emanated the last of his Letters, dated at Saragossa, October 8, 1695.

Thence, until the initial publication of his book in Holland (1703), we have no details concerning the whereabouts of the poor fugitive. In the prefaces of the various editions, one may trace his wanderings from the Low Countries

to Denmark, thence to Hanover, whence he visited England, until the year 1710 finds him at the court

Last days at the court of Hanover.

of the Elector of Hanover, recognized as an accomplished man beset by ill fortune, and maintained as the friend and companion of the philosopher Leibnitz. The unfortunate officer had then, according to the latter, a number of works prepared which he would give to the press, if his now impaired health should improve. He appears to have died soon after this, apparently in 1715, but the actual date of his decease is not known. A year or so later, Leibnitz published a

¹ Leibnitz, Epistol. ad diversos (Berlin, 1710), iv, p. 22.

posthumous essay by Lahontan, under the title, Réponse à la lettre d'un particulier opposée au manifeste de S. M. le roi de la Grande-Bretagne contre la Suède, proving that he followed the increasing fortunes of his protector, the Elector of Hanover, and was ready to aid that ruler's cause with his pamphleteering pen. Parkman also cites a Memoir on the Furtrade of Canada, written in the English interest, which was once in the library of the poet Southey.

Lahontan's Voyages to North America was avowedly printed as a last resource on the part of the bankrupt fugitive. We have seen that every vestige of hope regarding the resuscitation of his estate had vanished, and all appeals to Voyages the court for reinstatement had proved futile; in this published in revenge. crisis, the Letters, which in the event of his monarch's favor might have been consigned to the flames, were brought forth from their obscurity and given to the world - his distress thus proving our gain. While these now classic epistles were printing in Holland, Lahontan passed over to England, where he secured the patronage of the powerful Duke of Devonshire, and put out an English translation of his work, which in some respects is preferable to the original French.

The vogue of the baron's book was immediate and wide-spread, and must have soon replenished his slender purse. In simple sentences, easily read and comprehended by the masses, Their Lahontan recounted not only his own adventures popularity. and the important events that occurred beneath his eyes in the much-talked-of region of New France, but

¹ La Salle and the Discovery of the Great West (Boston, 1879), p. 169.

drew a picture of the simple delights of life in the wilderness, more graphic than had yet been presented to the European world. His idyllic account of manners and customs among the savages who dwelt in the heart of the American forest, or whose rude huts of bark or skin or matted reeds nestled by the banks of its far-reaching waterways, was a picture which fascinated the "average reader" in that romantic age, eager to learn of new lands and strange peoples. In the pages of Lahontan the child of nature was depicted as a creature of rare beauty of form, a rational being thinking deep thoughts on great subjects, but freed from the trammels and frets of civilization, bound by none of its restrictions, obedient only to the will and caprice of his own nature. In this American Arcady were no courts, laws, police, ministers of state, or other hampering paraphernalia of government; each man was a law unto himself, and did what seemed good in his own eyes. Here were no monks and priests, with their strictures and asceticisms, but a natural, sweetly-reasonable religion. Here no vulgar love of money pursued the peaceful native in his leafy home; without distinction of property, the rich man was he who might give most generously. Aboriginal marriage was no fettering life-covenant, but an arrangement pleasing the convenience of the contracting parties. Man, innocent and unadorned, passed his life in the pleasures of the chase, warring only in the cause of the nation, scorning the supposititious benefits of civilization, and free from its diseases, misery, sycophancy, and oppression.

In short, the American wilderness was the seat of serenity and noble philosophy.

Europeans weary of courts and their futile ambitions, found in all this a delightful representation. Moreover, the keenest curiosity had been aroused among them regarding the

New World — a land so enormous that its breadth European curihad as yet been scarcely half-spanned by the most osity regarding the New World. adventurous of the roving coureurs de bois; a region of great rivers and amazing cataracts, of lakes like inland oceans, and vast unknown stretches wherein roamed mysterious beasts of prey, and animals clad in furs which might be envied by a monarch. All statements from such a realm were to be accepted as a matter of course. The Relations of the Jesuits had been read with absorbing interest by people with a turn for piety. Those more liberal in their thinking turned with amused tolerance to the books of the garrulous and worldly Recollect, Friar Hennepin, or found keen but perhaps not too open enjoyment in the neatlyprinted volumes of the audacious and cynical Baron de Lahontan, with their numerous flings at the polity and teachings of the Canadian Jesuits, and many a well-considered thrust at king and ministry also. A glance at Mr. Paltsits's Bibliography is sufficient to prove the demand for Lahontan's Voyages—a taste lasting well into the middle of the eighteenth century.

In estimating the historical value of this work, it is well to bear in mind what we believe to be its double purpose—that of a satire upon European life and civilization, and a narration of the author's adventures in new and unknown realms. The first understood and allowed for, the book becomes of great utility to the student of life and conditions utility to the scholar. in the forests and hamlets of New France. Here is no rambling journal-writer, like Father Hennepin, puffed up by inordinate vanity. Lahontan relates in a clear, straightforward manner all that came before his eyes. With vivid strokes, he pictures the thinly diffused colony of New France -fishing hamlets fringing the fog-drenched fjords of sprucemantled Newfoundland; the fur-trade rendezvous at gloomy Tadoussac; habitants nestled upon the billowy shores of the St. Lawrence, or on waving meadows at the mouths of its tributaries, which come swiftly coursing from out the dark forests hanging on its rugged rim; the capital, perched defiantly on the steep cliff of Quebec, overlooking hillsides and rolling plains, in his day becoming well-dotted with the whitewashed stone cabins of a thrifty peasantry; Three Rivers, the centre of a widespread commerce; ecclesiastical Montreal, shadowed by its mountain, and ever alert against the crouching Iroquois; and beyond that - up the stately Ottawa or along the far-reaching waters of the upper lakes, and still farther beyond upon the interlocking drainage systems of the continental interior - the isolated camps of coureurs de bois, and little log fortresses, like that of St. Joseph, seeking to hold the wilderness trade against all comers.

A participant in some of the most stirring campaigns in the brilliant epoch of Frontenac's government, Lahontan presents to us admirable reports of these events. We have also in his pages first-hand accounts of the political institutions of the colony—its officials, courts, and local government, combined with incisive characterizations of the respective governors, intendants, and official noblesse. The strutting functionary, the zealous Jesuit who balks at no hazard, the gay soldier, the hardy habitant, the roving coureur de bois, and the naked savage, all stand out in bold relief upon his pages. Even the birds and animals, the plants, and the minerals of this strange land do not escape our observer's eye. Thus not only in history, but in topography, geography, ethnology, and natural history, all of it the record of personal knowledge, Lahontan's work stands as one of the important sources for the intimate study of New France.

The frequent neglect of Lahontan by scientific and historical students, has not been justified by the lack of material in his pages. As already intimated, it is in large measure due to the spurious character of the alleged discovery Investigations of the River Long, described in the sixteenth River Long. Letter. Investigators have, from this one chapter, rejected all. The geographers of the time, eager for information regarding heretofore unknown regions in North America, were easily deceived by the circumstantial character of our author's fluent description, and especially by his map of the mythical waterway; and in consequence the river was incorporated in several maps published early in the eighteenth century, persisting even down to that of Vaugondy, corrected But doubts soon arose in the minds of some. Hennepin had omitted to mention such a stream, or the

peoples that Lahontan had placed upon its banks. The miner and trader Le Sueur, a colleague of Iberville, who ascended the Mississippi nearly to its source and passed two years (1700-02) upon its upper waters, reported neither the Long nor its tribes. Perrot and Duluth, eminent forest rangers of the period, knew no such river - but they were not authors; and it was probably not until Charlevoix visited the country (1721) and published his Journal bistorique, that the spurious nature of Lahontan's pretended discovery fully dawned upon the European world. In 1728 a French expedition built a fort upon Lake Pepin, in the upper Mississippi - one of the chain which was to further the discovery of a route to the Pacific. Its officers found the Issati of Hennepin and the Scioux of Le Sueur, but no traces of the Eokoros, Esanapes, Gnacsitares, and Mozeemleks of Lahontan. Scepticism now succeeded to faith in the author's verity, and neglect to the former vogue of his works.

Many hypotheses have been advanced, to account for Lahontan's wilful tale. The theory of interpolation, sometimes applied to Hennepin, has been suggested in this case; but the style of the baron's story of his far Western Hypotheses tour is quite in keeping with that of the entire work advanced.

— Letters and Dialogue carry, throughout, the evidence of coming from one and the same hand. Others have seen in the narrative of the journey only exaggeration of possible facts, and have sought to identify the fabulous waterway with the St. Peter's (present Minnesota), whose latitude somewhat

closely corresponds with Lahontan's River Long. The late

Elliot Coues followed the suggestion of the explorer Nicollet, that the St. Peter's, with its principal affluent the Cannon, may be of sufficient length to justify the baron's description; and that this southward tributary being the last to freeze, might account for the journey thither in the dead of winter. Still others have seen in the Moingona (present Des Moines) a river whose long, straight stretch from the West may be identical with Lahontan's famous stream. Those who have studied the subject more carefully - such as the baron's latest biographer, Edmond Roy - point out the impossibility of reconciling the pretended voyage with the rest of the author's descriptions. They note that upon leaving Mackinac for the West, the traveller, formerly giving precise and detailed information as to dates and routes, becomes indistinct. The daily occurrences and episodes of a journey, that give it an air of verisimilitude, are now forced and betray invention; the tribes encountered do not speak with the same certain ring as the Iroquois and Algonquian savages whom the author meets elsewhere in his travels, but have an air of posing, while their customs, manners, mode of government, and diplomacy is that of imaginary rather than of real beings; finally, by careful calculation and comparison there is not found available time for so extensive a voyage in birch-bark canoes.

In Roy's opinion, the impecunious fugitive, eager for quick returns, doubtless thought the unvarnished record of a simple officer now in disgrace, would attract few buyers for the volume; he must, in order to secure patronage and readers, pose as a discoverer, and imitate the achievements of

Marquette and La Salle. Possibly he may have entertained a distant hope of being again despatched to his beloved wilderness, on a mission of further exploration and discovery. In the interior of America he had spent many days with Perrot and Duluth, who knew the West as probably no other white men did. Out of their reports, the published accounts of Membré, La Salle, Marquette, and Hennepin, and chance information received from the Indians, he may have obtained the material for the tale of his marvellous journey, and imposed it upon the public for the sake of gain. That he was not incapable of such a feat, his letter on the survivors of La Salle's ill-fated colony, already cited, is sufficient proof.

There remains to be accounted for, his disposition of the time claimed to have been spent upon this voyage of discovery. We have seen that having abandoned Fort St. Joseph, he arrived at Mackinac in the second week of September, 1688. It is hardly probable that this uneasy spirit remained cooped up at that frontier post with his until his descent to the colony the following summer. With his habits of forest ranging, his fondness for the chase, his delight in savage comrades, it is not difficult to see how he might have spent the few months of this interval. What more probable than that he joined a band of Wisconsin tribesmen - probably Foxes (Outagami), from his choice of them as guides for his pretended expedition -A journey to returning from a trading venture at Mackinac, and Wisconsin suggested. after a winter in their villages and hunting camps

returned to the French outpost in time to descend with the

season's convoy to Montreal? This would readily explain his apparent familiarity with the northwest shores of Lake Michigan, with Green Bay, and the Fox River, and his subsequent vagueness in regard to the Wisconsin and the Mississippi.

Again, may not the entire account of the voyage to the River Long, and of the savage Arcady which he found established upon its banks, be deliberately part and parcel of his satire upon European customs and manners—a cynical rebuke to the credulity of the reading world, and a parody upon the avidity of the explorers of his day to find a route through the continent of America to the land of the great khan of Tartary? May one not see in this an anticipation of Swift, in his more famous Gulliver's Travels, and recognize in Lahontan's fantastic Eokoros, Esanapes, etc., the predecessors if not the prototypes of Liliputians and Brobdignagians?

It fell to the lot of this unfortunate man, possessed of keen powers of observation, a biting wit, a passion for justice, and an independence of mind and temper verging upon An unfortulicense, to see his patrimony stolen through the nate career. Chicanery of the law; to plead in vain for justice, at the doors of partial and corrupt ministers; to be bound to military service in the remote quarters of the world, and thus for years deprived of opportunity to meet the harpies who were sapping his inheritance; to suffer indignities at the hands of his superior, and injudiciously flying the scene to become the victim of still greater injustice; to be refused redress of every sort at the court of the most powerful mon-

arch of his time, and to be driven from one court to another an exile and fugitive, seeking patronage which was grudgingly granted. It is not surprising that even in his earlier years his wit turned caustic, his independence became caprice, his observation developed into satire, his reason became cynicism. Add to all this an inconstant habit of mind, easily overcome by ennui, and a tendency to seek diversion in fantastic amusements, in coarse and sensual pleasures, in familiar contact with social inferiors and with savages, and the secret of both Lahontan's success and failure is laid bare.

During his protracted sea-voyages, unending days in wilderness garrisons, and long months of campaigning in gloomy forests, Lahontan brooded upon the blemishes of civilization, contrasting it caustically with the simplicity of Brooding on barbarism, and erecting an ideal system of sav- the blemishes age perfection, which he used as a whip to lash the vices of his time. With the European passion for money, he compares the communal life of the North American aborigine who seeks to satisfy only his immediate needs, and shares his possessions with whoever needs them; over against the servile caste spirit of the courtier, he places the proud independence of each Indian warrior; with the rigid bonds of the married state, he contrasts the easy libertinism of the barbarian; with the elaborate ritual and dogmas of the Church, the primitive nature myths of the sons of the forest. Both the legal and medical professions stand for their share of sarcasm—the flaws in French jurisprudence are ruthlessly thrust forth to view, the ignorance and malpractice of European physicians denounced. The comforts and luxuries of civilization are ridiculed, while the hardships and paucity of wilderness life are minimized. In short, to quote the words of his marvellous Huronian, Adario, "The Great Spirit has vouchfaf'd us an honest Mould, while Wickedness nestles in yours; and that he sends you into our Country, in order to have an opportunity of Correcting your Faults, and following our Example."

Lahontan's scorn of civilization and exaltation of savagery, culminate in the famous Dialogue between him and Adario a bit of clever satire modelled on the Dialogues of The Dialogue with Adario. Lucian, whom we have seen was one of our author's favorite classics. With vision as keen as his Latin prototype, he scoffs at the hypocrisies, shams, corruptions, and other deformities of the world of the seventeenth century, in a manner as bold and with a wit as incisive as his fellow satirist of the second. Nor do the Voyages lack Lucian's obscenity and occasional indecency—indeed, this is of so gross a character that some critics have thought Lahontan, the gentleman, scholar, and officer, could hardly be guilty of it; deeming it not unlikely that these touches were either the additions of the English translator - the Dialogue is much more extended in the English than in other editions - or the emendations of a certain unfrocked and ribald French friar, Nicolas Gueudeville, also a refugee in Holland, and well known as a political and religious satirist, as well as a writer on geographical discoveries.1 Indeed, some authorities have credited to

¹Nicolas Gueudeville, the son of a Rouen physician, was born about 1650 or 1654

— authorities differ. Becoming a Benedictine friar, he finally abjured Catholicism,
which necessitated his fleeing at once and taking refuge in Holland, where about 1690

Gueudeville the entire book popularly attributed to Lahontan. We are not, however, inclined to this sweeping judgment, believing that the work bears throughout unmistakable evidence of Lahontan's hand—the philosophy of the satire frequently crops out through the most sober narrative, and the historical facts and ethnological information are clearly the product of a man of accurate observation thoroughly conversant with the facts. While it is of course quite possible that Gueudeville may have assisted in sharpening the weapon, we have no direct evidence of this fact; and there is no doubt that the Dialogue is quite in accord with the spirit of Lahontan, hence may properly be treated as substantially the latter's production.

Two suggestions made by our author deserve more than passing remark, as showing still further what manner of man he was, and how the colony of New France might have benefited from the adoption of his plans. The first concerns the project of garrisoning the upper lakes, in plans of order to prevent Iroquois incursions and British trading ventures. The astute Frontenac thought his young friend's plan of sufficient importance to send the author to

he married. His publications were numerous. For several years he edited at the Hague a journal of political satire, L'Esprit des cours de l'Europe, in which the French government was violently attacked. Suppressed on the instigation of that power, Gueudeville revived the sheet under a slight change of title, and it enjoyed a large circulation. In 1704 he republished Lahontan's Dialogue, at Amsterdam; in 1705, he issued at Leyden a five-volume encyclopædia of universal history; in Amsterdam, 1713-21, there appeared his seven-volume Atlas bistorique, in which figured Lahontan's River Long. His translations of Plautus, Erasmus, etc., were mediocre, showing a pen inferior to that of Lahontan, who had quite caught the classical style. Gueudeville appears to have died about 1721.

propose it at Versailles. Had it been carried out—the important portages guarded, and the trade concentrated in competent hands—it is fair to presume that the subsequent ruinous Fox wars in Wisconsin might have been averted, the integrity of New France preserved, and the English defied. La Mothe Cadillac, developing one portion of the plan, secured the upper country for New France for nearly sixty years.

Lahontan's other project was, to people the sparsely-settled colony with the Huguenot heretics, whose energy, industry, and steadfastness went to the building up of the rivals and enemies of France. The short-sighted Louis would have greatly strengthened his hold upon America, had his Protestant population, expelled from the mother land through the revocation of the edict of Nantes, been permitted to turn their steps toward Canada. Lahontan's vision was in this regard, however, in advance of his contemporaries.

There remains but to notice a few of the lesser points in which Lahontan shows his sagacity, foresight, and purely modern spirit. In an age of cruel punishments, he was Lahontan's humane beyond his time. He had no patience with qualities. the torture and cruelty of savage warfare, and its imitation by the half-barbarized frontiersmen of New France. The inquisition, as studied by him in Portugal, he denounced rather for its cruelties than its intolerance. He makes the savage Adario inveigh against taking testimony by means of the rack. In all this sensitiveness to physical suffering he

shows the fineness of his spirit, and the delicacy of his organization. Moreover, while railing at the prevalent beliefs of his time, he is not himself intolerant; he has erected no counter system of philosophy before which his contemporaries must bow; he sees good in various systems of religion, laws, and government, even while he satirizes their deformities and extravances.

In many ways Lahontan was a precursor of some of the great thinkers of the Revolutionary period in France. His was not the spirit of his own age - the devout worshiping of supreme power as vested in Louis XIV, and of supreme authority as resting in the church of Rome. By nature, Lahontan was an investigator and a critic. No institution, no custom, no mode of thought was by him accepted on faith or by tradition — each must run the gauntlet of his reasoning powers, and show its worth in the light of cold rationalism. His mind was passionately just; in the midst of his cynicism he is fair - even the Jesuits receive from him their meed of praise: he admits their chastity and good works, while despising what he deems their prudery and bigotry. Taking him as a whole, Lahontan was a generation in advance of his age. The Zeitgeist from the hills of the future descended upon him. In his hatred and scorn of the current ecclesiasticism and despotism, he anticipated Rousseau; his cynical criticism of existing institutions foreshadowed Voltaire: his exaltation of the virtues and blessings of the savage state, preluded the Encyclopedists. In the Discours sur l'Origine et les Fondements de l'Inégalité parmi

les ommes, Rousseau apparently borrows many ideas from Lahontan's Dialogue; Chateaubriand's gentle barbarian Atala is brother to the astute and charming Adario.

We have sought to reproduce the old text as closely as possible, with its typographic and orthographic peculiarities, our wish being to preserve the "atmosphere" of the original. It has, however, been found advisable here and Exact there to make a few minor mechanical changes; these consist almost wholly of palpable blemishes, the result of negligent proof-reading in the edition followed - such as turned letters, transposed letters, slipped letters, and misspacings. Such corrections have been made without specific mention; but in some instances the original errors have been retained, and in juxtaposition the correction given within brackets. Throughout, we indicate the pagination of the old edition which we are reprinting, by inclosing within brackets the number of each page at its beginning, e. g. [75]; in the one instance, in the second volume, where a page was, as the fruit of carelessness in make-up, misnumbered in the original, we have given the incorrect as well as the correct figure, thus: [276, i. e. 279].


In the preparation for the press of this reprint of the original London edition of 1703, the Editor has had throughout the valued coöperation of Louise Phelps Kellogg, Ph. D.,

Aid his editorial assistant on the staff of the Wisconsin acknowledged. Historical Society. He is also under especial obligations to Victor Hugo Paltsits, of the Lenox Branch

of the New York Public Library, whose careful and scientifically constructed Bibliography of Lahontan was prepared for the present publication. As in the case of Hennepin, a year ago, Mr. Paltsits has here given us the first accurate Bibliography of this difficult subject thus far issued.

R. G. T.

MADISON, WIS., October, 1904.



LAHONTAN BIBLIOGRAPHY

By VICTOR HUGO PALTSITS

THE path trodden by the bibliographer who undertakes a critical study of the various editions of the voyages of the Baron de Lahontan is beset with innumerable stumbling-blocks. Vagaries in the books themselves; imperfections of extant or available copies in libraries; and the fact that no complete series exists in the libraries of any single city—all these conditions he encounters in his investigations. He discovers also, by the most painstaking analysis, that others who have dealt with the subject have tabulated editions as extant which never existed; and that numerous errors have been perpetuated by the shirking of independent research.

The bibliography presented herewith has been made from the books themselves—generally by testing the collations by several copies. Only by this method has it been possible to present an almost definitive work. Yet, after all the care bestowed, it is not unlikely, on account of the difficulty of finding immaculate copies of certain editions, that some plates or maps are not here recorded. The books of Lahontan have not been collected with that avidity which we find elsewhere evident in this collecting age.

The present bibliography differs from all of its predecessors, in that it gives an analysis of each volume by its component parts, by its pagination, by its signatures, and by the location of its plates and maps. This is, to coin a new term, anatomical bibliography, and follows an idea which I have sought, in several similar monographic studies, to

introduce as a more scholarly method in American bibliography. Only by such means can the librarian, scholar, or collector ascertain whether his books are perfect, or wherein they lack completeness. The mere lumping of pagination or plates falls far short of usefulness; it is, indeed, a source of irritation and annoyance.

In Henry Harrisse's Notes sur la Nouvelle France (Paris, 1872), nos. 795-803, a brief summary of a few editions of Lahontan's work was given, devoid of collations or other bibliographical data. Joseph Sabin, in his Dictionary of Books relating to America, vol. x. (1878), pp. 27-32, gave the fullest record which was printed up to his time; but he read into his work non-extant editions, and distorted the facts. Justin Winsor presented "A bibliographical and critical note" to his Narrative and Critical History of America, vol. iv. (1884), pp. 257-262; it is, however, a more or less inaccurate and incomplete summary. James Constantine Pilling was the first bibliographer to get at all a proper grasp of the subject, in his Bibliography of the Algonquian Languages (Washington, 1891), pp. 288-295, with seven facsimile titlepages of the 1703 French editions. He made some mistakes, which reappeared in Roy and Dionne, who drew almost bodily from him. J. Edmond Roy appended a bibliography to his otherwise very important work on "Le Baron de Lahontan," published in the Proceedings and Transactions of the Royal Society of Canada for 1894, section i. His monograph is divided into the following divisions: "Avant-propos," pp. 63-64; genealogy and biography of Lahontan, pp. 64-109; examination and critique of Lahontan's book, pp. 109-165; "Piéces Justificatives" (documents), pp. 166-179; "Notes sur les diverses Editions des Ouvrages de Lahontan," pp. 179-192. There is also a separate issue of his work from the "Proceedings," with its own printed wrapper. Philéas Gagnon, in his Essai de Bibliographie Canadienne (Quebec, 1895), item 1922, summarized the bibliography of Lahontan

in about ten lines. Narcisse E. Dionne is the latest bibliographer of the subject, in *Le Courrier du Livre* (Quebec: Raoul Renault, 1899), vol. iii, pp. 313-326. His work is merely a compilation from former bibliographies and sale-catalogues, presents nothing original, and is uncritical.

In the present account, the abbreviated designation for the location of copies is explained by the following key:

B = Boston Public Library.

BA = Boston Athenæum.

BE = Bureau of Ethnology, Washington, D. C.

BM = British Museum, London.

BN = Bibliothèque Nationale, Paris.

C = Library of Congress, Washington, D. C.

HC = Harvard College Library, Cambridge, Mass.

JCB = John Carter Brown Library, Providence, R. I.

LLQ = Legislative Library, Quebec.

LP = Library of Parliament, Ottawa.

LU = Laval University, Quebec.

MHS = Massachusetts Historical Society, Boston.

NL = New York Public Library (Lenox Library Building).

NYHS = New York Historical Society, New York City.

WHS = Wisconsin Historical Society, Madison.

The arrangement pursued is chronological, by the imprint date of each volume; when the volumes of an edition bear the same date they are placed sequentially under that particular year. Each volume, in fact, has for identification its own earmarks.

It is a pleasure to acknowledge the special facilities afforded by librarians in the prosecution of this work, and particularly to Mr. George Parker Winship, librarian of the Carter Brown Library, and Dr. Herbert Putnam, Librarian of Congress.

1703 - FRENCH: Angel issue - Vol. 1.

Nouveaux | Voyages | de | Mr. le Baron de Lahontan, | dans | l'Amerique | Septentrionale, | Qui contiennent une rélation des différens Peuples | qui y habitent; la nature de leur Gouvernement; leur | Commerce, leurs Coutumes, leur Religion, & | leur manière de faire la Guerre. | L'intérêt des François & des Anglois dans le Commerce qu'ils font avec ces Nations; l'avantage que | l'Angleterre peut retirer dans ce Païs, étant | en Guerre avec la France. | Le tout enrichi de Cartes & de Figures. | Tome Premier. | [Emblematic circular cut of Angel, etc., with inscription underneath] |

A La Haye, | Chez les Fréres l'Honoré, Marchands Libraires. | M. D C C III. |

Collation. — 12mo; title, verso blank; "A sa Majesté Frederic IV," pp. (4); "Preface," pp. (7); "Table des Lettres du Tome I," pp. (9); "Voyages" or text, pp. 1–266; "Explication de quelques Termes qui se trouvent dans le premier tome," pp. 267–279; verso of p. 279 blank. No mispaging. The 2d, 4th, 6th, 8th, 12th, and 17th lines and place and date of imprint printed in red.

Plates. — Opposite pp. 34, 46, 72, 85, 98, 116, 141, 174, 211, 226, and 242; three frontispieces, namely, a globe and bird in a circle, an Indian in an oval with superscription "Et leges et sceptra terit," and a small "Carte generale de Canada a petit point;" also a large folded "Carte que le Gnacsitares ont dessiné," etc., found sometimes opp. p. 1, but intended for p. 136. In the preface of this volume the following note appears: "La Carte mise à la tête du premier Volume doit se raporter à la 16. Lettre du même Volume."

Signatures. — * in eleven, A—L in twelves, M in eight. Sig. I₅ printed correctly.

Copies. - BM, JCB (the Globe and Indian frontispieces mounted),

NL (two, one in perfect condition, and one lacking Globe and Indian frontispieces; both copies bound in contemporary hogskin), NYHS (imperfect and otherwise a poor copy).

1703 - FRENCH: Angel issue - Vol. 2.

Memoires | de | l'Amerique | Septentrionale, | ou la Suite | des Voyages de Mr. le | Baron de Lahontan. | Qui contiennent la Defeription d'une grande éten- | duë de Païs de ce Continent, l'interêt des François & des | Anglois, leurs Commerces, leurs Navigations, | les Mœurs & les Coutumes des Sauvages &c. | Avec un petit Dictionaire de la Langue du Païs. | Le tout enrichi de Cartes & de Figures. | Tome Second. | [Same cut as in first volume] |

A La Haye, | Chez les Fréres l'Honoré, Marchands Libraires. | M. DCCIII. |

Collation. — 12mo; title, verso blank; "Memoires," pp. 3-194; half-title: "Petit | Dictionaire | de la Langue | des Sauvages," on p. [195]; p. [196] blank; "Petit Dictionaire," pp. 197-220; "Table des Matieres contenues dans les deux tomes," pp. (16). P. 219 is mispaged 29. The 1st, 3d, 6th, 7th, 12th, and 14th lines and place and date of imprint printed in red.

Plates. — Opposite pp. 95, 125, 133, 148, 155, 160, 185, 187, 188, 189, and 191; a large folded "Carte generale de Canada Dediée au roy. de Danemark," opp. p. 3; two frontispieces, namely, a globe and bird in a circle, and an Indian in an oval, exactly like these two cuts in the first volume of this issue.

Signatures. - A-I in twelves, K in ten.

Copies. — BM, JCB (the Globe and Indian frontispieces mounted), NL (two, one in perfect condition, and one lacking Globe and Indian frontispieces), NYHS (imperfect and otherwise a poor copy).

1703 - French: Angel issue - Vol. 3.

Suple'ment | aux Voyages | du | Baron de Lahontan, | Où l'on trouve des Dialogues curieux | entre | l'Auteur | et | un Sauvage | De bon sens qui a voyagé. | L'on y voit aussi plusieurs Observations faites par le même | Auteur, dans ses Voyages en Portugal, en Espagne, | en Hollande, & en Dannemarck, &c. | Tome Troisie'me. | Avec Figures. | [Same cut as in vols. 1 and 2 of Angel issue] |

A La Haye, | Chez les Frères l'Honoré, Marchands Libraires. | M. DCC. III. |

Collation. — 12mo; title, verso blank; "Preface," pp. (12); "Avis De l'Auteur, Au Lecteur," pp. (2); "Dialogues Ou Entretiens entre un Sauvages, Et le Baron de Lahontan," pp. 1–103; p. [104] blank; half-title: "Voyages | Du | Baron de Lahontan | En | Portugal, | Et en | Danemarc," on p. [105]; p. [106] blank; "Voyages De Portugal, Et de Danemarc," pp. 107–222. P. 86 is mispaged 89. Title-page printed wholly in black.

Plates. — Folded plates at pp. 1, 118, 149, and 155; folded maps of Portugal and Denmark, by N. de Fer, opp. pp. 107 and 145, respectively. Signatures. —* in eight, A—I in twelves, K in three (some copies

have a blank leaf to complete the last signature in four).

Copies. - BM, JCB, LP.

1703 - FRENCH: Ornament issue - Vol. 1.

Nouveaux | Voyages | de | M^r le Baron de Lahontan, | dans | l'Amerique | Septentrionale, | Qui contiennent une Relation des differens | Peuples qui y habitent; la nature de leur | Gouvernement; leur Commerce, leurs Coû- | tumes, leur Religion, & leur maniére de | faire la Guerre. | L'intérêt des François & des Anglois dans le Commer- | ce qu'ils font avec ces Nations; l'avantage que | l'Angleterre peut

retirer dans ce Païs, étant | en Guerre avec la France. | Le tout enrichi de Cartes & de Figures. | Tome Premier. | [Ornament] |

A La Haye, | Chez les Fréres l'Honoré, Marchands Libraires. | M. DCIII. |

Collation. — 12mo; title, verso blank; "A sa Majesté Frederic IV," pp. (4); "Preface," pp. (7); "Table des Lettres du Tome I," pp. (11); "Voyages" or text, pp. 1–266; "Explication de quelques Termes qui se trouvent dans le premier tome," pp. 267–279; verso of p. 279 blank. Pp. 35, 82, 98, 123, 128, 177, 241, and 242 are mispaged 34, 84, 78, 133, 126, 176, 242, and 142, respectively. The 2d, 4th, 6th, 8th to 12th, and 18th lines and place and date of imprint printed in red.

Plates. — Frontispiece and opposite pp. 14, 34, 47, 72, 85, 98, 116, 141, 155 (really belongs in second volume at that page), 174, 225, and 242; a small "Carte generale du Canada en petit point," opp. p. 9, and folded "Carte que les Gnacsitares ont Dessine," etc., at p. 136.

Signatures. —* in twelve, A—L in twelves, M in eight. Sig. I₅ is misprinted I₃.

Copies .- B, BA, JCB, MHS.

1703 - FRENCH: Ornament issue - Vol. 2.

Memoires | de | l'Amerique | Septentrionale, | ou la Suite des Voyages | de | Mr le Baron de Lahontan. | Qui contiennent la Defcription d'une grande | étenduë de Païs de ce Continent, l'intérêt | des François & des Anglois, leurs Com- | merces, leurs Navigations, les Mœurs & | les Coûtumes des Sauvages &c. | Avec un petit Dictionnaire de la Langue du Païs. | Le tout enrichi de Cartes & de Figures. | Tome Second. | [Ornament] |

A La Haye, | Chez les Fréres l'Honoré, Marchands Libraires. | M. DCCIII. |

Collation. — 12mo; title, verso blank; "Memoires," pp. 3-194 (mispaged 164); half-title: "Petit | Dictionaire | de la Langue | des Sauvages," on p. [195]; p. [196] blank; "Petit Dictionaire," pp. 197-220; 'Table des Matieres contenues dans les deux tomes," pp. (17), verso of last leaf blank; one blank leaf to complete sig. K. Pp. 167, 169, 175, 194 and 219 are mispaged 761, 269, 375, 164, and 26, respectively. The 1st, 3d, 5th, 7th, 13th, and 15th lines and place and date of imprint printed in red.

Plates. — Opposite pp. 55, 95, 101, 125, 130, 151, 174, 189, 190, and 191; a "Carte generale de Canada," opp. p. 5.

Signatures. — A—K in twelves, the last leaf blank. D_3 is printed in small cap., and F_3 is misprinted F_2 . The small printer's ornament, or fleuron, differs in size from that of the first volume of this issue.

Copies. - B, BA, JCB, MHS.

1703 - FRENCH: Globe issue - VOL. 1.

Nouveaux | Voyages | de | M^r le Baron de Lahontan, | dans | l'Amerique | Septentrionale, | Qui contiennent une relation des differens Peuples | qui y habitent; la nature de leur Gouvernement; | leur Commerce, leur Coutumes, leur Reli- | gion, & leur maniere de faire la Guerre. | L'intérêt des François & des Anglois dans le Commer- | ce qu'ils font avec ces Nations; l'avantage que | l'Angleterre peut retirer dans ce Païs, étant | en Guerre avec la France. | Le tout enrichi de Cartes & de Figures. | Tome Premier. | [Cut of a globe] |

A La Haye, | Chez les Fréres l'Honoré. Marchands Libraire [sic] | M. DCCIII. |

Collation. — 12mo; collation the same as the "Ornament" issue of the same year, with similar mispaging and signatures.

Plate. — The plate for p. 155 is sometimes found in this volume, but really belongs in the second volume. The title-pages of both vol-

umes of this "Globe" issue are printed entirely in black ink, and the plates are superior to those in the "Ornament" issue. The "Globe" issue has corrections in the place-nomenclature on the maps, and some additions of places on these maps have also been noticed. The "Ornament" issue has fancy initial letters, head and tail pieces, while the "Globe" issue is simpler in this respect; but the two issues agree typographically as to text, even in broken letters and singular mispaging.

Copies. - BA, C, LLQ, LU, NL.

1703 - FRENCH: Globe issue - Vol. 2.

Memoires | de | l'Amerique | Septentrionale, | ou la Suite des Voyages | de | M^r le Baron de Lahontan. | Qui contiennent la Defcription d'une grande étenduë de | Païs de ce Continent, interêt des François & des | Anglois, leurs Commerces, leurs Navigations, les | Mœurs & les Coutumes des Sauvages, &c. | Avec un petit Dictionnaire de la Langue du Païs. | Le tout enrichi de Cartes & de Figures. | Tome Second. | [Cut of a globe] |

A La Haye, | Chez les Fréres l'Honoré, Marchand [sic] Libraires.

Collation. — 12mo. The plate which is found in the "Ornament" issue of this volume opposite p. 55 is properly placed at p. 155 in this "Globe" issue.

Plates. — "Lac des Outagamis" and another plate containing a bow, hatchet, etc., and scenes in Indian warfare and cruelty, are not found similarly located in several copies examined; the former appears to belong opp. p. 165, and the latter opp. p. 174.

Signatures. — Some copies have p. 218 misprinted 418, and the signature mark D_3 is not printed in small caps, as in the "Ornament" issue, but sig. F_3 is misprinted F_2 .

Copies. - BA, C, LLQ, LU, NL.

1703 — ENGLISH — VOL. 1.1

New | Voyages | to | North-America. | Containing | An Account of the feveral Nations of that vast Con- | tinent; their Customs, Commerce, and Way of | Navigation upon the Lakes and Rivers; the feve-| ral Attempts of the English and French to disposses | one another; with the Reasons of the Miscarriage | of the former; and the various Adventures be- | tween the French, and the Iroquese Confederates of | England, from 1683 to 1694. A Geographical Description of Canada, and a Natu- | ral Hiftory of the Country, with Remarks upon | their Government, and the Interest of the English | and French in their Commerce. | Also a Dialogue between the Author and a General of the | Savages, giving a full View of the Religion and strange | Opinions of those People: With an Account of the Au- | thors Retreat to Portugal and Denmark and his Remarks on those Courts. To which is added, A Dictionary of the Algonkine Language, which is generally | spoke in North-America. | Illustrated with Twenty Three Mapps and Cutts. | Written in French | By the Baron Lahontan, Lord Lievtenant | of the French Colony at Placentia in Newfoundland, now in England. | Done into English. | In Two Volumes. A great part of which never Printed in the Original.

London: Printed for H. Bonwicke in St. Paul's Church-yard; |
T. Goodwin, M. Wotton, B. Tooke, in Fleetstreet; and S. Manship
| in Cornhil, 1703. |

Collation. — 8vo; title, verso blank; "To His Grace William Duke of Devonshire," pp. (2); "The Preface," pp. (8); "The Contents," pp. (12); "Some New Voyages" pp. 1–202; "Memoirs of North-America," pp. 203–274; "A Table explaining some Terms made use of in both Volumes," pp. 275–280; "Books lately Printed,

¹ This is the original English edition which is herewith reprinted.

&c.," p. (1); one blank page. No mispaging. The "Table" ends in the midst of the letter "T" on p. 280, and there is a superfluous catch-word "THE" at the foot of that page.

Plates. — Opposite pp. 26, 43, 55, 65, 75, 89, 106, 160, 184 and 225 (map of Newfoundland); a small full-page map of Canada to face the title-page, and two large folded maps to face p. 1, as follows: (A) "A General Map of New France Com, call'd Canada," (B) "A Map drawn upon Stag-skins by ye Gnacsitares," etc.

Signatures. — A in eight. a in four, B—S in eights, T in four, and one advertisement leaf.

Copies. - B, HC, JCB, MHS, NL (three), WHS.

The following extract from the preface of this volume is worthy of notice here:

While my Book was a Printing in Holland, I was in England; and as soon as it appear'd, several English Gentlemen of a distinguishing Merit, who understand the French as well as their Mother Tongue, gave me to know, that they would be glad to see a more ample Relation of the Manners and Customs of the People of that Continent, whom we call by the name of Savages. This oblig'd me to communicate to these Gentlemen, the substance of the several Conferences I had in that Country with a certain Huron, whom the French call Rat. While I stay'd at that American's Village, I imploy'd my time very agreeably in making a careful Collection of all his Arguments and Opinions; and as soon as I return'd from my Voyage upon the Lakes of Canada, I shew'd my Manuscript to Count Frontenac, who was so pleas'd with it, that he took the pains to assist me in digesting the Dialogues, and bringing them into the order they now appear in: For before that, they were abrupt Conferences without Connexion. Upon the Solicitation of these English Gentlemen, I've put these Dialogues into the hands of the Person who translated my Letters and Memoirs: And if it had not been for their pressing Instances, they had never seen the light; for there are but few in the World that will judge impartially, and without prepossession, of some things contained in 'em.

I have likewise intrusted the same Translator with some Remarks that I made in Portugal, and Denmark, when I fled thither from Newfound-Land. There the Reader will meet with a description of Lisbon and Copenhagen, and of the capital City of Arragon.

To the Translation of my first Volume, I have added an exact Map of Newfound-Land, which was not in the Original. I have likewise corrected almost all the Cuts of the Holland Impression, for the Dutch Gravers had murder'd 'em, by not understanding their Explications, which were all in French. They have grav'd Women for Men, and Men for Women; naked Persons for those that are cloath'd, and è Contra. As for the Maps, the Reader will find 'em very exact; And I have taken care to have the Tracts of my Voyages more nicely delineated, than in the Original.

1703 - ENGLISH - VOL. 2.

New | Voyages | to | North-America. | Giving a full Account of the Customs, | Commerce, Religion, and strange O- | pinions of the Savages of that Country. | With | Political Remarks upon the Courts | of Portugal and Denmark, and the Present | State of the Commerce of those Countries. | Never Printed before. | Written | By the Baron Lahontan, Lord | Lieutenant of the French Colony at | Placentia in Newfoundland: Now in | England. | Vol. II. |

London: | Printed for H. Bonwicke in St. Paul's Church-yard; T. Goodwin, | M. Wotton, B. Tooke in Fleetstreet; and S. Manship in Cornhil, | 1703. |

Collation. — 8vo; title, verso blank; "A Discourse," pp. 1-89; "A Conference or Dialogue," pp. 90-183; p. [184] blank; "An Appendix, Containing Some New Voyages to Portugal and Denmark," pp. 185-286; "A Short Dictionary Of the most Universal Language of the Savages," pp. 287-302; "The Index," pp. (13); one blank page. The second figure of the paging of p. 43 is inverted and p. 279 is misprinted 276. Sets of this edition are usually very much mixed up in the arrangement of the preliminary and end leaves, and the majority of copies examined lacked the frontispiece to the second volume.

Plates. — Frontispiece containing an Indian within an oval, having the superscription "Et Leges et Sceptra terit"; and opposite pp. 5, 29, 36, 51, 59 (two), 80, 82, 84 and 86.

Signatures. - Title-page, Aa-Si in eights, Tt in seven, Vv in seven.

Copies. — B (with frontispiece), HC (lacks front.), JCB (with front.), MHS (lacks front.), NL (two, both lack front.), WHS (lacks front.).

1704 - FRENCH - VOL. 1.

Nouveaux | Voyages | de Mr le Baron | de Lahontan | dans | l'Amerique | Septentrionale. | Qui contiennent une relation des differens Peu- | ples qui y habitent, la nature de leur Gouver- | nement, leur Commerce, leur Coûtume, leur | Religion, & leur maniere de faire la Guerre. | L'interêt des François & des Anglois dans le | Commerce qu'ils font avec ces Nations, l'a- | vantage que l'Angleterre peut retirer dans ce | Païs, étant en Guerre avec la France. | Le tout enrichi de Cartes & de Figures. | Tome Premier. | [Small ornament] |

A La Haye, | Chez les Freres LHONORE', Marchands Libraires. | M. DCCIV. |

Collation. — 12mo; title, verso blank; "A sa Majesté Frederic IV," pp. (2); "Preface," pp. (5); "Table des Lettres du I. Tome," pp. (9); "Voyages," pp. 1–266; "Explication de quelques Termes," pp. 267–280. P. 82 is misprinted 84. The title-page printed wholly in black.

Plates. — Frontispiece of an Indian in an oval, and opposite pp. 14, 34, 47, 72, 85, 98, 116, 141, 174, 225 and 242; a small "Carte générale du Canada en petit point" opp. p. 1 of the text; a folded map opp. p. 136, entitled: "Carte que les Gnacsitares ont Dessine," etc.

Signatures. — A—M in twelves, N in six (the last leaf blank). Sig. E_5 is misprinted E_6 .

Copies. - JCB, LP.

1704 - FRENCH - VOL. 2.

Memoires | de | l'Amerique | Septentrionale, | ou | la Suite des Voyages | de | Mr le Baron de Lahontan. | Qui contiennent la Defcription d'une | grande étenduë de païs de ce Conti- | nent, l'interêt des François & des An- | glois, leurs Commerces, leurs Na- | vigations, les Mœurs & les Coûtu- | mes des Sauvages, &c. | Avec un petit Dictionnaire de la Langue du Païs. | Le tout enrichi de Cartes & de Figures. | Et augmenté dans ce second Tome de la ma- | niere dont les Sauvages se régalent. | [Small ornament, same as in vol. 1] |

A La Haye, | Chez les Freres LHONORE', Marchands Libraires. | M. DCCIV. |

Collation. — 8vo; title, verso blank; "Memoires," pp. 3-198; "Petit Dictionaire," pp. 199-222; "Table des Matieres," pp. (18). Pagination of p. 101 imperfectly printed 10. Title-page printed wholly in black.

Plates. — Opposite pp. 95, 98, 101, 125, 130, 151, 155, 167, 185, 189, 190, and 191; a folded "Carte generale de Canada" opp. p. 5.

Signatures. — A—K in twelves.

Copies. - JCB, LP.

1704 - FRENCH - VOL. 3.

Suite | Du | Voyage, | De l'Amerique, | Ou Dialogues | De Monfieur le | Baron de Lahontan | Et d'un | Sauvage, | Dans l'Amerique. Contenant une description | exacte des mœurs & des coutumes de ces | Peuples Sauvages. | Avec les Voyages du même en Portgugal & en | Danemarc, dans lesquels on trouve des parti- | cularitez trés curieuses, & qu'on n'avoit | point encore remarquées. | Le tout enrichi de Cartes & de Figures. | [Small scrolled ornament] |

A Amsterdam, | Chez la Veuve de Boeteman, | Et se vend | A Londres, chez David Mortier, Li- | braire dans le Strand, à l'Enseigne d'Erasme. | M. DCCIV. |

Collation. - 12mo; title, verso blank; "Preface," pp. (12); "Avis

De l'Auteur Au Lecteur," pp. (2); "Dialogues," pp. 1–103; p. [104] blank; half-title: "Voyages | Du | Baron de Lahontan | En Portugal, | Et en | Danemarc," on p. [105]; p. [106] blank; text of "Voyages," pp. 107–222. P. 86 is mispaged 89. The 1st, 3d, 5th, 7th, and 9th lines and place of imprint printed in red.

Plates. — Opposite pp. 1, 118, 149, and 155; a map of Portugal at p. 107, and a map of Denmark at p. 145.

Signatures. — * in eight, A—I in twelves, K in three. This volume is merely a reissue of the original sheets of the 1703 edition of the Suplément, with a new title-page. We have seen sets of the "Angel issue" of vols. I and 2 accompanied by the 1703 edition of the Suplément; by the 1704 Suite, and by the issue of 1704 called Dialogues (vide next item).

Copies. - LLQ, NL.

1704 - FRENCH: Dialogues issue - Vol. 3.

Dialogues | De Monsieur le | Baron de Lahontan | Et d'un | Sauvage, | Dans l'Amerique. | Contenant une description exacte des mœurs | & des coutumes de ces Peuples Sauvages. | Avec les Voyages du même en Portugal & en | Danemarc, dans lesquels on trouve des parti- | cularitez trés curieuses, & qu'on n'avoit | point encore remarquées. | Le tout enrichi de Cartes & de Figures. | [Cut, a vase of flowers]

A Amsterdam, | Chez la Veuve de Boeteman, | Et se vend | A Londres, chez David Mortier, Li- | braire dans le Strand, à l' Enseigne d' Erasme. | M. DCCIV. |

Collation. — This is a separate issue of the Suite Du Voyage of this year, which as already shown in loco is merely the sheets of the 1703 original with a new title-page.

Copies. - BM, C, JCB, NL (two).

1705 - FRENCH: Jonas l'Honoré - Vol. 1.

Voyages | du Baron | de La Hontan | dans | l'Amerique | Septentrionale, | Qui contiennent une Rélation des différens Peuples | qui y habitent; la nature de leur Gouvernement; leur | Commerce, leur Coûtumes, leur Religion, & | leur maniére de faire la Guerre: | L'Intérêt des François & des Anglois dans le Com- | merce qu'ils font avec ces Nations; l'avantage que | l'Angleterre peut retirer de ce Païs, étant | en Guerre avec la France. | Le tout enrichi de Cartes & de Figures. | Tome Premier. | Seconde Edition, revuë, corrigée, & augmentée. | [Cut, with emblematic scene, globe, pillar and figures] |

A La Haye, | Chez Jonas l'Honoré, & Compagnie. | MDCCV. |

Collation. — 12mo; engraved frontispiece, with title: "Nouveaux | Voyages | du Barron | de Lahontan"; title, verso blank; "Préface," pp. (8); "Table des Lettres du Tome Premier," pp. (8); "Voyages" or text, pp. [1]-364; "Explication de quelques Termes," pp. 365-376. No mispaging. The 1st, 3d, 5th, 6th, 11th to 14th, and 16th lines and place and date of imprint printed in red. In some copies, if not indeed in all, the paper of signatures N—P (pp. 289-360) is browned.

Plates. — Opposite pp. 1, 38, 53, 82, 91, 118, 127, 174, 244, 303, 324, and 340; a folded "Carte que les Gnacsitares ont dessiné," etc., opp. p. 1. The only characteristic variation between the Jonas and François l'Honoré issues of this year seems to be their title-pages.

Signatures. — * in nine, A—P in twelves, Q in eight. Copies. — BM, JCB, NL, NYHS (imperfect).

1705 - FRENCH: Jonas l'Honoré - Vol. 2.

Memoires | de | l'Amerique | Septentrionale, | ou la Suite | des Voyages de Mr. le | Baron de La Hontan: | Qui contiennent la Defcription d'une grande étenduë | de Païs de ce Continent, l'intérêt des François & des | Anglois, leurs Commerces, leurs Navigations, | les

Mœurs & les Coutumes des Sauvages, &c. | Avec un petit Dictionaire de la Langue du Païs. | Le tout enrichi de Cartes & de Figures. | Tome Second. | Seconde Edition, augmentée des Conversations de | l'Auteur avec un Sauvage distingué. | [Same cut as in first volume] |

A Amsterdam, | Pour Jonas l'Honoré à la Haye. | M DCC V. |

Collation. — 12mo; title, verso blank; "Memoires," pp. 5-196; "Conversations de l'Auteur de ces Voyages avec Adario," pp. 197-310; half-title: "Dictionaire | de la Langue | des Sauvages," on p. [311]; p. [312] blank; "Dictionaire," pp. 313-336; "Table Des Matieres principales contenues dans ce II Volume," pp. (2). No mispaging. The 1st, 3d, 6th, 7th, 12th, and 14th lines and place and date of imprint printed in red.

Plates.—Opposite pp. 95, 104, 125, 129, 133, 148, 155, 160, 185, 187, 189, and 191; frontispiece "Carte Generale de Canada a petit point," and a large folded "Carte Generale de Canada" opp. p. 5.

Signatures. — Title-page, A₃—[A₁₂], B—O in twelves, P in one. Copies. —BM, JCB, NL.

1705 - FRENCH: François l'Honoré - VOL. 1.

Voyages | du Baron | de La Hontan | dans | l'Amerique | Septentrionale, | Qui contiennent une Rélation des différens Peuples | qui y habitent; la nature de leur Gouvernement; leur | Commerce, leurs Coûtumes, leur Religion, & | leur maniére de faire la Guerre: | L'Intérêt des François & des Anglois dans le Com- | merce qu'ils font avec ces Nations; l'avantage que | l'Angleterre peut retirer de ce Païs, étant | en Guerre avec la France. | Le tout enrichi de Cartes & de Figures. | Tome Premier. | Seconde Edition, revuê, corrigée, & augmentée. | [Emblematic cut, a globe with five figures seated near a column] |

A Amsterdam, | Chez François l'Honoré vis-à-vis de la Bourse. | M D CC V. | Collation.—12mo; engraved frontispiece, with title: "Nouveaux | Voyages | du Barron | de Lahontan"; title, verso blank; "Preface," pp. (8); "Table des Lettres du Tome Premier," pp. (8); "Voyages" or text, pp. [1]—364; "Explication de quelques Termes," pp. 365-376. No mispaging. The 1st, 3d, 5th, 6th, 11th to 14th, and 16th lines and place and date of imprint printed in red.

Plates. — Opposite pp. 1, 38, 53, 82 (corrected from 72), 91, 118, 127, 174, 244, 303, 324, and 340; a folded "Carte que les Gnacsitares ont dessiné," etc., opp. p. 1, but often found at some other location in the volume. The only characteristic variation between the François and Jonas l'Honoré issues of this year seems to be their title-pages.

Signatures. — * in nine, A—P in twelves, Q in eight. Copies. — B, BM, C, HC.

1705 — FRENCH: François l'Honoré — Vol. 2.

Memoires | de | l'Amerique | Septentrionale, | ou la suite | des Voyages de Mr. le Baron de La Hontan: | Qui contiennent la Defcription d'une grande étenduë | de Païs de ce Continent, l'intérêt des François & des | Anglois, leurs Commerces, leurs Navigations, | les Mœurs & les Coutumes des Sauvages, &c. | Avec un petit Dictionaire de la Langue du Païs. | Le tout enrichi de Cartes & de Figures. | Tome Second. | Seconde Edition, augmentée des Conversations de | l'Auteur avec un Sauvage distingué. | [Same cut as in first volume] |

A Amsterdam, | Chez François l'Honoré & Compagnie. | M DCC V. | Collation. — 12mo; title, verso blank; "Memoires," pp. 5-196; "Conversations," pp. 197-310; half-title: Dictionare | de la Langue | des Sauvages," on p. [311]; p. [312] blank; "Dictionaire," pp. 313-336; "Table Des Matieres principales contenues dans ce II Volume," pp. (2). No mispaging. The 1st, 3d, 6th, 7th, 12th, and 14th lines and place and date of imprint printed in red.

Plates. — Opposite pp. 95, 104, 125, 129, 133, 148, 155, 160, 185, 187, 189, and 191; frontispiece "Carte Generale de Canada a petit point," and large folded "Carte generale du Canada" opp. p. 5, but having the location mark "Pag: 1" engraved upon it.

Signatures. — A—O in twelves, P in one. Copies. — B, BM, C, HC (lacks large map).

1705 - ENGLISH: Extract.

A Voyage to North America. Or a Geographical Description of Canada. By the Baron La Hontan, Lord Lieutenant of the French Colony at Placentia in Newsound-Land.

The above title is the heading of chap. xvi of the original folio edition of John Harris's Navigantium atque Itinerantium Bibliotheca: Or, a Compleat Collection of Voyages and Travels: . . Volume II. (London: Printed for Thomas Bennet . . . MDCCV). The complete extract from Lahontan is embraced by Harris's chapters xvi-xxvi, or pp. 915-928.

The revised editions of Harris (edited by J. Campbell), published in 1744-1748 and 1764, do not contain these excerpts.

1706 - French - Vol. 1.

Voyages (du Baron | de La Hontan | dans | l'Amerique | Septentrionale, | Qui contiennent une Rélation des differens Peuples | qui y habitent; la nature de leur Gouvernement; leur | Commerce, leurs Coûtumes, leur Religion; & | leur manière de faire la Guerre: | L'Interêt des François & des Anglois dans le Com- | merce qu'ils font avec ces Nations; l'avantage que | l'Angleterre peut retirer de ce Païs, étant | en Guerre avec la France. | Le tout enrichi de Cartes & de Figures. | Tome Premier. | Seconde Edition, revuë, corrigé, & augmentée. | [Cut of three oherubs] |

A La Haye, | Chez Charles Delo, fur le Singel. | MDCCVI. |

This edition is merely a reissue from the same sheets of the two 1705 issues of François and Jonas l'Honoré, with which it agrees in collation; even the paper of signatures N—P is browned as in them, and all typographical peculiarities are repeated in the body of both volumes.

Copies. - BA (lacks many plates and the large map), JCB, NL.

1706 - FRENCH - VOL. 2.

Memoires | de | l'Amerique | Septentrionale, | ou la Suite | des Voyages de Mr. le | Baron de La Hontan: | Qui contiennent la Defcription d'une grande étenduë | de Païs de ce continent, l'interêt des François & des | Anglois, leurs Commerces, leurs Navigations, | les Mœurs & les Coutumes des Sauvages, &c. | Avec un petit Dictionaire de la Langue du Païs. | Tome Second. | Seconde Edition, augmenté des Conversations | de l'Auteur avec un Sauvage distingué. | [Cut of two cherubs bearing the host] |

A La Haye, | Chez Charles Delo, sur le Singel. | MDCCVI. |

This edition is merely a reissue from the same sheets of the two 1705 issues of François and Jonas l'Honoré, with which it agrees in collation.

Copies. - BA (lacks many plates and the large map), JCB, NL.

1707 — FRENCH — Vol. 1.

Nouveaux | Voyages | de Monsieur | le Baron de Lahontan, | dans | l'Amerique | Septentrionale, | Qui contiennent une Relation des diffe- | rens Peuples qui y habitent, la nature | de leur Gouvernement, leur Commerce, | leurs Coûtumes, leur Religion, & leur | maniere de faire la Guerre. | L'interêt des François & des Anglois dans le | Commerce qu'ils font avec ces Nations; | l'avantage que la France,

peut retirer dans ce | Païs, étant en Guerre avec l'Angleterre. | Le tout enrichi de Cartes & de Figures. | Tome Premier. | [Floral cut] |

A La Haye, | Chez Isaac Delorme, Libraire. | M. DCCVII. |

Collation. — 12mo; title, verso blank; "A sa Majesté Frederic IV," pp. (4); "Preface," pp. (6); "Table des Lettres du tome I," pp. (6); "Voyages," pp. 1-342; "Explication de quelques Termes qui se trouvent dans le premier Tome," pp. 343-354; "Table des Matieres contenues dans le premier Tome," pp. (12). Pp. 22, 190, 191, 193, 218, 282, and 283 are mispaged 72, 192, 193, 195, 198, 284, and 285, respectively. Title-page printed wholly in black.

Plates. — The copy in the Library of Congress, the only one I have been able to examine, evidently lacks six plates and two maps. It has a frontispiece of an Indian in an oval, and plates opposite pp. 47, 101, 119, 161, and 313. Two leaves from sig. E (pp. 107-110) are also wanting in that copy.

Signatures. — Title, a in eight, A—B in sixes, b in twelve, C—P in twelves, Q in four (last leaf blank). F5 printed Fv; I4 printed Iiiij; I5 printed Iv.

Copies. - C (imperfect).

1708 - FRENCH - VOL. 2.

Memoires | de | l'Amerique | Septentrionale, | ou la Suite des Voyages | de Monsieur | le Baron de Lahontan, | qui contiennent | La Description d'une grande étenduë de | Païs de ce Continent, l'interêt des | François & des Anglois, leurs Com- | merces, leurs Navigations, les Mœurs | & les Coutumes des Sauvages &c. | Avec un Dictionnaire de la Langue du Païs. | Le tout enrichi de Cartes & de Figures. | Tome Seconde. | [Cut, a pot of flowers] |

A La Haye, | Chez Isaac Delorme, Libraire. | M. DCCVIII. |

Collation. — 12mo; title, verso blank; "Memoires," pp. 1-215;

p. [216] blank; "Petit Dictionaire de la Langue des Sauvages," pp. 217-239; verso of p. 239 blank. Pp. 38, 39, 40, 44, 105, 116, 150, and 160 are mispaged 36, 37, 38, 48, 89, 115, 250, and 60, respectively. The title-page printed wholly in black.

Plates. — The copy in the Library of Congress, the only one I have been able to examine, evidently lacks five plates and perhaps a small map of Canada. It has plates opposite pp. 97, 104, 132, 136, 155, 166, and 211; and a "Carte generale de Canada" opp. p. 3.

Signatures. — Title, A—K in twelves. Sig. A₃ is printed Aiij; C₅ printed C_v; E₅ printed E_v; K₂ printed Kij.

Copies. - C (imperfect).

1708 - French - Vol. 3.

Dialogues | de Monsieur | le Baron de Lahontan, | et d'un | Sauvage, | dans l'Amerique. | Contenant | Une description exacte des mœurs | & des coutumes de ces Peuples | Sauvages. | Avec les Voyages du même en Portugal | & en Danemarc, dans lesquels on | trouve des particularitez très-curieuses, | & qu'on n'a point encore remarquées. | Le tout enrichi de Cartes & de Figures. | Tome Troisieme. | [Same floral cut as in vol. 1] |

A La Haye, | Chez Isaac Delorme, Libraire. | M. DCCVIII. |

Collation. — 12mo; title, verso blank; "Preface," pp. (13); "Avis de l'Auteur au Lecteur," pp. (3); "Dialogues," pp. 1-174; one blank leaf for pp. [175] and [176]; half-title: "Voyages | de | Portugal | et de | Danemarc," on p. [177; p. [178] blank; "Voyages," pp. 179-374. Pp. 265, 268, 269, 272, 273, 276, 277, 280, 281, 284, 285, and 288 are mispaged 269, 272, 273, 276, 277, 280, 281, 284, 285, 288, 289, and 290, respectively. Title-page printed wholly in black.

Plates. - The copy in the Library of Congress, the only one I have

been able to examine, evidently lacks three plates and two maps, of Portugal and Denmark. It has one plate opposite p. 1.

Signatures. — a in five, b in four, A—P in twelves, Q in eight (last leaf blank). Sig. H₄ is a blank leaf.

Copies. - C (imperfect).

1709 - FRENCH - VOL. 1.

Nouveaux | Voyages | de Mr le Baron | de Lahontan, | dans | l'Amerique | Septentrionale. | Qui contiennent une relation des differens Peu- | ples qui y habitent, la nature de leur Gouver- | nement, leur Commerce, leur Coûtume, leur | Religion, & leur maniere de faire la Guerre. | L'intetêt des François & des Anglois dans le | Commerce qu'ils font avec ces Nations, l'a- | vantage que l'Angleterre peut retirer dans | ce Païs, étant en Guerre avec la France. | Le tout enrichi de Cartes & de Figures. | Tome Premier. | [Small ornament] |

A La Haye, | Chez les Freres L Honoré, Marchands | Libraires. | M. DCCIX.

Collation. — 12mo; title, verso blank; "A sa Majesté Frederic IV," pp. (3); "Preface," pp. (5); "Table des Lettres du I. tome," pp. (8); "Voyages," pp. 1–266; "Explication de quelques Termes," pp. 267–280. Pp. 229 and 274 are misprinted 129 and 174, respectively. Title-page printed entirely in black.

Plates. — Frontispiece of an Indian and opposite pp. 14, 34, 47, 72, 85, 98, 116, 141, 174, 225, and 242; small "Carte generale du Canada en petit point" opp. p. 1, and a small folded "Carte que les Gnacsitares ont Dessine" opp. p. 136.

Signatures. — A—M in twelves, N in six (the last leaf blank). Copies. — HC (two), JCB.

1709 - FRENCH - VOL. 2.

Memoires | de | l'Amerique | Septentrionale, | ou | la Suite des Voyages | de | Mr le Baron de Lahontan. | Qui contiennent la Defcription d'une | grande étenduë de païs de ce Con- | tinent, l'interêt des François & des | Anglois, leurs Commerces, leurs | Navigations, les Mœurs & les Coû | tumes des Sauvages, &c. | Avec un petit Dictionnaire de la Langue du Païs. | Le tout enrichi de Cartes & de Figures. | Et augmenté dans ce second Tome de la ma- | niere dont les Sauvages se régalent. | [Same small ornament as in vol. 1]

A La Haye, | Chez les freres L Honoré, Marchands Libraires. | M. DCCIX. |

Collation. — 12mo; title, verso blank; "Memoires," pp. 3-198; "Petit Dictionaire de la Langue des Sauvages," pp. 199-222; "Table des Matieres contenues dans les deux Tomes," pp. (18). Pp. 200 and 220 are mispaged 220 and 120, respectively. Title-page printed entirely in black.

Plates. — Opposite pp. 95, 101, 125, 130, 151, 155, 167, 185, 189, 190, and 191; a folded "Carte generale de Canada" opp. p. 5.

Signatures. — A—K in twelves. Sig. K₄ is misprinted K₃. Copies. — HC (two), JCB.

1709 - GERMAN: Abridgment.

Des berühmten | Herrn | Baron De Lahontan | Neueste Reisen | Nach | Nord-Indien / | Oder dem | Mitternächtischen America, | Mit vielen besondern und bey keinem Scribenten | befindlichen | Curiositæten. | Aus dem Frantzösischen übersetzet | Von | M. Vischer. |

Hamburg und Leipzig / | Im Reumannischen Verlag / MDCCIX. | Collation. — 12mo; doublepage title, with reverse blank; "Gen-

eigter Leser!", signed by the translator and dated at "Hamburg d. 15. April: 1709," pp. (8); text with heading: "Des Herrn Baron de la Hontan Nord-Indien," pp. 1–252; half-title of second part: "Der | Historischen | Nachrichten | Des | Herrn Baron de la | Hontan, | Von | Nord-Indien / | Zweyter Theil," on p. 253; text of same, pp. 254–432; "Anhang eines Wörter-Buchs von der Wilden Sprache," pp. 433–454; "Register," pp. 455–459; verso of p. 459 blank. Pp. 127, 373, 376, 377, and 380 are mispaged 107, 343, 347, 358, and 339, respectively. Title-page printed wholly in black.

Plates. — No plates, but small folded "General Carte von Canada" before the title-page.

Signatures. —)(in six (of which the folded title-page is a part), a—t in twelves, u in two. The signature mark of b₆ is on the verso of that leaf, and that of d₄ is wanting.

Copies. - BM, C, JCB.

1710 - DUTCH: Extract.

Van den oorspronk en de kracht der Vooroordeelen, Door J. T. Als mede een koort Uyttreksel Uyt de Aanteykeninge van de Baron de Lahontan, rakende de Zeden, 't Geloof, en't verstant van de Wilden tot Canada, en de lof der hedendaagse Eeuw, in vergelykinge, van de voorgaande Eeuwen. En dat er zoo veele Atheisten niet zyn als men doorgaans gelooft, Door J. de Klerk. Amsterdam: Jan Blum. 1710. 12mo.

This title is copied from Joseph Sabin's Dictionary of Books Relating to America, item 38048. A distorted title of the same is given in Frederik Muller's Catalogue of Books, Maps, Plates on America. Part I. (Amsterdam, 1872), item 317. I have not seen this extract. See another edition, under 1723.

1711 - GERMAN.

Des berühmten | Herrn | Baron De Lahontan | Neueste Reisen | Nach | Nord-Indien / | Oder dem | Mitternächtischen America | Mit vielen besondern und bey keinem Scribenten befindlichen | Curiositæten. | Auch bey dieser andern Auflage mit | Seiner Reise nach Portugall / Dennemarck und | Spanien / vermehret. | Aus dem Frantzösischen übersetzet | Von M. Vischer. |

Hamburg und Leipzig | Im Reumannischen Verlag | MDCCXI. | Collation. — 12mo; doublepage title, with reverse blank; "Vorrede. An den verständigen Leser," dated at end "Hamburg, d. 20. Novemb. 1710," pp. (19); one blank page; text headed: "Des Herrn Baron de la Hontan Nord-Indien," pp. 1-316; half-title: "Der | Historischen | Nachrichten | Des | Herrn Baron de la | Hontan, | Von | Nord-Indien | Zweyter Theil," on p. [317]; text of same, pp. 318-563; "Anhang eines Wörter-Buchs von der Wilden Sprache," pp. 563-590; "Des Berühmten Herrn Baron de la Hontan Reise nach Portugall und Dennemarck," pp. 591-747; "Register," pp. 748-753; verso of p. 753 blank. Pp. 51, 212, and 359 are mispaged 24, 112, and 395, respectively; there is also an elision of pp. 254 and 255. Title-page wholly in black.

Plates. — No plates, but a "General-Carte von Canada," folded, to precede p. 1.

Signatures. —)(in twelve (of which the folded title-page forms a part), A—Hh in twelves, Ii in four. Signature mark R₄ is wanting. The translator calls this the "Zweite Auflage" in German.

Copies. - JCB.

1715 - FRENCH - VOL. 1.

Nouveaux | Voyages | de M^{r.} le Baron | de Lahontan, | dans | l'Amerique | Septentrionale. | Qui contient une relation des differens | Peuples | qui y habitent, la nature de leur Gouverne- | ment, leur

Commerce, leur Coûtume, leur | Religion, & leur maniere de faire la Guerre. | L'intérêt des François & des Anglois dans le Com- | merce qu'ils font avec ces Nations, l'avantage | que l'Angleterre peut retirer dans ce Païs, | étant en Guerre avec la France. | Le tout enrichi de Cartes & de Figures. | Tome Premier. | [Small ornament] |

A La Haye, | Chez les Freres L Honoré, Marchands Libraires. | M. DCCXV. |

Collation. — 12mo; title, verso blank; "A sa Majesté Frederic IV," pp. (3); "Preface," pp. (5); "Table des Lettres du I. tome," pp. (8); "Voyages" or text, pp. 1–266; "Explication de quelques Termes," pp. 267–280. Pp. 130, 141, and 274 are misprinted 180, 411, and 174, respectively, and the paging of 131 is broken. Title-page printed entirely in black.

Plates.—Frontispiece and opposite pp. 14, 34, 47, 72, 85, 98, 116, 141, 155, 174, 225, and 242; a small "Carte generale du Canada en petit point" opp. p. 9, and a folded "Carte que les Gnacsitares ont Dessiné, etc., opp. p. 136.

Signatures. — A—M in twelves, N in six (the last leaf blank). Sig. M₆ is misprinted H₆.

Copies. - BN, HC, LU.

1715 - FRENCH - VOL. 2.

Memoires | de | l'Amerique | Septentrionale, | ou | la Suite des Voyages | de | Mr le Baron de Lahontan. | Qui contient la Description d'une gran- | de étenduë de Païs de ce Continent, | l'interêt des François & des Anglois, | leurs Commerces, leurs Navigations, | leur Mœurs & les Coûtumes des Sau- | vages, &c. | Avec un petit Dictionnaire de la Langue du Païs. | Le tout enrichi de Cartes & de Figures. | Et augmenté dans se Second Tome de la maniere | dont les Sauvages se régalent. | [Same ornament as vol. 1] |

A La Haye, | Chez les Freres L Honoré, Marchands Libraires. | M. DCCXV. |

Collation. — 12mo; title, verso blank; "Memoires," pp. 1 [i.e. 3]—198; "Petit Dictionnaire de la Langue des Sauvages," pp. 199–222; "Table des Matieres," pp. (18). Pp. 3, 100, 200, and 220 are misprinted 1, 1, 220, and 122, respectively.

Plates. — Opposite pp. 55, 95, 101, 125, 130, 151, 174, 189, 190, and 191; a large folded "Carte generale de Canada," without page location, but opposite the title-page in Harvard copy.

Signatures. — A—K in twelves. Sig. F₃ and K₄ misprinted F₅ and C₃, respectively.

Copies. - BN, HC, LU.

1723 - DUTCH: Extract.

Den Oorspronk en de kracht | der | Vooroordeelen; | klaar vertoont in een brief door J. T. | Als mede | In de zeden, 't geloof, en 't verstant | der Wilden te | Kanada, | getrokken uit de Aantekeningen van | den Baron de | La Hontan. | Waar by gevoegt is | Den lof der hedensdaagsche Eeuw, in | vergelyking met de voorgaande Eeuwen. | Door | J. De Klerk. | [Floral ornament] |

Gedrukt in 't Jaar 1723. |

Collation. — Small 8vo; title, verso blank; "Den oorspronk en de kracht der Vooroordeelen," pp. 3–11; "Een kort Uyttreksel Uyt de Memoires de l'Amerique Septentrionale van Mr. le Baron de Lahontan, Tome Second," pp. 12–26; "Een kort Extract Uyt de beschryvinge van 't Eyland Formosa," pp. 27–29; "Den lof der hedendaagze Eeuw," etc., pp. 29–39; verso of p. 39 blank. No mispaging. Title wholly in black.

Signatures. — A—B in eights, C in four. Copies. — JCB.

1728 - FRENCH - VOL. 1.

Voyages | du Baron | de Lahontan | dans | l'Amerique | Septentrionale, | Qui contiennent une Rélation des différens | Peuples qui y habitent; la nature de leur | Gouvernement; leur Commerce, leurs | Coûtumes, leur Religion, & leur manière | de faire la Guerre: | L'Intérêt des François & des Anglois dans le | Commerce qu'ils font avec ces Nations; l'a- | vantage que l'Angleterre peut retirer de ce | Païs, étant en Guerre avec la France. | Le tout enrichi de Cartes & de Figures. | Tome Premier. | Seconde Edition, revuë, corrigée, & augmentée. | [Cut with two flower vases] |

A Amsterdam, | Chez François l'Honoré, vis-à-vis de la Bourse. | M. DCC. XXVIII. |

Collation. — 12mo; title, verso blank; "Préface," pp. (8); "Table des Lettres du tome premier," pp. (8); "Voiages" or text, pp. 1–398; "Explication de quelques Termes," pp. 399–408. No mispaging. The 1st, 3d, 5th, 6th, 12th to 15th, and 17th lines and place and date of imprint printed in red.

Plates. — Frontispiece and opposite pp. 17, 40, 56, 90, 91, 97, 129, 136, 188, 216, 351, and 358; a small "Carte générale du Canada en petit point" opp. p. 105, and folded "Carte que les Gnacsitares ont Dessine," etc., opp. p. 162.

Signatures. - Title-page, * in eight, A-R in twelves.

Copies. — B (two), BA, BM, BN, C, HC (lacks a map), JCB, LLQ, LP, LU, NL, WHS.

1728 - FRENCH - VOL. 2.

Memoires | de | l'Amerique | Septentrionale, | ou la Suite | des Voyages de Mr. le | Baron de Lahontan: | Qui contiennent la Defcription d'une grande etenduë | de Païs de ce Continent, l'intérêt des François | & des Anglois, leurs Commerces, leurs Naviga- | tions, les

Mœurs & les Coûtumes des Sauvages, | &c. | Avec un petit Dictionaire de la Langue du Païs. | Le tout enrichi de Cartes & de Figures. |
Tome Second. | Second Edition, augmentée de la manière dont les |
Sauvages fe régalent. | [Cut with two flower vases] |

A Amsterdam, | Chez François l'Honoré & Compagnie. | M. DCC. XXVIII. |

Collation. — 12mo; title, verso blank; "Memoires," pp. 1-219; "Dictionaire de la Langue des Sauvages," pp. 220-238. Pp. 161 and 185 are misprinted 151 and 158, respectively. The 1st, 3d, 6th, 7th, 13th, and 15th lines and place and date of imprint printed in red.

Plates. — Opposite pp. 98, 109, 142, 158, plate of "Lac des Outagamis" variously placed (but incorrectly engraved "Tom. 2 Pag. 358"), plate of sun-dance variously placed (but incorrectly engraved "Tom. 2. Pag. 267"), 178, 189, 193, and 209; a folded "Carte generale de Canada" opp. p. 5.

Signatures. — Title-page, A—L in twelves (last three leaves blank), but often found without the final blank leaves.

Copies. — B (two), BA, BM, BN, C, JCB, LLQ, LP, LU, NL (lacks a map), WHS.

1728 — French — Vol. 3.

Suite | du | Voyage | de l'Amerique | ou Dialogues | de Monsieur | le Baron de Lahontan | et d'un | Sauvage, | de l'Amerique. | Contenant une description exacte des mœurs | & des coûtumes de ces Peuples Sauvages. | Avec les Voiages du méme en Portugal & en Dane- | marc dans lesquels on trouve des particularitez | très-curieuses, & qu'on n'avoit point encore re- | marquées. | Le tout enrichi de Cartes & de Figures. | [Small ornament] |

A Amsterdam. | Chez la Veuve de Boeteman. | M. DCC. XXVIII. | Collation. — 12mo; title, verso blank; "Préface," pp. (10); "Avis

de l'Auteur au Lecteur," pp. (2); "Dialogues," pp. 15–128; "Voiages de Portugal et de Danemarc," pp. 129–257, with verso of p. 257 blank. Pp. 84, 206, 207, and 209 are misprinted 48, 106, 107, and 109, respectively. The 1st, 3d, 5th, 7th, 9th, and 17th lines and place and date of imprint printed in red; in the Harvard and Carter-Brown copies the 11th and 12th lines are also printed in red.

Plates. — Opposite pp. 15, 136, 176, and 182; maps of Portugal and Denmark at pp. 129 and 171, respectively. All the plates are marked for "Tom. III."

Signatures. - A-L in twelves (the last three leaves blank).

Copies. — B (two, one of which lacks the maps), BA, BM, BN, C, HC, JCB, LLQ, LP, LU, NL, WHS.

?1731 - FRENCH - Vols. 1 and 2.

Voyages du Baron de Lahontan.

In Charles Leclerc's *Bibliotheca Americana* (Paris: Maisonneuve & Cie, 1867), p. 193, item 825, the following description appears:

825. — Le même ouvrage. Amsterdam, Fr. L'Honoré, 1731, 2 vol. in —12, mar. chocolat, d. s. t.

Vol. i. 4 fnc., 188 pp., 2 fnc., front. gravé, 8 pl. et cartes.—Vol. ii. 2 fnc., 220 pp., 6 pl. et cartes.

I believe no such edition exists, and that the date was mistaken for M. DCC. XXXXI, for the collation agrees with vol. i and vol. ii (called *Suite*) of the 1741 edition. This vagary has misled every bibliographer who has had recourse to Leclerc's title.

? 1731 — French — Vols. 1 and 2.

Nouveaux Voyages * * * dans l'Amerique Septentrionale * * *. La Haye, Chez les Frères l'Honoré. MDCCXXXI. 2 vols., 12mo, pp. (8), 188, (4); (4), 220. 14 Plates and Maps. This title appears in Joseph Sabin's Dictionary of Books relating to America, no. 38640. It is merely a repetition of Leclerc's erroneous title (q. v. preceding title), in which Sabin has rearranged the material of Leclerc and mistaken the "Fr." as "Frères," instead of "François," and changed the place of imprint to the common "La Haye" of the earlier editions by "les Frères l'Honoré." I believe that no such edition exists. This vagary has misled every bibliographer who has had recourse to Sabin for this subject.

1735 - ENGLISH: J. and J. Bonwicke, etc. - Vol. 1.

New | Voyages | to | North-America. | Containing | An Account of the feveral Nations of that vast Con- | tinent; their Customs, Commerce, and Way of Naviga- | tion upon the Lakes and Rivers; the several Attempts of | the English and French to disposses one another; with the | Reasons of the Miscarriage of the former; and the various | Adventures between the French, and the Iroquese Confe- | derates of England, from 1683 to 1694. | A Geographical Description of Canada, and a | Natural History of the Country, with Remarks upon their | Government, and the Interest of the English and French | in their Commerce. | Also a Dialogue between the Author and a General of the | Savages, giving a full View of the Religion and strange Opinions of those People: With an Account of the Author's Retreat | to Portugal and Denmark, and his Remarks on those Courts. | To which is added, | A Dictionary of the Algonkine Language, which is | generally spoke in North-America. | Illustrated with Twenty-Three Maps and Cuts. | Written in French | By the Baron Lahontan, | Lord Lieutenant of the French Colony at Placentia | in Newfoundland, at that Time in England. | Done into English. The Second Edition. In Two Volumes. A great Part of which never Printed in the Original. | Vol. I. |

London: | Printed for J. and J. Bonwicke, R. Wilkin, S. Birt, T. Ward, | E. Wicksteed; and J. Osborn. M, DCC, XXXV. |

Collation. — 8vo; title, verso blank; "To His Grace William Duke of Devonshire," pp. (2); "The Preface," pp. (8); "The Contents," pp. (12); "Some New Voyages," pp. [1]—202; "Memoirs of North-America," pp. 203—274; "A Table explaining some Terms made use of in both Volumes," pp. 275—280. No mispaging.

Plates. — Opposite pp. 26, 43, 55, 65, 75, 89, 106, 160, 184, and 225; small full-page map of Canada opp. the title-page, and two large folded maps, marked A and B, opp. p. 1, as follows: "A General Map of New France Com, call'd Canada," and "A Map drawn upon Stagskins by ye Gnacsitares," etc.

Signatures. — A in eight, a in four, B—S in eights, T in four. Copies. — BA, C.

1735 - ENGLISH: Osborn issue - Vol. 1.

New | Voyages | to | North-America. | Containing | An Account of the feveral Nations of that vast Con- | tinent; their Customs, Commerce, and Way of Naviga- | tion upon the Lakes and Rivers; the feveral Attempts of | the English and French to disposses one another; with the | Reasons of the Miscarriage of the former; and the various | Adventures between the French, and the Iroquese Conse- | derates of England, from 1683 to 1694. | A Geographical Description of Canada, and a | Natural History of the Country, with Remarks upon their | Government, and the Interest of the English and French | in their Commerce. | Also a Dialogue between the Author and a General of the | Savages, giving a full View of the Religion and strange Opi- | nions of those People: With an Account of the Author's Retreat | to Portugal and Denmark, and his Remarks on those Courts. | To which is added, | A Dictionary of the Algonkine Language, which is | gen-

erally spoke in North-America. | Illustrated with Twenty-Three Maps and Cuts. | Written in French | By the Baron Lahontan, | Lord Lieutenant of the French Colony at Placentia | in Newfoundland, at that Time in England. | Done into English. The Second Edition. | In Two Volumes. | A great Part of which never Printed in the Original. | Vol. I. |

London: | Printed for J. Osborn, at the Golden-Ball, in Paternofter-Row. | M, DCC, XXXV. |

Collation. — 8vo; title, verso blank; "To His Grace William," pp. (2); "The Preface," pp. (8); "The Contents," pp. (12); "Some New Voyages to North-America," pp. [1]—202; "Memoirs of North-America," pp. 203—274; "A Table explaining some Terms made use of in both Volumes," pp. 275—280. No mispaging.

Plates. — Opposite pp. 26, 43, 55, 65, 75, 89, 106, 160, and 184; a small map of Canada to face the title-page; two large folded maps to face p. 1 of text, as follows: (A) "A General Map of New France, Com, call'd Canada," and (B) "A Map drawn upon Stag-skins by ye Gnacsitares," etc.; map of Newfoundland opp. p. 225.

Signatures. — A in eight, a in four, B—S in eights, T in four. Copies. — BM, MHS, NL (two, one imperfect).

1735 - ENGLISH: J. Walthoe, etc. - Vol. 2.

New | Voyages | to | North-America. | Giving a full Account of the Customs, | Commerce, Religion, and strange Opinions | of the Savages of that Country. | With | Political Remarks upon the Courts | of Portugal and Denmark, and the Present State of | the Commerce of those Countries. | The Second Edition. | Written | By the Baron Lahontan, Lord-Lieutemant of | the French Colony at Placentia in New- | foundland: Now in England. | Vol. II. |

London: | Printed for J. Walthoe, R. Wilkin, J. and J. Bonwicke, | J. Osborn, S. Birt, T. Ward and E. Wicksteed. 1735. |

Collation. — 8vo; title, verso blank; "A Discourse," pp. 3-91; "A Conference," pp. 92-185; p. [186] blank; "An Appendix," pp. 187-288; "A Short Dictionary," pp. 289-304. No mispaging.

Plates. — Frontispiece, and opposite pp. 5, 29, 36, 59 (two), 80, 82, 84, and 86.

Signatures. — Aa—Tt in eights. Sig. Tt3 is misprinted Tt4.

Copies. — BA (lacks plates), C, MHS, NL (two, one of which lacks last leaf).

1735 - ENGLISH: Brindley issue - Vol. 1.

New | Voyages | to | North-America. | Containing | An Account of the feveral Nations of that vast Con- | tinent; their Customs, Commerce, and Way of Naviga- tion upon the Lakes and Rivers; the feveral Attempts of | the English and French to disposses one another; with the | Reasons of the Miscarriage of the former; and the various | Adventures between the French, and the Iroquese Confe- | derates of England, from 1683 to 1694. | A Geographical Description of Canada, and a Natural History of the Country, with Remarks upon | their Government, and the Interest of the English and | French in their Commerce. Also a Dialogue between the Author and a General of the Savages, giving a full View of the Religion and | strange Opinions of those People: With an Account of | the Author's Retreat to Portugal and Denmark, and his | Remarks on those Courts. | To which is added, A Dictionary of the Algonkine Language, which is | generally spoke in North-America. | Illustrated with Twenty-Three Maps and Cuts. | Written in French | By the Baron Lahontan, | Lord Lieutenant of the French Colony at Placentia | in Newfoundland, at that Time in England. | Done into English. The Second Edition. | In Two Volumes. | A great Part of which never Printed in the Original. | Vol. I. |

London: | Printed for John Brindley, Bookseller, at the King's-Arms | in New-bond-street, Bookbinder to her Majesty, and his | Royal Highness the Prince of Wales; and Charles | Corbett, at Addison's-head, Temple-bar. 1735. |

Collation. — 8vo; title, verso blank; dedication "To His Grace William Duke of Devonshire," pp. (2). "The Preface," pp. (8); "The Contents," pp. (12); "Some New Voyages to North-America," pp. [1]-202; "Memoirs," pp. 203-274; "A Table explaining some Terms made use of in both Volumes," pp. 275-280. No mispaging. The Carter Brown copy, the only one I have examined, has the following plates, etc.:

Plates. — Opposite pp. 26, 43, 65, 75, 89, and 106; a small map of Canada to face the title-page; a map of Newfoundland at p. 225; and two large folded maps to precede p. 1 of the text, as follows: (A) "A General Map of New France Com, call'd Canada," (B) "A Map drawn upon Stag-skins by ye Gnacsitares," etc. The copy examined apparently lacks plates opposite pp. 55, 160, and 184.

Signatures. — A in eight, a in four, B—S in eights, T in four. Copies. — C, JCB.

1735 - ENGLISH: Brindley issue - Vol. 2.

New | Voyages | to | North-America. | Giving a full Account of the Cu- | ftoms, Commerce, Religion, and ftrange | Opinions of the Savages of that Country. | With | Political Remarks upon the Courts | of Portugal and Denmark, and the Present | State of the Commerce of those Countries. | The Second Edition. | Written | By the Baron Lahontan, Lord Lieutenant | of the French Colony at Placentia in New- | foundland: Now in England. | Vol. II. |

London: | Printed for J. Brindley, Bookseller, at the King's | Arms in New-bond-street, Bookbinder to her Ma- | jesty, and his Royal Highness the Prince of Wales; | and C. Corbett, at Addison's-head, Temple-bar. | M D. CC. XXXV. |

Collation. — 8vo; title, verso blank; "A Discourse," pp. 3-91; "A Conference or Dialogue," pp. 92-185; p. [186] blank; "An Appendix," pp. 187-288; "A Short Dictionary," pp. 289-304. No mispaging.

Plates. — Opposite pp. 5, 29, 36, 59 (two), 80, 82, 84, and 86, perhaps also a plate on healing sick and burying the dead at p. 51 (not found in the Carter Brown copy), and a frontispiece of an Indian in an oval.

Signatures. — Aa—Tt in eights. Copies. — C, JCB.

1739 - DUTCH - VOL. 1.

Reizen | van den Baron | van La Hontan | in het | Noordelyk | Amerika, | Vervattende een Verhaal van verscheide Volke- | ren die het bewoonen; den aart hunner Re- | geering, hun Koophandel, hun Ge- | woontens, hun Godsdienst, en | hun wys van Oorloogen. | Neevens het Belang der Franschen en der Engel- | schen in hun Koophandel met die Volkeren; en | 't voordeel dat Engeland, met Vrankryk in | Oorlog zynde, van dat Land kan trekken. | Alles met verscheide Aanteekeningen vermeer- | dert en opgeheldert, en met Kaarten en | Plaaten verciert. | Eerste Deel. | Vertaalt door | Gerard Westerwyk. | [Ornament] |

In's Gravenhage, | By Isaac Beauregard. 1739. |

Collation. — 8vo; title, verso blank; "Voorbericht van den Vertaaler," pp. (3); "Korte Inhouden," pp. (7); "Reizen," pp. [1]-280, an insert map-key of four pages at this location, and 281-582. Pp. 58,

59, 62, 298, 305, and 445 are mispaged 59, 60, 64, 498, 30, and 447 respectively; there are no pp. 191 and 192. The 1st, 3d, 6th, 12th to 15th and 21st lines and place of imprint printed in red.

Plates. — Opposite pp. 1, 65, 190 (plate marked 192), 297, 398, 488, and 544; a large folded "Carte que les Gnacsitares ont dessiné," etc., between pp. 280 and 281.

Signatures. — * in six, A—Nn in eights, Oo in two, with an insert of two leaves between S₃ and S₄.

Copies - C, JCB, NL, WHS.

1739 - DUTCH - Vol. 2.

Gedenkschriften | van het | Noordelyk | Amerika, | of het vervolg der | Reizen van den | Baron van La Hontan. | Vervattende de Beschryving van een groote | streek Land van dat Weerelddeel; het Belang | der Franschen en der Engelschen in 't zelve; | hun Koophandel, hun Schipvaart, en de | Zeeden en Gewoontens der Wil- | den, &c. Alles met Aanteekeningen | vermeerdert en opgeheldert. | Neevens de Zaamenspraaken van den Schryver met | een Wilden, en een Woordenboek | van de Taal dier Volkeren. | Met Kaarten en Plaaten Verciert. | Tweede Deel. | Vertaalt door | Gerard Westerwyk. | [Ornament] |

In's Gravenhage, | By Isaac Beauregard, 1739. |

Collation. — 8vo; title, verso blank; "Gedenkschriften," pp. [1]—358; half-title: "Saamenspraaken | van den | Schryver dezer Reizen | met | Adario | een Wilden van Aanzien," etc., on p. [359]; p. [360] blank; text of same, pp. [362]—523; "Woordenboek van de Taal der Wilden," pp. 524—552. Pp. 91, 327, and 427 are misprinted 19, 227, and 527, respectively. The 1st, 4th, 7th, 15th to 17th, and 21st lines and place of imprint printed in red.

Plates.— Opposite pp. 178, 190, 239, 273, 297, 352, 357, 358 (long narrow cut not numbered), and 390; a "Carte generale de Canada" opp. p. 5 (marked on plate "Tom: 2. P: 1"), which has three pages of text to accompany it—the whole intended to be bound between pp. 4 and 5 of the text.

Signatures. — Title, A—Ll in eights, Mm in four, with two insert leaves between A₂ and A₃.

Copies. - C, JCB, NL, WHS.

1741 - FRENCH - VOL. 1.

Voyages | du Baron | de Lahontan | dans | l'Amerique | Septentrionale, | Qui contiennent une Relation des diffé- | rens Peuples qui y habitent; la nature | de leur Gouvernement; leur Commer- | ce, leurs Coûtumes, leur Religion, & | leur maniére de faire la Guerre: | L'Intérêt des François & des Anglois dans le | Commerce qu'ils font avec ces Nations, l'a- | vantage que l'Angleterre peut retirer de ce | Païs, étant en Guerre avec la France. | Le tout enrichi de Cartes & de Figures. | Tome Pemier [sic] | Seconde Edition, revûë, corrigée, & augmentée. | [Ornament] |

A Amsterdam, | Chez François L'Honoré, vis-à-vis de la Bourse. | M. DCC. XXXXI. |

Collation. — 12mo; title, verso blank; "Préface," pp. (8); "Voyages" or text, pp. 1–188; "Table des Lettres," pp. (4). P. 82 is mispaged 28. The 1st, 3d, 5th, 6th, 12th to 15th, and 17th lines and place and date of imprint printed in red.

Plates. — Opposite pp. 14, 25, 38, 56, 87, 97, 129, and 156, and frontispiece of an Indian in an oval; a small "Carte general du Canada en petit point" opp. p. 10.

Signatures. - Title-page, * in four, A-H in twelves.

Copies. - BE, C, JCB, WHS.

1741 - FRENCH - Vol. 2 (called Vol. 3).

Memoires | de | l'Amerique | Septentrionale, | ou la Suite | des Voyages de Mr le | Baron de Lahontan: | Qui contiennent la Defeription d'une grande | étenduë de Païs de ce Continent, l'intérêt des | François & des Anglois, leurs Commerces, | leurs Navigations, les Mœurs & les Coûtu | tumes [sic] des Sauvages, &c. | Avec un petit Dictionaire de la langue du Païs. | Le tout enrichi de Cartes & de Figures. | Tome Troisieme. | Seconde Edition, augmentée de la manière dont | les Sauvages fe régalent. | [Cut, a double cornucopia] |

A Amsterdam, | Chez François l'Honoré & Compagnie. | M. DCC.

Collation. — 12mo; title, verso blank; "Memoires," pp. 1–218; "Dictionnaire de la Langue des Sauvages," pp. 219–237, with verso of p. 237 blank. No mispaging. The 1st, 3d, 6th 7th, 13th, and 15th lines and place and date of imprint printed in red.

Plates. — Opposite pp. 51, 103, 110, 137, 142, 166, 191, 208, 209, and 210; a large folded "Carte generale de Canada" opp. p. 1.

Signatures. — Title, A—K in twelves (the last leaf blank). Copies. — BE, C, HC, JCB, WHS.

1741 - FRENCH - Vol. 3 (called Vol. 2).

Suite | des Voyages | du Baron | de Lahontan | dans | l'Amerique | Septentrionale, | Qui contiennent une Relation des diffé- | rens Peuples qui y habitent; la nature | de leur Gouvernement; leur Commer- | ce leurs Coûtumes, leur Religion, & | leur maniére de faire la Guerre: L'Intérêt des François & des Anglois dans le | Commerce qu'ils font avec ces Nations, l'a- | vantage que l'Angleterre peut retirer de ce | Païs, étant en Guerre avec la France. | Le tout enrichi de Cartes & de Figures. | Tome Second. | Seconde Edition, revûë, corrigée, & augmentée. | [Ornament] |

A Amsterdam, | Chez François l'Honoré, vis-à-vis de la Bourse. | M. DCC. XXXXI. |

Collation. — 12mo; title, verso blank; "Table des Lettres du Tome Second," pp. (4); "Suite," pp. 1-210; "Explication de quelques Termes," pp. 211-220. No mispaging. The 2d, 4th, 6th, 7th, 13th to 16th, and 18th lines and place and date of imprint printed in red.

Plates. — Opposite pp. 23, 38, 172, and 175; a "Carte que les Gnacsitares ont Dessiné," etc. opp. p. 1.

Signatures. — Title and two leaves, A—I in twelves, K in two Copies. — BE, C, JCB, WHS.

1757 - FRENCH: Extract.

Voiage du Baron de la Hontan sur la Riviere Longue.

The above marginal title belongs to a short extract in the original quarto edition of Histoire Général des Voiages, ou Nouvelle Collection de toutes les Relations de Voiages, edited by Antoine François Prevost d'Exiles. It is found in vol. xiv (Paris: Chez Didot, 1757), pp. 719-729.

This French collection of voyages was also issued in duodecimo—
Paris: Chez Didot, 1749-1789, 80 vols. of text; in quarto—A La
Haye: Chez Pierre De Hondt, 1747-1780, 25 vols. It appeared in
Dutch—In's Gravenhage: By Pieter de Hondt, 1747-1767, 21 vols.,
quarto; in German—Leipzig: Arkstee und Merkus, 1747-1774, 21
vols., quarto; and in Spanish—En Madrid: En la Imprenta de Don
Juan Antonio Lozano, 1763-1791, 28 vols., quarto.

1758 - GERMAN: Extract.

Reise des Barons de la Hontan auf dem langen Flusse.

This is the heading of an extract in vol. 16 of the "Allgemeine Historie | der Reisen zu Wasser und Lande; | oder | Sammlung | aller | Reisebeschreibungen, | [etc.] Leipzig, bey Arkstee und Merkus.

1758. '' This is the German translation of Prevost's collection, q. v. under 1757. The German editor was Johann Joachim Schwabe. Lahontan begins the fourth "Abschnitt" of the twelfth chapter, on p. 694. Described from a copy in BA.

1812 - ENGLISH: Abridgment.

Travels in Canada; | by the Baron Lahontan. |

Such is the heading of this abridgment in John Pinkerton's "A General Collection of the best and most interesting Voyages and Travels in all Parts of the World; * * * Volume the thirteenth. * * * London: Printed for Longman, Hurst, Rees, Orme, and Brown, Paternoster-Row; and Cadell and Davies, in the Strand. 1812." A foot-note shows that the English edition (London, 1735) was used as the source of the text. It extends from pp. 254-373. Good illustrations are included as follows: "Coffer of Perotte," opp. p. 266; double plate, "On the River St. Lawrence" and "Characteristic Scenery of the Hudson River," opp. p. 271; "Falls of Niagara," which is "Engraved by G. Cooke, from an Original Drawing," opp. p. 296.

1831 — ITALIAN — VOLS. 1 AND 2.

Viaggi | del | Barone di Lahontan | nell'America Settentrionale | Tradotti dal Francese | dal già Capitano Italiano | A. F. | Volume Primo [Secondo] |

Milano | Per G. Truffi e Comp. | 1831 |

Collation. — 2 vols.; small 8vo; Vol. 1: Half-title: "Viaggi | del | Barone di Lahontan," verso blank; title, verso blank; "Viaggi" or text (Letters I–XV), pp. [5]—215; "Indice," on verso of p. 215. No plates or maps.

Signatures. — Two unmarked signatures in eights, 2-12 in eights, 13 in four.

Vol. 2: Half-title, verso blank; title, verso blank; text (Letters XVI-XXV), pp. [5]-201; "Indice," p. 202. No plates or maps.

Signatures. — [1] in four, 2-12 in eights, 13 in four, 13* in six (last leaf blank).

Printed paper covers, with cut of a globe on a stand; that of vol. 2 is dated "M. DCCC. XXXII." This is a translation of the first volume of the French work, or series of twenty-five letters. The only copy I have seen is in the Library of Congress.

1900 - FRENCH.


Un Outre-Mer | au xviie Siècle | Voyages au Canada | Du Baron de La Hontan | publiés | Avec une Introduction et des Notes | par | M. François de Nion | [Printers' mark] |


Paris | Librairie Plon | Plon-Nourrit et Cie, Imprimeurs-Editeurs | Rue Garancière, 8 | 1900 | Tous droits réservés |

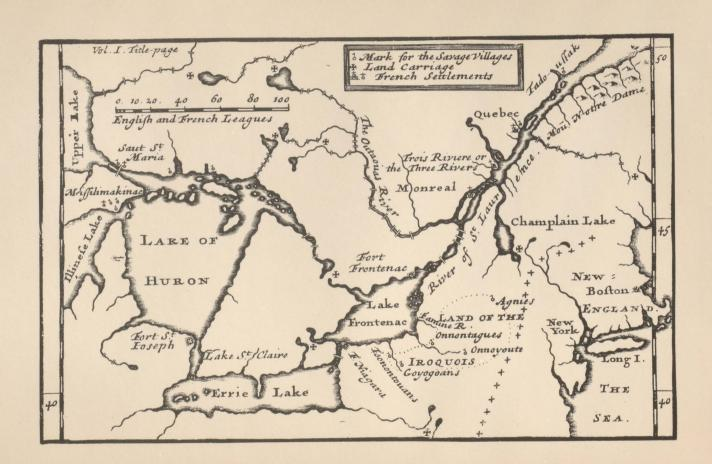
Collation. — 8vo; cover-title, verso blank; half-title, with list of works by the same editor, etc., on verso; title, verso blank; "Introduction," pp. [v]-xix; one blank page; text pp. [1]-331; p. [332] blank; "Table des Matières," pp. [333]-338; colophon, with verso blank; list of publications by the same publishing house, on last cover, with recto blank. No mispaging.

Signatures. — Cover-title, half-title, title, a in eight, 1—21 in eights, 22 in two, last cover. This work is arranged under twenty-five letters. It is not a full reprint of Lahontan, but presents parts of his work, with interpretations in the narrative. There are no maps or plates, and the editorial notes are sparse.

Described from a copy in NL.







VOYAGES

North-America.

CONTAINING

An Account of the several Nations of that vast Continent; their Customs, Commerce, and Way of Navigation upon the Lakes and Rivers; the several Attempts of the English and French to disposses one another; with the Reasons of the Miscarriage of the former; and the various Adventures between the French, and the Iroquese Confederates of England, from 1682 to 1694.

A Geographical Description of Canada, and a Natural History of the Country, with Remarks upon their Government, and the Interest of the English

and French in their Commerce.

Also a Dialogue between the Author and a General of the Savages, giving a full View of the Religion and strange Opinions of those People: With an Account of the Authors Retreat to Portugal and Denmark, and his Remarks on those Courts.

To which is added,
A Dictionary of the Algonkine Language, which is generally
spoke in North-America.

Illustrated with Twenty Three Mapps and Cutts.

Written in French


By the Baron LAHONTAN, Lord Lievtenant of the French Colony at Placentia in Newfoundland, now in England.

Done into English.

In Two VOLUMES.

A great part of which never Printed in the Original.

LONDON: Printed for H. Benwicke in St. Paul's Church-yald; T. Goodwin, M. Wotton, B. Tooke, in Fleetstreet; and S. Manship in Cornhil, 1703.



To His Grace

WILLIAM

Duke of Devonshire,

Lord Steward of Her Majesties Household, Lord Lieutenant of the County of Derby, Chief Justice in Eyre of all Her Majesties Forrests, Chases, Parks, &c. Trent-North; One of the Lords of Her Majesties Most Honourable Privy Council, and Knight of the Most Honourable Order of the Garter.¹

My Lord,

SINCE I had the Honour to present the King of Denmark with the first part of this Book, I presume to make a Present of the Latter to your Grace.² In making the first Dedication, I had no other inducement, than a due regard to

¹ Unlike Hennepin, Lahontan did not present his book directly to the ruler of England, but chose rather as patron one of the great Whig lords, who was distinguished for his taste in art and letters, and was a critic of some note. William Cavendish, duke of Devonshire, had been active in politics since the reign of Charles II. A private quarrel, as well as public wrongs, had estranged him from James II; he was one of the chief supporters of the Revolution of 1688, and high in favor at the courts both of William III and of Anne. Next to the English ruler, Lahontan could have applied to no more popular or more powerful patron.—ED.

² Frederick IV, one of the best-known princes of his day, was also a savant and connoisseur. He had received Lahontan at his court, and protected him in need. Lahontan refers here to the first edition, rather than the "first part" of his book—the edition which appeared at the Hague (in French) early in 1703.—Ep.

the benefits I receiv'd from His Majesties favour; and the same Motive with reference to your Grace, has prompted me to make this acknowledgment of the undeserved Favours you kindly vouchsaf'd me.

I did not dare to launch out into the praise of His Danish Majesty, who has a just Title to all forts of Encomiums; by reason that the little French I had, has been forgot among a sort of People, that take Panegyricks to be Affronts. 'Tis with the same view, My Lord, that I decline the pleasure of publishing those distinguishing Qualities, that place Your Lordship at the Head of the Most Accomplish'd Grandees of the World, and the Most Zealous Patriots of their Country.

I am with all Gratitude and Veneration, My Lord,

Your Grace's,

Most Humble, and Most

Obedient Servant.

Lahontan.

THE

PREFACE.

Having of France's favour, before the Declaration of this War; I was so far from thinking to put these Letters, and Memoirs, to the Press; that I design'd to have committed 'em to the slames, if that Monarch had done me the honour of reinstating me in my former Places, with the good leave of Messieurs de Pontchartrain,* the Father and the Son?

'Twas with that view that I neglected France, and the other Secto put 'em in such a dress as might now retary of State: Both of be wish'd for, for the satisfaction of the 'em vastly rich.

Reader that gives himself the trouble to peruse 'em.

¹ The reference is to the War of the Spanish Succession (in America, called Queen Anne's War), which began in 1703 between France and Spain on the one hand, and England, Austria, and Holland on the other, involving in its course most European powers. It was terminated by the treaty of Utrecht (1713).—ED.

² After the able ministers who served during the vigor of his reign, those chosen by Louis XIV during his old age were mediocre in talent. The two Counts of Pontchartrain belonged to this latter class. Louis Phelypeaux the elder was born in 1643, and early entered the public service; in 1689 he became comptroller-general of finance, and the following year minister of the marine, with charge of colonial affairs. His son Jérome (born in 1674) became secretary of state in 1693, and upon his father's promotion to the chancellorship (1699), succeeded to the latter's offices. Thus during the latter years of Louis XIV the Pontchartrains were the most powerful ministers of the court. Both lost their offices upon the demise of the king (1715), the elder dying in 1727, the younger in 1717.—Ed.

Between the fifteenth and fixteenth year of my Age I went to Canada, and there took care to keep up a constant Correspondence by Letters with an old Relation, who had required of me a Narrative of the Occurrences of that Country, upon the account of the yearly assistance be gave me. 'Tis these very Letters that make the greatest part of the first Volum. They contain an account of all that pass'd between the English, the French, the Iroquese, and the other Savage Nations, from the year 1683, to 1694. Together with a great many curious Remarks, that may be of use to those who have any knowledge of the English or French Colonies.

The whole is writ with a great deal of Fidelity; for I represent things just as they are. I neither flatter nor spare any Person whatsoever; I attribute to the *Iroquese, * Call'd by the English the glory they have purchased on several

occasions, tho' at the same time I hate

in New-York, Mahak.

that Rascally People, as much as Horns and Law-Suits. Notwithstanding the Veneration I have for the Clergy, I impute to them all the mischief the Iroquese have done to the French Colonies, in the course of a War that had never been undertaken, if it had not been for the Counsels of these pious Church-Men.

The Reader is desir'd to take notice that the Towns of New-York, are known to the French by their old Names only, and for that reason I was oblig'd to make use of the same in my Letters, as well as my Mapps. They give the name of New-York to all that Country, that reaches from the Source of its River to the Mouth, that is, to the Island, upon which there stands a City call'd in the time of the Dutch Manathe, and now by the English, New-York.

In like manner the Plantation of Albany, that lies towards the head of the River, is call'd by the French, Orange.

Farther; I would not have the Reader to take it amiss, that the thoughts of the Savages are set forth in an European Dress. The occasion of that choice proceeded from the Relation I Corresponded with; for that honest Gentleman ridiculed the Metaphorical Harangue of the * Grangula; and intreated * See Letter 7th.

a Language that was so stuff'd with Fittions and Savage Hyperboles. 'Tis for this reason that all the Discourses and Arguments of those Nations, are here accommodated to the European Style and way of Speaking; for having comply'd with my Friend's Request, I contented my self in keeping only a Copy of the Letters I writ to him, during my Pilgrimage in the Country of these naked Philosophers.

'Twill not be improper to acquaint the Reader by the bye, that those who know my faults, do as little justice to these People, as they do to me, in alledging I am a Savage my self, and that that makes me speak so favourably of my Fellow-Savages. These Observators do me a great deal of Honour, as long as they do not explain themselves, so as to make me directly of the same Character with that which is tack'd to the word Savage by the Europeans in their way of thinking: For in saying only that I am of the same temper with the Savages, they give me without design, the Character of the honestess Man in the World. 'Tis an uncontested truth, that the Nations which are not debauch'd by the Neighbourhood of the Europeans, are strangers to the Measures of Meum and Tuum, and to all Laws, Judges, and Priests. This can't be call'd in question, since

all Travellers that have visited those Countries, vouch for its truth; and a great many of different Professions, have given the World repeated assurances that 'tis so. Now this being granted, we ought not to scruple to believe, that these are such wise and reasonable People. I take it, a Man must be quite blind, who do's not see that the property of Goods (I do not speak of the ingrossing of Women) is the only Source of all the Disorders that perplex the European Societies. Upon that Consideration 'twill be easie to perceive, that I have not spoke wide in describing that Wisdom and Acuteness which shines through the Words and Actions of these poor Americans. If all the World had access to the Books of Voyages, that are found in some well stock'd Libraries, they would find in above a hundred Descriptions of Canada, an infinity of Discourses and Arguments offer'd by the Savages, which are incomparably stronger, and more nervous than those I've inserted in my Memoirs.

As for such as doubt of the Instinct and wonderful capacity of Beavers, they need only to cast their Eyes upon the Great Map of America, drawn by the Sieur de Fer, and grav'd at Paris in the year 1698. Where they will meet with several surprising things, relating to these Animals.

While my Book was a Printing in Holland; I was in England; and as foon as it appear'd, several English Gentlemen of a distinguishing Merit, who understand the French as well as their Mother Tongue, gave me to know, that they would be glad to see a more

¹ Nicolas de Fer (1646-1720) was a well-known cartographer of his time, bearing the title of royal geographer of Belgium (1701-16). His maps were more noted for the adornment of their borders, and their picturesque appearance, than for accuracy. Lahontan doubtless refers to engravings of beavers which ornament the margin of the chart here cited. — ED.

ample Relation of the Manners and Customs of the People of that Continent, whom we call by the name of Savages. This oblig'd me to communicate to these Gentlemen, the substance of the several Conferences I had in that Country with a certain Huron, whom the French call Rat. While I flay'd at that American's Village, I imploy'd my time very agreeably in making a careful Collection of all his Arguments and Opinions; and as soon as I return'd from my Voyage upon the Lakes of Canada, I shew'd my Manuscript to Count Frontenac, who was so pleas'd with it, that he took the pains to affift me in digesting the Dialogues, and bringing them into the order they now appear in1: For before that, they were abrupt Conferences without Connexion. Upon the Solicitation of these English Gentlemen, I've put these Dialogues into the hands of the Person who translated my Letters and Memoirs: And if it had not been for their pressing Instances, they had never seen the light; for there are but few in the World that will judge impartially, and without prepossession, of some things contain'd in 'em.

I have likewise intrusted the same Translator with some Remarks that I made in Portugal, and Denmark, when I sled thither from Newfound-Land. There the Reader will meet with a description of Lisbon and Copenhagen, and of the capital City of Arragon.

To the Transslation of my first Volume, I have added an exact Map of Newfound-Land, which was not in the Original. I have likewise corrected almost all the Cuts of the Holland Impression, for

¹ Frontenac's responsibility for the famous dialogue between Lahontan and the Huron has been much discussed. Without doubt, the governor of Canada permitted himself liberties in religious thought, and enjoyed Lahontan's clever flings against the Jesuits; but it can hardly be held that all the sentiments expressed by the traveller accorded with his own. — Ed.

the Dutch Gravers had murder'd 'em, by not understanding their Explications, which were all in French. They have grav'd Women for Men, and Men for Women; naked Persons for those that are cloath'd, and è Contra. As for the Maps, the Reader will find 'em very exact; And I have taken care to have the Tracts of my Voyages more nicely delineated, than in the Original.

I understand by Letters from Paris, that the two Messieurs de Pontchartrain indeavour by all means to be reveng'd upon me for the affront they say I have given 'em in publishing some triffling Stories in my Book, that ought to have been conceal'd. I am likewife inform'd, that I have reason to be apprehensive of the Resentment of several Ecclesiasticks, who pretend I have insulted God in censuring their Conduct. But fince I expected nothing less than the furious Resentment both of the one and the other, when I put this Book to the Press; I had time enough to arm myself from top to toe, in order to make head against'em. 'Tis my comfort, that I have writ nothing but what I make good by Authentick proofs; besides, that I could not bave said less of 'em than I have done; for if I had not tied my self up to the direct thread of my Discourse, I could have made Digressin which the Conduct both of the one and the other, would bave appear'd to be prejudicial to the repose of the Society, and the publick Good. I had provocation enough to have treated 'em in that manner; but my Letters being address'd to an old Bigotted Relation of mine, who fed upon Devotion, and dreaded the influence of the Court; be still befeech'd me to write nothing to him that might difoblige the Clergy or the Courtiers, for fear of the intercepting of my Letters. However, I have advice from Paris, that some Pedants are set at work to lash me in writing; and so I must prepare to stand

the brunt of a shower of affronts, that will be pour'd upon me in a few days. But 'tis no matter; I am so good a Conjurer, that I can ward off any storm from the side of Paris. I laugh at their Threats; and since I can't make use of my Sword, I'll wage War with my Pen.

This I only mention by the bye, in this my Preface to the Reader, whom I pray the Heavens to Crown with Prosperity, in preserving bim from baving any business to adjust with most of the Ministers of State, and Priests; for let them be never so faulty, they'll still be said to be in the right, till such time as Anarchy be introduc'd amongst us, as well as the Americans, among whom the forryest fellow thinks bimself a better Man, than a Chancellor of France. These People are happy in being screen'd from the tricks and shifts of Ministers, who are always Masters where-ever they come. I envy the state of a poor Savage, who tramples upon Laws, and pays Homage to no Scepter. I wish I could spend the rest of my Life in his Hutt, and so be no longer expos'd to the chagrin of bending the knee to a set of Men, that sacrifice the publick good to their private interest, and are born to plague bonest Men. The two Ministers of State I have to do with, have been solicited in vain, by the Duchess of Lude, Cardinal Bouillon, Count Guiscar, Mr. de Quiros, and Count d' Avaux1: Nothing could prevail, tho' all that is laid to my charge, consists only in not bearing the affronts of a Governour, whom they protect; at a time when a hundred other Officers, who

¹ These patrons who spoke on behalf of Lahontan were among the eminent personages of the court of Louis XIV. The Count de Lude was grand master of artillery, his wife a friend of Madame de Frontenac. Cardinal Bouillon was the younger son of the great Turenne, a prominent supporter of Fenelon; at this time he was in a sort of honorable exile in Holland, as was likewise Count Guiscard, a diplomat and

live under the imputation of Crimes, infinitely greater than mine, are excus'd for three Months absence from Court. Now the Reason is, that they give less quarter to those who have the missortune to displease the two Messieurs de Ponchartrain. than to such as ast contrary to the King's Orders.

But after all my Misfortunes, I have this to solace me, that I injoy in England a fort of Liberty, that is not met with elsewhere: For one may justly say, that of all the Countries inhabited by civilis'd People, this alone affords the greatest perfection of Liberty. Nay, I do not except the liberty of the Mind, for I am convinc'd, that the English maintain it with a great deal of tenderness: So true it is, that all degrees of Slavery are abborr'd by this People, who shew their Wisdom in the precautions they take to prevent their sinking into a fatal Servitude.

politician of some fame. Don Francesco Bernardo de Quiros was Spanish ambassador at the Hague; and Count d'Avaux had long been French minister at the same court, retiring upon William III's invasion of England (1688), and again upon the outbreak of the War of Spanish Succession (1703). It was he who accompanied James II (1689) to Ireland, as representative of Louis XIV.—ED.

¹ Lahontan here refers to his disagreement with Brouillan, governor of Newfoundland, and his own departure thence without leave.—ED.

THE

CONTENTS.

VOL. I.

[Original pagination retained.]

LETTER I.

Dated at Quebec Nov. 8. 1683.

CONTAINING a Description of the Passage from France to Canada; with some Remarks upon the Coasts, Channels, &c. and the variation of the Needle.

p. 1.

LETTER II.

Dated at the Canton of Beauprè May 2. 1684.

Containing a Description of the Plantations of Canada, and the manner in which they were first form'd: As also an Account of the Transportation of Whores from France to that Country; together with a view of its Climate and Soil.

p. 7.

LETTER. III.

Dated at Quebec May 15. 1684.

Containing an ample Description of the City of Quebec, and of the Island of St. Laurence.

p. 11.

LETTER. IV.

Dated at Monreal June 14. 1684.

Containing a brief Description of the Habitations of the Savages in the Neighbourhood of Quebec; of the River of St. Laurence, as far up as Monreal; of a curious way of fishing Eels; and of the Cities of Trois Rivieres, and Monreal: Together with an account of the Conduct of the Forrest-Rangers or Pedlers. p. 16.

LETTER. V.

Dated at Monreal June 18. 1684.

In which is contain'd a short account of the Iroquese, with a view of the War and Peace they made with the French, and of the means by which it was brought about.

p. 22.

LETTER. VI.

Dated at Monreal June 20. 1684.

Being an ample Description of the Canows made of Birch Bark, in which the Canadans perform all their Voyages; with an Account of the manner in which they are made and manag'd. p. 26.

LETTER. VII.

Dated at Monreal Novemb. 2. 1684.

Describing the River of St. Laurence, from Monreal to the first great Lake of Canada, with the Water-falls, Catarasts, and Navigation of that River: As also Fort Frontenac, and the advantages that accrue from it. Together with a Circumstan-

tial account of the Expedition of Mr. de la Barre, the Governour General, against the Iroquese; the Speeches he made, the Replies he receiv'd, and the final Accommodation of the difference.

p. 29.

LETTER. VIII.

Dated at Monreal June 28. 1685.

Representing the Fortifications of Monreal, and the indiscreet zeal of the Priests, who are Lords of that Town: With a Description of Chambli, and of the Commerce of the Savages upon the great Lakes.

P. 45.

LETTER. IX.

Dated at Boucherville Oct. 2. 1685.

Being an Account of the Commerce and Trade of Monreal: Of the Arrival of the Marquis of Denonville with some Troops; and of the recalling of Mr. de la Barre. With a curious Description of certain Licenses for trading in Beaver-Skins in the remote Countries.

p. 51.

LETTER. X.

Dated at Boucherville July 8. 1686.

Relating the Arrival of Mr. de Champigni, in the room of Mr. de Meules, who is recall'd to France; the arrival of the Troops that came along with him, the curiosity of the Rackets, and the way of hunting Elks; with a Description of that Animal.

P. 55.

LETTER. XI.

Dated at Boucherville May 28. 1687.

Being a curious Description of the Hunting of divers Animals. p. 60.

LETTER. XII.

Dated at St. Helens over against Monreal June 8. 1687.

The Chevalier de Vaudreuil arrives in Canada with some Troops.

Both the Regular Troops and the Militia are posted at St.

Helens, in a readiness to march against the Iroquese. p. 68.

LETTER. XIII.

Dated at Niagara Aug. 2. 1687.

Representing the unfavourable Issue of the Campaign, made in the Iroquese Country; the discovery of an Ambuscade, and the issuing of Orders for the Author to march with a Detachment to the great Lakes.

p. 70.

LETTER. XIV.

Dated at Missilmakinac May 26. 1688.

The Author leaves Nagara, and has an Incounter with the Iroquese at the end of the Land-Carriage. The after-part of his Voyage. A Description of the Country. He arrives at Fort St. Joseph in the Mouth of the Lake of Hurons. A Detachment of the Hurons arrive at the same place. After an Ingagement, they set out for Missilimakinac. A strange Adventure of Mr. de la Salle's Brother. Missilimakinac describ'd. p. 80.

LETTER. XV.

Dated at Missilimakinac Sept. 18. 1688.

Describing the Fall call'd Saut St. Marie, where the Author perswades the Inhabitants to joyn the Outaouas, and march against the Iroquese. And containing an account of the Occurrences of the Voyage between that Place and Missilimakinac. p. 92.

LETTER. XVI.

Dated at Missilimakinac May 28. 1689.

Containing an Account of the Author's Departure from, and Return to, Missilimakinac. A Description of the Bay of Puants, and its Villages. An ample Description of the Beavers, follow'd by the Journal of a remarkable Voyage upon the Long River, and a Map of the adjacent Country.

p. 104.

LETTER. XVII.

Dated at Quebec Sep. 28. 1689.

The Author sets out from Missilimakinac to the Colony, and describes the Country, Rivers, and Passes that he saw by the way. The Iroquese make a fatal incursion into the Island of Monreal: Fort Frontenac is abandon'd; Count Frontenac is sent to Canada, and the Marquis of Denonville is recall'd. p. 142.

LETTER. XVIII.

Dated at Quebec Nov. 15. 1689.

Giving an Account of Mr. de Frontenac's Arrival, his Reception, his Voyage to Monreal, and the repairing of Fort Frontenac.

p. 151.

LETTER. XIX.

Dated at Monreal October 2. 1690.

Relating the Attempts upon New-England and New-York; a fatal Embassy sent by the French to the Iroquese, and an ill-concerted Enterprise of the English and the Iroquese, in marching by Land to attack the French Colony.

p. 155.

LETTER. XX.

Dated at Rochel January 12. 1691.

Being a Relation of a second and very important Expedition of the English by Sea; in which is contain'd a Letter written by the English Admiral to Count Frontenac, with the Governour's Verbal Answer. As also an account of the Author's departure for France.

p. 159.

LETTER. XXI.

Dated at Rochel July 26. 1691.

Containing a Description of the Courts or Offices of the Ministers of State, and a view of some Services that are ill rewarded at Court.

p. 166.

LETTER. XXII.

Dated at Quebec Nov. 10. 1691.

Which contains an account of the Author's departure from Rochel to Quebec, of his Voyage to the mouth of the River St. Laurence, of a Rencounter with an English Ship which he fought; of the stranding of his Ship; of his failing thro' the River St. Laurence; of the news he receiv'd that a party of the English and Iroquese, had defeated a Body of the French Troops. p. 171.

LETTER. XXIII.

Dated at Nants Octob. 25. 1692.

Containing an Account of the taking of some English Vessels, of defeating a Party of the Iroquese, of an Iroquese burnt alive at Quebec; of another Party of these Barbarians, who having surpris'd some Coureurs de Bois, were afterwards surpris'd themselves. Of the Project of an Enterprize propos'd by Mr. Frontenac to the Author. Of the Author's departure in a Frigat for France, and his stopping at Placentia, which was then attack'd by the English Fleet that came to take that Post from us. How the English fail'd in their Design, and the Author pursu'd his Voyage.

p. 175.

LETTER. XXIV.

Dated at Nants May 10. 1693.

Containing an Account of Mr. Frontenac's Project, which was rejected at Court, and the reason why it was rejected. The King gives the Author the Lieutenancy of Newfound Land, &c. together with the Independent Company.

p. 187.

LETTER. XXV.

Dated at Viana in Portugal Jan. 31. 1694.

The Author's departure from France to Placentia. A Fleet of 30 English Ships came to seize upon that place; but is disappointed, and Sheers off. The reason why the English have bad success in all their Enterprises beyond Sea. The Author's Adventure with the Governour of Placentia. His departure for Portugal. An Engagement with a Flushing Privateer. p. 193.

Memoirs of North-America.

Containing a Geographical Description of that vast Contin	ent,	; the
Customs and Commerce of the Inhabitants, &c.	p.	203.
A short Description of Canada.	p.	205.
A List of the Savage Nations of Canada.	p.	230.
A List of the Animals of Canada.	p.	232.
A Description of fuch Animals or Beasts as are not mention'd		
in the Letters.	p.	233.
A List of the Fowl or Birds of Canada.	p.	237.
A Description of such Birds as are not accounted for in the		
Letters.	p.	239.
A Description of the Insects of Canada.	p.	242.
The Names of the Fish of Canada.	p.	243.
A Description of the Fish that are not mention'd in the Letters	p.	244.
The Trees and Fruits of Canada.	p.	247.
A Description of the above-mention'd Trees.	p.	248.
A General view of the Commerce of Canada.	p.	254.
The Commodities truck'd to and again between the French		
and the Savages.	p.	257.
An Account of the Government of Canada in General.	p.	260.
A Discourse of the Interest of the French and English in		
North-America.	p.	260.
A Table Explaining some uncommon Terms.	p.	276.

The Contents of the Second Volume.

A Discourse of the Habit, Houses, Complexion and Tempe	rament
of the Savages of North-America. P. 1.	Vol. 2.
A short view of the Humours and Customs of the Savages.	p. 7.
The Belief of the Savages, and the Obstacles of their Conversion.	p. 19.
The way of Worship us'd by the Savages.	p. 29.
An Account of the Amours and Marriages of the Savages.	p. 34.
A View of the Diseases and Remedies of the Savages.	p. 45.
The Diversions of Hunting and Shooting usual among the	1.13.
Savages.	p. 55.
The Military Art of the Savages.	p. 71.
A View of the Heraldy and the Coats of Arms of the Savages.	p. 84.
An Explication of the Savage Hieroglyphicks.	p. 86.
, a zamos os jej princiso.	P. 00.

A Conference or Dialogue between the Author and Adario, a noted Man among the Savages.

Containing a Circumstantial view of the Customs and Humours of that People.

p. 90.

An APPENDIX, Containing fome New Voyages to Portugal and Denmark; after the Author's Retirement from Canada.

LETTER. I.

Dated at Lisbon April 20. 1694.

Containing a Description of Viana, Porto a Porto, Aveiro, Coimbra, Lisbon; together with a View of the Court of Portugal; and an Account of the Government, Laws, Customs, and Humours of the Portuguese.

p. 185.

LETTER. II.

Dated at Travemunde 1694.

Containing an Account of the Author's Voyage from Lisbon to Garnsey; his Adventure with an English Man of War, and an English Privateer: A Description of Rotterdam and Amsterdam; the Author's Voyage to Hamburgh; the Dimensions of a Flemish Sloop; a Description of the City of Hamburg; the Author's Journey from thence to Lubeck, and a Description of that City.

p. 211.

LETTER. III.

Dated at Copenhagen Sept. 12. 1694.

Containing a Description of the Port and City of Copenhagen, a view of the Danish Court, and of the Humours, Customs, Commerce, Forces, &c. of the Danes.

p. 226.

LETTER. IV.

Dated at Paris Decemb. 29. 1694.

Containing a Journal of the Author's Travels from Copenhagen to Paris.

p. 244.

LETTER. V.

Dated at Erleich July 4. 1694.

Giving a view of the Superstition and Ignorance of the People of Bearn; their addictedness to the notions of Witchcraft, Apparitions, &c. And the Author's Arguments against that Delusion.

p. 255.

LETTER. VI.

Dated at Huesia July 11. 1695.

Containing an Account of the Author's escape and journey to Spain; bis being taken up for a Huguenot, and the Ignorance and Bigotry of the Curates and People of Bearn in France. p. 268.


LETTER. VII.

Dated at Saragoza Octob. 8. 1695.

Containing a Description of Saragoza; a View of the Government of Arragon, and an Account of the Customs of the People. p. 274.

A short Dictionary of the Language of the Savages.

p. 287.



Some New

VOYAGES

TO

North-America.

TOME I.

LETTER I.

Dated at the Port of Quebec, Nov. 8. 1683.

Containing a Description of the Passage from France to Canada; with some Remarks upon the Coasts, Channels, &c. and the Variation of the Needle.

SIR,

I AM furpris'd to find that a Voyage to the New World is fo formidable to those who are oblig'd to undertake it; for I solemnly protest that 'tis far from being what the World commonly takes it for. 'Tis true, the Passage is in some measure long; but then the hopes of viewing an unknown Country, attones for the tediousness of the Voyage. When we broke ground from Rochel, I acquainted you with the Reasons that mov'd Mr. le Fevre de la Barre, Governor General of Canada,

to fend the Sieur Mahu, a Canadese, to France1; and at the same time gave you to know, that he [2] had resolv'd upon the utter destruction of the Iroquese, who are a very Warlike and Savage People.2 These Barbarians befriend the English, upon the account of the Succours they receive from 'em; but they are enemies to us, upon the apprehension of being destroy'd by us some time or other. The General I spoke of but now, expected that the King would send him seven or eight hundred Men; but when we set out from Rochel the season was so far advanc'd, that our three Companies of Marines were reckon'd a sufficient Venture.

¹ Le Fêbre de la Barre was in 1682 appointed governor of New France, to supersede Frontenac. He was an officer of experience, having seen service in the West Indies, been governor of Cayenne (1664-66), and defeated an English fleet and recovered Antigua, Montserrat, and Nevis for the French. In early life he had been a lawyer and government official in France. Upon his arrival in the colony (1682), he determined upon war with the Iroquois, and dispatched to the king urgent requests for regular troops, of whom the colony was bereft. In the spring of 1683, the Iroquois again harassed the colony, and the governor impressed a small vessel lying at Quebec to send news thereof to France. This would appear to have been the ship of one Jean Paul Meheu, seigneur of a fief of La Rivière Maheu. Some years previous, a Canadian of the same name is noted as bearing letters to France. - Thwaites, Jesuit Relations (Cleveland, 1896-1901), xlvi, p. 179. When this urgent request reached the court, the king determined to at once send to New France three companies of soldiers. See Collection de Manuscrits relatifs à la Nouvelle France (Quebec, 1883), i, p. 310. The transport was named the "Tempest," commanded by Sieur Pingo. It departed from La Rochelle Aug. 29, 1683; among the officers was Lahontan, this being his first venture across seas. - ED.

² The Iroquois had long been the scourge of Canada; taking advantage of their strategic position between the English and Dutch of New York and the French of the St. Lawrence, they were attempting to control the fur-trade of the interior in the interest of the English, bringing disaster upon the colony of New France. They made war upon the Indian allies of the French on the Upper Lakes, and had recently (1680-82) inflicted a heavy blow upon the Illinois, among whom La Salle was endeavoring to found a colony.—ED.

I met with nothing in our Passage that was disagreeable, abating for a Storm that alarm'd us for some days, upon the precipice of the bank of Newfound-Land, where the Waves fwell prodigiously, even when the Winds are low. In that Storm our Frigat receiv'd some rude shocks from the Sea; but in regard that fuch accidents are usual in that Voyage, they made no impression upon the old season'd Sailors. As for my part, I could not pretend to that pitch of indifference; for having never made fuch a Voyage before, I was fo alarm'd in feeing the Waves mount up to the Clouds, that I made more vows to Neptune, than the brave Idomenæus did in his return from the Wars of Troy. After we made the bank, the Waves funk, and the Wind dwindled, and the Sea became so smooth and easie, that we could not work our Ship. You can scarce imagine what quantities of Cod-fish were catch'd there by our Seamen, in the space of a quarter of an hour; for though we had thirty two fathom Water, yet the Hook was no fooner at the bottom, than the Fish was catch'd; so that they had nothing to do but to throw in, and take up without interruption: But after all, such is the misfortune of this Fishery, that it do's not fucceed but upon certain banks, which are commonly past over without stopping. However, as we were plentifully [3] entertain'd at the cost of these Fishes, so such of 'em as continued in the Sea, made sufficient reprisals upon the Corps of a Captain, and of feveral Soldiers, who dy'd of the Scurvy, and were thrown over-board three or four days after.

In the mean time the Wind veering to the West-North-West, we were oblig'd to lye bye for five or six days; but after

that it chop'd to the North, and so we happily made Cape Rase, tho' indeed our Pilots were at a loss to know where we were, by reason that they could not take the Latitude for ten or twelve days before.1 You may eafily imagine, that 'was with great joy that we heard one of our Sailors call from the Top-Mast, Land, Land, just as St. Paul did when he approach'd to Maltha, Γην ὀρῶ, γην ὀρῶ: For you must know that when the Pilots reckon they approach to Land, they use the precaution of fending up Sailors to the Top-Maft, in order to some discovery; and these Sailors are reliev'd every two hours till Night comes, at which time they furl their Sails if the Land is not yet descry'd: So that in the Night-time they scarce make any way. From this it appears how important it is to know the Coast, before you approach to it; nay, the Pasfengers put fuch a value upon the discovery, that they present the first discoverer with some Pistoles. In the mean time, you'll be pleas'd to observe, that the Needle of the Compass, which naturally points to the North, turns upon the bank of Newfound-Land, twenty three Degrees towards the North-West; that is, it points there a degree nearer to the West, than North-North-West. This remark we made by our Compass of Variation.

We descry'd the Cape about Noon; and in order to confirm the Discovery, stood in upon it with all sails aloft. At

¹ The name Race, applied to the southeastern extremity of Newfoundland, is first met under the form "Cap Rogo," on a map of about the year 1500. The name seems to have been given from the French word "ras," bare or flat. See Harrisse, Découverte et Evolution cartographique de Terre-Neuve (Paris, 1900), p. 43.—Ed.

last, being assur'd that 'twas the Promontory we look'd for, an universal joy was [4] spread throughout the Ship, and the fate of the wretches that we had thrown over-board, was quite forgot. Then the Sailors fet about the Christening of those who had never made the Voyage before, and indeed they had done it sooner, if it had not been for the death of our abovemention'd Companions. The Christening I speak of, is an impertinent Ceremony, practis'd by Sea-faring Men, whose humours are as strange and extravagant, as the Element it self, upon which they foolishly trust themselves. By vertue of a Custom of old standing, they profane the Sacrament of Baptism in an unaccountable manner. Upon that occasion, the old Sailors being blacken'd all over, and difguis'd with Rags and Ropes, force the greener fort that have never pass'd some certain degrees of Latitude before, to fall down on their Knees, and to fwear upon a Book of Sea Charts, that upon all occasions they will practise upon others, the same Ceremony that is then made use of towards them. After the administring of this ridiculous Oath, they throw fifty Buckets full of Water upon their Head, Belly, and Thighs, and indeed all over their Body, without any regard to times or feafons. This piece of folly is chiefly practis'd under the Æquator, under the Tropicks, under the Polar Circles, upon the bank of Newfound-Land; and in the Streights of Gibraltar, the Sund, and the Dardanelloes. As for Persons of Note or Character, they are exempted from the Ceremony, at the expence of five or fix bottles of Brandy for the Ships Crew.

Three or four days after the performance of this Solemnity, we discover'd Cape Raye, and so made up to St. Laurence Bay, in the Mouth of which we were becalm'd for a little while; and during that Calm, we had a clearer and pleasanter day, than any we had seen in the Passage. It look'd as if that day had been vouchsas'd us by way of recompence [5] for the Rains, Foggs, and high Winds, that we incounter'd by the way. There we saw an Engagement between a Whale and a

* Espadon, a Fish between 10 and 15 Foot long, being four Foot in circumference, and having in its Snout a fort of Saw which is four Foot long, four Inches broad, and six Lines thick.

* Sword-Fish, at the distance of a Gunshot from our Frigat. We were perfectly charm'd when we saw the Sword-Fish jump out of the water in order to dart its Spear into the Body of the Whale, when oblig'd to take breath. This entertaining show lasted at least

two hours, fometimes to the Starboard, and fometimes to the Larboard of the Ship. The Sailors, among whom Superstition prevails as much as among the Egyptians, took this for a prefage of some mighty Storm; but the Prophecy ended in two or three days of contrary Winds, during which time we travers'd between the Island of Newfound-Land, and that of Cape Breton. Two days after we came in fight of the Island of Fowls, by the help of a North-East Wind; which drove us from the Mouth of St. Laurence Bay, to the Isle of Anticosti, upon the bank of which, we thought to have been cast

¹ Cape Ray is at the southwestern extremity of Newfoundland; the name first appeared on a map of 1600. Harrisse, op. cit., p. 285.—ED.

away, by nearing it too much. In the Mouth of that River we fell into a fecond calm, which was follow'd by a contrary Wind, that oblig'd us to lye bye for some days. At last we made Tadoussac, by gradual approaches, and there came to an Anchor.¹

This River is four Leagues broad where we then rode, and twenty two at its Mouth; but it contracts it felf gradually, as it approaches to its fource. Two days after, the Wind standing East, we weigh'd Anchor; and being favor'd by the Tyde, got safe through the Channel of the Red Island, in which the Currents are apt to turn a Vessel on one side, as well as at the Island of Coudres, which lies some Leagues higher.² But upon the Coast of the last [6] Island, we had certainly struck upon the Rocks, if we had not drop'd an Anchor. Had the Ship been cast away at that place, we might easily have sav'd our

¹ The Island of Fowls is probably the group still known as Bird Rocks, in St. Lawrence Gulf, north of Magdalen Islands.

Anticosti is a large island one hundred and forty miles long by about twentyseven in average breadth. It lies in the mouth of St. Lawrence River, and three years before this voyage of Lahontan had been granted as a seigniory of Louis Jolliet, the Mississippi explorer.

Tadoussac, at the entrance of Saguenay River, is one of the oldest towns in Canada, having been founded before Quebec. It was the favorite resort of the Montagnais Indians, and the centre of a thriving fur-trade and fishery. The Récollects said mass here as early as 1617; and here the hostile English fleet, under Admiral Sir David Kirk, anchored in July, 1628. The Jesuits began a mission at Tadoussac before 1642, and one of their early churches (built 1647-50) is still to be seen.—ED.

² Red Island is that now known as Isle Rouge, in the St. Lawrence opposite Tadoussac. It was early noted for its seal fishing. See Jesuit Relations, xxxii, p. 93.

Isle aux Coudres was so designated for the hazelnut bushes with which it abounded, and appears to have been so named by Cartier. The early voyagers speak of the number of elk to be found on this island. — ED.

felves: But it prov'd so, that we were more affraid than hurt. Next Morning we weighed with a fresh gale from the East, and the next day after came to an Anchor over against Cape Tourmente, where we had not above two Leagues over, tho' at the same time 'tis a dangerous place to those who are unacquainted with the Channel.¹ From thence we had but seven Leagues sailing to the Port of Quebec, where we now ride at Anchor. In our Passage from the red Island to this place, we saw such floats of Ice, and so much Snow upon the Land, that we were upon the point of turning back for France, tho' we were not then above thirty Leagues off our desired Port. We were affraid of being stop'd by the Ice, and so lost; but thank God we 'scap'd.

We have receiv'd advice, that the Governor has mark'd out Quarters for our Troops in some Villages or Cantons adjacent to this City; so that I am oblig'd to prepare to go ashore, and therefore must make an end of this Letter. I cannot as yet give you any account of the Country, excepting that 'tis already mortally cold. As to the River, I mean to give you a more ample description of it, when I come to know it better. We are informed that Mr. de la Salle is just return'd from his Travels, which he undertook upon the discovery of a great River that falls into the Gulf of Mexico; and that he

¹ Cape Tourmente is a lofty promontory on the St. Lawrence, about twenty miles below Quebec, towering nineteen hundred feet above the meadows (Beaupré) at its base. It was so named by Champlain (1608), who noted that "however little wind may blow the sea there is as if it were high tide. At this place the water begins to be fresh." — ED.

imbarques to morrow for France.¹ He is perfectly well acquainted with Canada, and for that reason you ought to visit him, if you go to Paris this Winter. I am,

SIR,

Yours, &c.

¹Réné Robert Cavelier, Sieur de la Salle, had just returned from his successful journey into the interior, where he had explored the Mississippi and in Illinois founded the colony of St. Louis. Frontenac, his patron, had been replaced, and the new governor gave a ready ear to La Salle's detractors. The fortunes of the explorer were desperate, and he was about to embark for France to seek redress at court. This was his farewell to Canada, his final voyage being made to the Gulf of Mexico, upon whose waters he was assassinated (March 18, 1687).—ED.

LETTER II.

Dated at the Canton of Beaupre, May 2. 1684.

Containing a Description of the Plantations of Canada, and the manner in which they were first form'd: As also an account of the Transportation of Whores from France to that Country; together with a view of its Climate and Soil.

SIR,

A S foon as we landed last year, Mr. de la Barre lodg'd our three Companies in some Cantons or Quarters in the Neighbourhood of Quebec. The Planters call these places Cotes, which in France signifies no more than the Sea-Coast; tho' in this Country where the names of Town and Village are unknown, that word is made use of to express a Seignory or Manour, the Houses of which lie at the distance of two or three hundred Paces one from another, and are seated on the brink of the River of St. Laurence.² In earnest, Sir, the Boors of those

¹ The three companies were quartered at villages in the vicinity of Quebec. It fell'to Lahontan's lot to pass the winter in the seigniory of Beaupré, which stretched for six leagues along the river and embraced more than the present county of Montmorency. Beaupré was early settled, and as a Jesuit seigniory received much attention. At this time it was considered the most orderly and thrifty settlement in the colony.—ED.

² Feudalism was established in New France by the act of Richelieu, in his grant to the Company of One Hundred Associates (1627). Seigniorial tenure was not abolished in Lower Canada (Province of Quebec) until 1854. On the influence of this system see Parkman, Old Regime in Canada (Boston, 1874), chap. xv; Weir, Administration of the Old Regime in Canada (Montreal, 1896-97).—ED.

Manors live with more ease and conveniency, than an infinity of the Gentlemen in *France*. I am out indeed in calling 'em Boors, for that name is as little known here as in *Spain*; whether it be that they pay no Taxes, and injoy the liberty of Hunting and Fishing; or that the easiness of their Life, puts

'em upon a level with the Nobility. The poorest of them have four † Arpents of Ground in front, and thirty or forty in depth: The whole Country being a continued Forrest of losty Trees, the stumps

† An Arpent is a spot of ground containing 100 Perches square, each of which is eighteen Foot long.

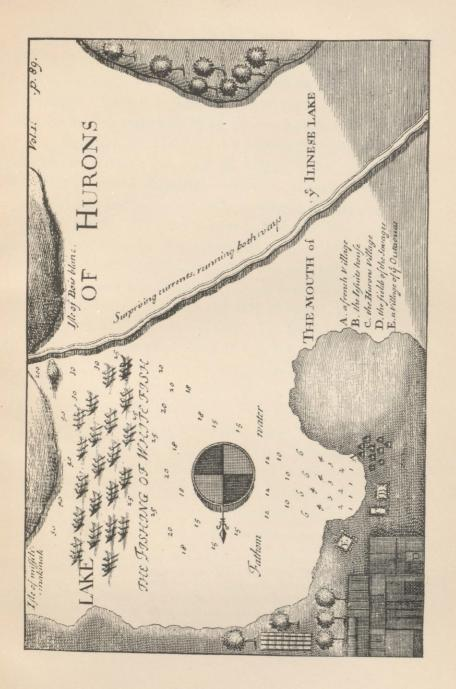
[8] of which must be grub'd up, before they can make use of a Plough. 'Tis true, this is a troublesom and chargeable task at first; but in a short time after they make up their Losses; for when the Virgin ground is capable of receiving Seed, it yields an increase to the rate of an hundred fold. Corn is there sown in May, and reap'd about the middle of September. Instead of threshing the Sheafs in the Field, they convey 'em to Barns, where they lie till the coldest season of the Winter, at which time the Grain is more easily disengag'd from the Ear. In this Country they likewise sow Pease, which are much esteem'd in France. All forts of Grain are very cheap here, as well as Butchers Meat and Fowl. The price of Wood is almost nothing, in comparison with the charge of its carriage, which after all is very inconsiderable.


Most of the Inhabitants are a free fort of People that remov'd hither from *France*, and brought with 'em but little Money to set up withal: The rest are those who were Soldiers about thirty or forty years ago, at which time the Regiment

of Carignan was broke, and they exchang'd a Military Post, for the Trade of Agriculture. Neither the one nor the other pay'd any thing for the grounds they posses, no more than the Officers of these Troops, who mark'd out to themselves, certain portions of unmanur'd and woody Lands; for this vast Continent is nothing else than one continued Forrest. The Governours General allow'd the Officers three or four Leagues of ground in front, with as much depth as they pleas'd; and at the same time the Officers gave the Soldiers as much ground as they pleas'd, upon the condition of the payment of a Crown per Arpent, by way of Fief.

After the reform of these Troops, several Ships were sent hither from France, with a Cargoe of Women of an ordinary Reputation, under the direction [9] of some old stale Nuns, who rang'd 'em in three Classes. The Vestal Virgins were heap'd up, (if I may so speak) one above another, in three different Apartments, where the Bridegrooms singled out their Brides, just as a Butcher do's an Ewe from amongst a Flock of Sheep. In these three Seraglio's, there was such variety and change of Diet, as could satisfie the most whimsical Appetites; for here was some big some little, some fair some brown, some fat and some meagre. In fine, there was such Accommodation,

¹ Lahontan's chronology is quite inaccurate; scarcely twenty years had passed since the regiment of Carignan-Salières, the first regular troops in New France, was ordered to America. This command had seen service in France and against the Turks. Coming to Canada in 1665, the soldiers were effectively employed against the Iroquois. A few years later several companies were disbanded, and urged to become colonists. Rewards in money and land were given those who married and settled in the province, and the descendants of these soldiers were among the most able and prominent citizens of the colony. See Sulte, "Le Regiment de Carignan," in Canadian Royal Society *Proceedings*, 2d series, viii, pp. 25-95.—ED.





that every one might be fitted to his Mind: And indeed the Market had fuch a run, that in fifteen days time, they were all dispos'd of. I am told, that the fattest went off best, upon the apprehension that these being less active, would keep truer to their Ingagements, and hold out better against the nipping cold of the Winter: But after all, a great many of the He-Adventurers found themselves mistaken in their measures. However, let that be as it will, it affords a very curious Remark; namely, That in some parts of the World, to which the vicious European Women are transported, the Mob of those Countries do's feriously believe, that their Sins are so defac'd by the ridiculous Christening, I took notice of before, that they are look'd upon ever after as Ladies of Vertue, of Honour, and of an untarnish'd conduct of Life. The Sparks that wanted to be married, made their Addresses to the above-mention'd Governesses, to whom they were oblig'd to give an account of their Goods and Estates, before they were allow'd to make their choice in the three Seraglio's. After the choice was determin'd, the Marriage was concluded upon the spot, in the presence of a Priest, and a publick Notary; and the next day the Governor-General bestow'd upon the married Couple, a Bull, a Cow, a Hog, a Sow, a Cock, a Hen, two Barrels of falt Meat, and eleven Crowns; together with [10] a certain Coat of Arms call'd by the Greeks || κέρατα.1

¹ This slanderous and apparently malicious account of the mothers of the Canadian population has brought much obloquy upon our author. For a refutation from contemporary documents, see Parkman, Old Regime, pp. 221-230; Roy, "Le Baron de Lahontan," Can. Roy. Soc. Proc., 1894, sec. 1, pp. 150-162; Sulte, "Pretendues Origines des Canadiens français," in Id., 1885, sec. 1, pp. 13-26.—ED.

The Officers having a nicer taste than the Soldiers, made their Application to the Daughters of the ancient Gentlemen of the Country, or those of the richer fort of Inhabitants; for you know that Canada has been posses'd by the French above an

hundred years.

In this Country every one lives in a good and a well furnish'd House; and most of the Houses are of Wood, and two Stories high. Their Chimnies are very large, by reason of the prodigious Fires they make to guard themselves from the Cold, which is there beyond all measure, from the Month of December, to that of April. During that space of time, the River is always frozen over, notwithstanding the slowing and ebbing of the Sea; and the Snow upon the ground, is three or four foot deep; which is very strange in a Country that lies in the Latitude of forty feven Degrees, and fome odd Minutes. Most People impute the extraordinary Snow to the number of Mountains, with which this vast Continent is replenish'd. Whatever is in that matter, I must take notice of one thing, that feems very strange, namely, that the Summer days are longer here than at Paris. The Weather is then fo clear and ferene, that in three Weeks time you shall not see a Cloud in the Horizon. I hope to go to Quebec with the first opportunity; for I have orders to be in a readiness to imbarque within fifteen days for Monreal, which is the City of this Country, that lies farthest up towards the Head of the River.

I am,
SIR,
Yours, &c.

[II] LETTER III.

Dated at Quebec May 15. 1684.

Containing an ample Description of the City of Quebec, and of the Island of Orleans.

SIR,

BEFORE I set out for Monreal, I had the curiosity to view the Island of Orleans, which is seven Leagues in length, and three in breadth: It extends from over against Cape Tourmente, to within a League and a half of Quebec, at which place the River divides it self into two branches. The Ships sail through the South Channel; for the North Channel is so soul with Shelves and Rocks, that the small Boats can only pass that way. The Island belongs to a General Farmer of France, who would make out of it a thousand Crowns of yearly Rent, if himself had the management of it. 'Tis surrounded with Plantations, that produce all sorts of Grain.

Quebec is the Metropolitan of New-France, being almost a League in Circumference; It lies in the Latitude of 47 Degrees, and 12 Minutes. The Longitude of this place is uncer-

¹The island of Orleans, which lies in the St. Lawrence near Quebec, is twenty-one miles long by about five in width. It was named by Cartier (1535) Isle of Bacchus, but subsequently given its present appellation by the same explorer. This island was granted as a fief in 1636. At the time of Lahontan it was a fief-noble in the possession of the family of Berthelot. See Bois, L'Isle d'Orleans (Quebec, 1895).—ED.

tain, as well as that of several other Countries, with the leave of the Geographers, that reckon you up 1200 Leagues from Rochel to Quebec, without taking the pains to measure the Course: However, I am sure that it lies but at too great a distance from France, for the Ships that are bound hither; For their passage commonly lasts for two Months and a half, whereas the homeward bound Ships may in 30 or 40 days sailing, easily make the Belle Isle, which is the surest [12] and most usual Land, that a Ship makes upon a long Voyage. The reason of this difference, is, that the Winds are Easterly for 100 days of the year, and Westerly for 260.

Quebec is divided into the upper and the lower City. The Merchants live in the latter, for the conveniency of the Harbor; upon which they have built very fine Houses, three Story high, of a fort of Stone that's as hard as Marble. The upper or high City is full as populous, and as well adorn'd as the lower. Both Cities are commanded by a Castle, that stands upon the highest Ground. This Castle is the Residence of the Governours, and affords them not only convenient Apartments, but the noblest and most extensive Prospect in the World. Quebec wants two essential things, namely, a Key and Fortifications; though both the one and the other might be easily made, considering the conveniency of Stones lying upon the spot.² 'Tis incompass'd with several Springs, of the

¹ The true latitude of Quebec is 46° 49' north; the longitude, 71° 13' west of Greenwich.—ED.

² Champlain began the fortifications of Quebec by the founding of Fort St. Louis on the citadel rock. This building was replaced in stone by his successor Montmagny, who also laid the foundations for the first Chateau St. Louis, which w-s

best fresh Water in the World, which the Inhabitants draw out of Wells; for they are so ignorant of the Hydrostaticks, that not one of 'em knows how to convey the Water to certain Basins, in order to raise either flat or spouting Fountains. Those who live on the River side, in the lower City, are not half fo much pinch'd with the Cold, as the Inhabitants of the upper; befides that the former have a peculiar conveniency of transporting in Boats, Corn, Wood, and other Necessaries, to the very Doors of their Houses: But as the latter are more exposs'd to the injuries of the Cold, so they injoy the benefit and pleasure of a cooler Summer. The way which leads from the one City to the other is pretty broad, and adorn'd with Houses on each fide; only 'tis a little steep. Quebec stands upon a very uneven Ground; and its Houses are not uniform.1 The Intendant lives in a [13] bottom, at some small distance from the fide of a little River, which by joyning the River of St. Laurence, coops up the City in a right Angle. His House is the Palace in which the Soveraign Council affembles four times a Week2; and on one fide of which, we fee great Magazines

demolished in 1694 to make way for the finer structure which Frontenac constructed during his last years. See Gagnon, Le Fort et le Chateau St. Louis (Quebec, 1895). Quebec's walls were not built until the latter years of Frontenac; again, in 1720, Chassegros de Léry made great improvements in the circumvallation, and enlarged the area contained therein. Repairs and improvements were maintained throughout the French régime. See Doughty and Dionne, Quebec under Two Flags (Quebec, 1903), pp. 101-145.—ED.

¹ For a plan of Quebec at this period, see that of J. B. Franquelin (1683), in Sulte, *Histoire des Canadiens français*, ii, p. 32; and another of 1700 in the same work, p. 49.—ED.

² The sovereign council was established by the king upon the retrocession of the colony by the Company of New France (1663). It was first composed of the governor,

of Ammunition and Provisions. There are fix Churches in the High City: The Cathedral confists of a Bishop, and twelve Prebendaries, who live in common in the Chapter-House, the Magnificence and Architecture of which is truly wonderful. These poor Priests are a very good fort of People; they content themselves with bare Necessaries, and meddle with nothing but the Affairs of the Church, where the Service is perform'd after the Roman way. The second Church is that of the Jesuits, which stands in the Center of the City; and is a fair, stately, and well lighted Edifice. The great Altar of the Jesuits

bishop, and five appointed councillors. Later, the intendant was added to the council, and the number gradually increased to twelve. Its functions were mainly judicial, but it likewise took cognizance of civil and financial affairs. Its records have been published.

At first the council met in the ante-room of the governor's palace, but upon the complaint of the intendant the ministry ordered the purchase of the site of a brewery formerly erected by Talon upon St. Charles River. Here the intendant's palace was begun. This was burned in 1713, being rebuilt upon a scale of splendor. The site is once more occupied by a brewery. — ED.

1 The cathedral of Notre Dame, now called the "Basilica," was long the only parish church of Quebec. Begun in 1647, the first mass was said therein three years later; it was consecrated by Bishop Laval in 1666. In the early eighteenth century its size was found inadequate, and it was rebuilt after the plans of the chief engineer of New France, Chaussegros de Léry (1747-48). The building suffered much during the English siege (1759), all the wooden parts being burned. Repairs were instituted in 1769-71, since when only minor changes have been made. The chapter house, or Seminary, which had been begun in 1678, was considered one of the finest buildings in the country. See Têtu, Histoire du palais episcopal de Quebec (Quebec, 1896). The Seminary priests officiated as secular parish curés. Lahontan's enconiums are the more remarkable, that his sympathies were seldom with ecclesiastics. It appears that the altar and its columns was a superfluous invention upon his part. The Jesuit historian Charlevoix, writing of this church in 1720 (Journal Historique, letter iii), indicates that there was no such ornament, and indulgently remarks: "One would voluntarily pardon that author [Lahontan] if he disfigured the truth only to give ,uster to churches." - Ep.

Church, is adorn'd with four great Cylindrical Columns of one Stone; The Stone being a fort of Canada Porphyry, and black as Jet, without either Spots or Veins. These Fathers have very convenient and large Apartments, beautify'd with pleafant Gardens, and feveral rows of Trees, which are fo thick and bushy, that in Summer one might take their Walks for an Ice-House: And indeed we may say without stretching, that there is Ice not far from 'em, for the good Fathers are never without a referve in two or three places, for the cooling of their Drink. Their College is so small, that at the best they have scarce fifty Scholars at a time.1 The third Church is that of the Recollects, who, through the intercession of Count Frontenac, obtain'd leave of the King to build a little Chappel (which I call a Church;) notwithstanding the Remonstrances of Mr. de Laval our Bishop, who, in concert with the Jesuits, us'd his utmost Efforts for ten years together to hinder it.2 Before the building [14] of this Chappel, they liv'd in a

¹ The Jesuits came to Canada in 1625, and thereafter played a prominent part in the development of the colony. Their college was founded in 1635, a year before that of Harvard, making it the oldest institution of learning on the North American continent. The church occupied the northeast angle of the college, on the site of the present Jesuit barracks. The city hall now covers the larger portion of the site of the college and its gardens. At the time of Lahontan's visit, the Jesuit church was in size and decoration far superior to the cathedral.—ED.

² François de Montmorency-Laval, first bishop of Canada, was born in 1623 and educated in a Jesuit seminary. Upon the death of his brothers, he became heir of a seigniory in France, but renounced it for the service of the church. In 1658 he was made bishop of Petræa and sent as vicar apostolic to New France. In 1674 Quebec was raised to a bishopric, and Laval made first bishop thereof, a position which he resigned in 1684. Four years later he returned to spend the remainder of his days in Canada, where he died in 1708. He supported the Jesuits, and was opposed to the re-introduction of the Recollects.—Ed.

little Hospital that the Bishop had order'd to be built for 'em; and some of 'em continue there still.¹ The fourth Church is that of the *Urselines*, which has been burn'd down two or three times, and still rebuilt to the Advantage. The fifth is that of the Hospital-Order, who take a particular Care of the Sick, tho' themselves are poor, and but ill lodg'd.²

The Soveraign Council is held at Quebec. It confifts of twelve Counfellors of *Capa y de spada, who *See the Explica- are the supreme Judicature, and decide all tion Table. Causes without Appeal. The Intendant claims a Right of being President to the Council; but in the Justice-Hall the Governour-General places himself so as to face him, the Judges being set on both sides of them; so that one would think they are both Presidents. While Monsieur de Fron-

The Hospitalières came over at the same time as the Ursulines, and founded Hôtel Dieu, a great hospital which still exists on the same site where the corner stone was laid in 1654.—ED.

¹ The Recollects (a branch of the Franciscans) were the first ecclesiastics to enter New France, coming over in 1615. During their first occupation they had a small convent called Notre Dame des Anges, on St. Charles River, where the General Hospital of Quebec is now situated. After the capture of Quebec by the English (1628), the friars were sent back to France; and the order did not return to this field until 1670, when they were sent out as a counterpoise to the Jesuits. Frontenac favored this order, and gave them a concession of land facing the governor's palace, where they built the chapel here mentioned by Lahontan, although some of the brothers were still living at their suburban convent, Notre Dame des Anges. This church of the Recollects was one of the finest in New France, being finished in 1681. Charlevoix said in the next century, that it was "worthy of Versailles." In 1796 it was burned, the site now being occupied by the Anglican cathedral of Quebec; the court house occupies a portion of the convent grounds. — ED.

² The Ursulines were the first order of nuns to come to New France (1639), which they did under the patronage of Madame de la Peltrie. Two years later they began their convent, which still occupies the original site, although the buildings have several times been burned, and recently much enlarged.

tenac was in Canada, he laugh'd at the pretended Precedency of the Intendants; nay he used the Members of that Assembly as roughly as Cromwell did the Parliament of England. At this Court every one pleads his own Cause, for Sollicitors or Barristers never appear there; by which means it comes to pass, that Law-Suits are quickly brought to a Period, without demanding Court Fees or any other Charges from the contending Parties. The Judges, who have but four hundred Livers a Year from the King, have a Dispensation of not wearing the Robe and the Cap. Besides this Tribunal, we have in this Country a Lieutenant-General, both Civil and Military, an Attorney-General, the Great Provost, and a Chief Justice in Eyre.1

The way of travelling in the Winter, whether in Town or Country, is that of Sledges drawn by Horses; who are so insensible of the Cold, that I have seen sifty or sixty of 'em in January and February stand in the Snow up to their Breast, in the [15] midst of a Wood, without ever offering to go near their Owner's House. In the Winter-time they travel from Quebec to Monreal upon the Ice, the River being then frozen over; and upon that occasion these Sledges will run you sifteen Leagues a day. Others have their Sledges drawn by two Mastiss Dogs, but then they are longer by the way. As for their way of travelling in Summer, I shall transmit you an Account of it, when I come to be better inform'd. I am told that the People

¹ One of the chief causes of dissension between Frontenac and the intendant, was the presidency of the supreme council. See Parkman, Frontenac, pp. 47-71. On the officers of justice, see Weir, Administration of Old Regime, pp. 63-67.—Ed.

of this Country will go a thousand Leagues in Canows of Bark; a Description of which you may expect, as soon as I have made use of 'em. The Easterly Winds prevail here commonly in the Spring and Autumn; and the Westerly have the Ascendant in Winter and Summer. Adieu Sir: I must now make an end of my Letter, for my Matter begins to run short. All I can fay, is, that as foon as I am better instructed in what relates to the Commerce, and the Civil and Ecclefiastical Government of the Country, I'll transmit you such exact Memoirs of the same, as shall give you full satisfaction. These you may expect with the first Opportunity; for in all Appearance our Troops will return after the Conclusion of the Campaign that we are now going to make in the Country of the Iroquese, under the Command of Monsieur de la Barre. In seven or eight Days time I mean to imbark for Monreal; and in the mean time am going to make a Progress to the Villages of Scilleri, of Saut de la Chaudiere, and of Lorete, which are inhabited by the Abenakis and the Hurons. These Places are not above three or four Leagues off; fo that I may return with ease next Week. As for the Manners of the People, I cannot pretend to describe 'em so soon; for a just Observation and Knowledge of these things cannot be compass'd without time. I have been this Winter at hunting with thirty or [16] forty young Algonkins, who were well made clever Fellows. My Defign in accompanying them, was, to learn their Language, which is mightily esteem'd in this Country; for all the other Nations for a thousand Leagues round (excepting the Iroquese and the Hurons) understand it perfectly well; nay, all their respective Tongues come as near to this, as the Portuguese does to the Spanish. I have already made my self Master of some Words with a great deal of Facility; and they being mightily pleased in seeing a Stranger study their Tongue take all imaginable pains to instruct me. I am,

SIR,
Yours, &c.

¹ The Algonquian language was the most wide-spread of the Indian dialects of North America, being used by most of the tribes east of the Mississippi and south of Hudson Bay. The Huron-Iroquois stock were aliens in their midst. See Powell, "Linguistic Families of North America," in U. S. Bureau of Ethnology Report, 1885-86.

The Algonkins proper were a tribe whose original home was in the province of Quebec. See Jesuit Relations, index.—ED.

LETTER IV.

Dated at Monreal, June 14. 1684.

Containing a brief Description of the Habitations of the Savages in the Neighbourhood of Quebec; Of the River of St. Lawrence, &c. as far up as Monreal; Of a curious way of fishing Eels; and of the Cities of Trois Rivieres and Monreal: Together with an Account of the Conduct plication Table. of the *Forrest Rangers or Pedlers.

SIR,

BEFORE my Departure from Quebec, I visited the adjacent Villages inhabited by the Savages. The Village of Lorete is peopled by two hundred Families [17] of Hurons, who were converted to Christianity by the Jesuits, though with a great deal of Reluctancy.¹ The Villages of Silleri, and of Saut de la Chaudiere, are compos'd of three hundred Families of Abenakis, who are likewise Christians, and among whom the Jesuits have

The village of Lorette was a mission colony of the Jesuits, founded after the destruction of the Huron mission by the Iroquois (1649). Part of the instructed Hurons sought the fathers at Quebec, and were first established on the Isle of Orleans; later, during the Iroquois war, the remnant was removed to a less-exposed situation, and by 1669 settled at Notre Dame de Foye (now Ste. Foye). A few years later, this colony removed to the village of Lorette (now Ancienne Lorette), and there Lahontan visited them. In 1697, impelled by need of fresh fuel and land, they founded the village of Jeune Lorette, eight miles from Montreal, which became their final home, and where a remnant of the Huron race is still to be found.—ED.

fetled Miffionaries.1 I return'd to Quebec time enough, and imbarqued under the conduct of a Master, that would rather have had a Lading of Goods, than of Soldiers. The North-East Winds wasted us in five or fix days to Trois Rivieres, which is the name of a fmall City, feated at the distance of thirty Leagues from hence. That City derives its name from three Rivers, that spring from one Channel, and after continuing their division for some space re-unite into a joynt Stream, that falls into the River of St. Laurence, about half a quarter of a League below the Town. Had we fail'd all Night, the Tides would have carry'd us thither in two days time; but in regard that the River is full of Rocks and Shelves, we durst not venture upon it in the dark; fo, we came to an Anchor every Night, which did not at all displease me; for in the course of thirty Leagues, (notwithstanding the darkness of the Night) it gave me an opportunity of viewing an infinite number of Habitations on each fide of the River, which are not above a Musket-Shot distant one from another. The Inhabitants that are setled between Quebec and fifteen Leagues higher, diverted me very agreeably with the fishing of Eels. At low

¹The mission colony at Sillery was originally founded for the Algonkins, Montagnais, etc.; but its inhabitants were decimated by disease and the ravages of intoxication, so that the converted Abenaki from Maine, who began coming to Canada about 1680, formed the main body of the colony. The mission was maintained here until 1699, when the land which had been ceded in trust for the Indian converts was retroceded to the Jesuit order.

[&]quot;Le Saut de la Chaudière" was a village on the river of that name, opposite Quebec, where was established about the time Lahontan arrived in Canada, the Abenaki mission of St. François de Sales. In 1700 all the scattered villages were collected in one, which exists till the present time—that of St. François du Lac, in Yamaska County, Quebec.—ED.

water they stretch out Hurdles to the lowest Water-Mark; and that space of ground being then dry by the retreat of the Water, is cover'd over, and shut up by the Hurdles. Between the Hurdles they place at certain distances Instruments call'd Ruches, from the refemblance they bear to a Bee-hive; besides Baskets and little Nets belag'd upon a Pole, which they call Bouteux, and Bouts de Quievres. Then they let all stand in this fashion for three Months in [18] the Spring, and two in the Autumn. Now as often as the Tide comes in, the Eels looking out for shallow places, and making towards the Shoar, croud in among the Hurdles, which hinder 'em afterwards to retire with the Ebb-water; upon that they are forc'd to bury themselves in the abovementioned Ingines, which are sometimes fo over-cram'd, that they break. When 'tis low water, the Inhabitants take out these Eels, which are certainly the biggest, and the longest in the World. They falt them up in Barrels, where they'll keep a whole year without spoiling: And indeed they give an admirable relish in all Sauces; nay, there's nothing that the Council of Quebec desires more, than that this Fishery should be equally plentiful in all years.

Trois Rivieres is a little paltry Town, feated in the Latitude of forty fix Degrees; 'tis not fortified neither with Stone, nor Pales. The River to which it owes its name, takes its rife an hundred Leagues to the North-West, from the greatest ridge of Mountains in the Universe. The Algonkins who are at present an Erratick fort of Savages, and, like the Arabs, have no settled Abode; that People, I say, seldom straggle far from the banks of this River, upon which they have excellent Beaver-

hunting. In former times the Iroquese cut off three fourths of that Nation; but they have not dar'd to renew their Incursions, since the French have Peopled the Countries that lie higher up upon the River of St. Laurence. I call'd Trois Rivieres a little Town, with reference to the paucity of the Inhabitants; though at the same time they are very rich, and live in stately Houses. The King has made it the Residence of a Governor, who would die for Hunger, if he did not trade with the Natives for Beavers, when his small allowance is out: Besides, a Man that would live there, must be of the like temper with a Dog, or at least he must take pleasure in scratching [19] his Skin, for the Flea's are there more numerous than the grains of Sand. I am inform'd, that the Natives of this place make the best Soldiers in the Country.

Three Leagues higher we enter'd St. Peter's Lake, which is fix Leagues long, and had difficulty enough in croffing it; for the frequent Calms oblig'd us to cast Anchor several times. It receives three or four Rivers that abound with Fish; upon the Mouth of which, I descry'd with my Telescope very fine Houses.² Towards the Evening we sail'd out of that Lake

¹ For the history of Trois Rivières, on the St. Lawrence at the mouth of Maurice River, see Sulte, "La Rivière des Trois Rivières," Roy. Soc. Proc., 1901, pp. 97-116.—ED.

² Lake St. Peters was christened Lac d'Angoulême by Cartier; but Champlain crossing it on the day of the saint, changed the name in the latter's honor. It is an enlargement of the St. Lawrence, twenty-five miles long by about nine broad, in the midst of the most fertile region of Lower Canada. It receives several rivers, chief of which are the Du Loup and Maskinonge from the north; the Nicolet, St. Francis, and Yamaska from the south, not including River Richelieu, which enters the St. Lawrence at the upper end of the lake.— ED.

with a fresh Easterly Gale; and though we hoisted up all our Sails, the Current run so strong against us, that 'twas three hours before we could make Sorel, which was two small Leagues off. Sorel is a Canton of sour Leagues in front, in the neighbourhood of which, a certain River conveys the waters of Champlain Lake, to the River of St. Laurence, after having form'd a Water-sall of two Leagues at Chambli. Though we reckon but eight Leagues from Sorel to Monreal, yet we spent three days in sailing between 'em; by reason partly of slack Winds, and partly of the strength of the Currents. In this course we saw nothing but Islands; and both sides of the River all along from Quebec to this place, are so replenish'd with Inhabitants, that one may justly call 'em two continued Villages of sixty Leagues in length.

This place, which goes by the name of Villemarie, or Monreal, lies in the Latitude of forty five Degrees, and some Minutes; being seated in an Island of the same name, which is about five Leagues broad, and sourteen Leagues long. The Directors of the Seminary of St. Sulpitius at Paris, are the Proprietors of the Island, and have the nomination of a Bailiss, and several other Magistrates; nay, in former times they had

¹ Fort Sorel was built by an officer of that name (Pierre de Saurel), in 1665. Three years later he married the daughter of a Canadian seigneur, and in 1672 received a grant of the seigniory of Sorel, where he lived until his death in 1682.—ED.

² Chambly was named for Jacques de Chambly, captain in the Carignan regiment, whom Tracy sent (1665) to build an advance fort against the Iroquois. He received the surounding land as a seigniory in 1672, but the next year was sent to command in Acadia. Later he removed to Grenada, and Chambly passed to his nephew.—ED.

the priviledge of nominating a Governor.1 This little Town lies all open without any Fortification [20] either of Stone or Wood: But its fituation is fo advantageous, notwithstanding that it stands upon an uneven and fandy Ground, that it might eafily be made an impregnable Post. The River of St. Laurence which runs just by the Houses, on one side of this Town, is not Navigable further, by reason of its rapidity; for about half a quarter of a League higher, 'tis full of rapid falls, Eddy's, &c. Mr. Perot the Governor of the Town, who has but a thousand Crowns a year Sallary; has made shift to get fifty thousand in a few years, by trading with the Savages in Skins and Furs.2 The Bailiff of the Town gets but little by his place, no more than his Officers: So that the Merchants are the only Persons that make Money here; for the Savages that frequent the great Lakes of Canada, come down hither almost every year with a prodigious quantity of

¹ Montreal was a religious colony, founded (1642) by a society of Associates of Montreal, who received the island as a seigniory. In 1663 the number of the Associates being much diminished, the Sulpitians of Paris agreed to take charge of the enterprise, and the seigniory was transferred to them, with the rights here mentioned by Lahontan. The Sulpitians held their seigniorial privileges until the abolition of feudal tenure in 1854; they still retain much land in Montreal and vicinity. — ED.

² François Marie Perrot came to Canada with the intendant Talon (1670), whose niece he had married. Upon the request of Talon, the Sulpitians named him governor of Montreal, a grant which was later confirmed by the king. Perrot abused his privileges to enrich himself, and protected the coureurs des bois. Involved in a dispute with Frontenac, the governor arrested Perrot and sent him to France for trial. The ministry, after punishing him by a brief imprisonment in the Bastille, restored him to his governorship, where he remained until 1684. In this year he was appointed governor of Acadia, which position he held for three years. After his recall, he remained in the country as a trader, and in 1690 was captured by the English. The date of his death is unknown.—ED.

Beavers-Skins, to be given in exchange for Arms, Kettles, Axes, Knives, and a thousand such things, upon which the Merchants clear two hundred per Cent. Commonly the Governor General comes hither about the time of their coming down, in order to share the profit, and receive Presents from that People. The Pedlers call'd Coureurs de Bois, export from hence every year feveral Canows full of Merchandise, which they dispose of among all the Savage Nations of the Continent, by way of exchange for Beaver-Skins. Seven or eight days ago, I faw twenty five or thirty of these Canows return with heavy Cargoes; each Canow was manag'd by two or three Men, and carry'd twenty hundred weight, i. e. forty packs of Beaver Skins, which are worth an hundred Crowns a piece. These Canows had been a year and eighteen Months out. You would be amaz'd if you faw how lewd these Pedlers are when they return; how they Feaft and Game, and how prodigal they are, not only in their Cloaths, but [21] upon Women. Such of 'em as are married, have the wisdom to retire to their own Houses; but the Batchelors act just as our East-India-Men, and Pirates are wont to do; for they Lavish, Eat, Drink, and Play all away as long as the Goods hold out; and when these are gone, they e'en sell their Embroidery, their Lace, and their Cloaths. This done, they are forc'd to go upon a new Voyage for Subfistance.

The Directors of the Seminary of St. Sulpitius, take care to fend Missionaries hither from time to time, who live under the direction of a Superiour, that is very much respected in the Country. They have Apartments allotted for 'em in a

ftately, great, and pleasant House, built of Free-stone. This House is built after the Model of that of St. Sulpice at Paris; and the Altar stands by it self, just like that at Paris. Their Seignories or Cantons that lye on the South-side of the Island, produce a considerable Revenue; for the Plantations are good, and the Inhabitants are rich in Corn, Cattle, Fowl, and a thousand other Commodities, for which they find a Mercat in the City: But the North part of the Island lies waste. These Directors would never suffer the Jesuits or Recollects to display their Banners here; though 'tis conjectur'd, that at the long run they'll be forc'd to consent to it. At the distance of a League from the Town, I saw at the soot of a Mountain, a Plantation of Iroquese Christians, who are instructed by two Priests of the Order of Sulpitius, and I'm inform'd of a larger

¹ The Seminary of St. Sulpice, whose priests were known as Sulpitians, was founded at Vaugirard in 1640, by Jean Jacques Olier, a young Parisian priest, one of the Associates of Montreal. The next year the Seminary was established at Paris, and by 1657 the first Sulpitian arrived in Canada. At Montreal they were eagerly welcomed, became the curés of the parish, and later seigneurs of the island (see ante, p. 53, note 1). The first superior was Queylus, upon whose retirement (1671) François Casson de Dollier succeeded to the position. The latter came to Canada in 1666 after service in the armies of France. His first office was chaplain in an expedition against the Mohawks; later (1669), he accompanied La Salle on his first voyage of Western exploration. Returning to Montreal the following spring, he served as superior of the Sulpitians until his death (1671–1701). The earliest historian of Montreal, his manuscript was first published in 1871.—ED.

² The Sulpitians founded (1677) the Iroquois mission called from its location, La Montagne, where were an Indian village, a school for boys, and another for girls, all aided by a pension from the king. During Frontenac's War (1691) this village was raided and thirty-five prisoners taken. Some years later (1704), the mission was removed to Sault au Récollet, and sixteen years later became the nucleus of the Indian village of Oka on the Lake of Two Mountains, which still exists. See Canadian Indian Department Report, 1901, p. 49.—ED.

and more populous Plantation on t'other fide of the River, at the distance of two Leagues from hence, which is took care of by Father Bruyas the Jesuit. I hope to set out from hence, as soon as Mr. de la Barre receives advice from France; for he designs to leave Quebec upon the arrival of the first Ship. I resolve to go to Fort Frontenac, upon the Lake that [22] goes by the same name. If I may credit those who have been formerly in Action against the Iroquese, I shall be able upon my return from this Campaign, to inform you of some things that will seem as strange to you, as they will be disagreeable to my felf. I am,

SIR,

Yours, &c.

¹ The Jesuit mission was known as St. François du Sault, from its location on Sault St. Louis. It was established at La Prairie de la Madeleine in 1669, and in 1676 removed to this place, which is now known as Caughnawaga. Father Jacques Bruyas came to the Canadian mission in 1666, and labored during the rest of his life among the Iroquois. In 1679 he took charge of the mission at Sault St. Louis, where he lived until his death in 1712. He was superior of Canada missions 1693–98, and in 1700-01 was instrumental in adjusting peace with the Iroquois. A linguist of repute, he prepared the first grammar of the Mohawk language. — ED.

LETTER V.

Dated at Monreal June 18. 1684.

In which is contain'd a short account of the Iroquese, with a view of the War and Peace they made with the French, and of the means by which it was brought about.

SIR,

T WROTE to you but four days ago, and did not think to A have heard from you fo foon; but this Morning I met with a very agreeable Surprifal, in receiving a Packet address'd to me by your Brother. You may be fure I was infinitely well pleas'd, in being given to understand what has pass'd in Europe fince I left it. The knowledge of the Affairs of Europe is comfortable to one that's doom'd to another World, such as this is, and I cannot but acknowledge my felf infinitely indebted to you, for the exactness of your Intelligence. In as much as you require of me an account of the Iroquese, and would have me to prefent you with a just view of their Temper and Government; I would willingly fatisfie and oblige you in that, or any other point: But in regard [23] that I am oblig'd to fet out for Fort Frontenac the day after to morrow, I have not time to inform my felf of things, or to confult those who have been in the Country before: So that all I can do at prefent, is only to acquaint you with what I have learn'd this Winter, from Persons that have sojourn'd twenty years among

'em. As foon as I have an opportunity of inlarging my knowledge upon that Head, by a more immediate conversation with themselves, you may affure your felf that I'll impart it to you. In the mean time, be pleas'd to accept of what follows.

These Barbarians are drawn up in five Cantons, not unlike those of the Swiffes. Tho' these Cantons are all of one Nation, and united in one joynt interest, yet they go by different names, viz. the Tsonontouans, the Goyogoans, the Onnotagues, the Onoyouts, and the Agnies. Their Language is almost the same; and the five Villages or Plantations in which they live, lie at the distance of thirty Leagues one from another, being all feated near the South fide of the Lake of Ontario, or of Frontenac. Every year the five Cantons fend Deputies to affift at the Union Feaft, and to smoak in the great Calumet, or Pipe of the five Nations. Each Village or Canton contains about fourteen thousand Souls, i. e. 1500 that bear Arms, 2000 Superannuated Men, 4000 Women, 2000 Maids, and 4000 Children: Tho' indeed fome will tell you, that each Village has not above 10000 or 11000 Souls.1 There has been an Alliance of long standing between these Nations and the English, and by trading in Furrs to New-York, they are supply'd by the English

^{1&}quot; Iroquois" was a title bestowed by the French; the tribesmen called themselves "People of the Long House"; to the English, they were known as the "Five Nations." Lahontan gives the five confederates of the league in the French form of their names; the English called them—proceeding in the same order, from west to east—Seneca, Cayuga, Onondaga, Oneida, and Mohawk. Among the Onondaga was the principal council house, where each year the "union feast" was held, and the forthcoming policy deliberated. Lahontan has greatly exaggerated the numbers of these Indians; it is doubtful whether they ever mustered more than 2,500 warriors, implying a population of 10,000 to 12,000. See Jesuit Relations, index; Parkman, Jesuits, p. lxvi.—Ed.

with Arms, Ammunition, and all other Necessaries, at a cheaper rate than the French can afford 'em at. They have no other confideration for England or France, than what depends upon the occasion they have for the Commodities of these two Nations; though after all they [24] give an over-purchase; for they pay for them four times more than they are worth. They laugh at the Menaces of our Kings and Governors, for they have no notion of dependence, nay, the very word is to them insupportable. They look upon themselves as Soveraigns, accountable to none but God alone, whom they call The Great Spirit. They waged War with us almost always, from the first settlement of our Colonies in Canada, to the first years of the Count of Frontenac's Government. Messieurs de Courselles, and de Traci, both of 'em Governors-General, made Head against the Agnies upon the Champlain Lake, in Winter as well as in Summer; but they could not boast of any great Success.1 They only burnt their Villages, and carry'd off some hundred of their Children, of whom the abovemention'd Iroquese Christians are sprung. 'Tis true, they cut off ninety or an hundred Warriours; but in compensation for

¹ The Iroquois had harassed New France almost from its inception. Alexandre de Prouville, marquis de Tracy, was chosen (1664) lieutenant-general of French colonies in America. An old army officer who had served with efficiency in the West Indies, his arrival (1665) was hailed with joy by the distressed colonists. Shortly after came Daniel de Rémy, sieur de Courcelle, the newly-appointed governor, and detachments of the Carignan regiment. Courcelle's first expedition against the Iroquois, in the winter of 1665-66, was without success. Whereupon Tracy took up the matter, and in the autumn of 1666 led an expedition via Lake Champlain, which burned the Mohawk towns and cowed these savages into an advantageous peace. The following year (1667) Tracy returned to France, to die there three years later. Courcelle remained as governor until 1672, when failing health caused his retirement, he being replaced by Count de Frontenac. — ED.

that, several Canadans, and several Soldiers of the Regiment of Carignan, being unprovided against the unsufferable cold of the Climate, lost their Limbs, and even their Life it self. Count Frontenac who fucceeded Mr. Courselle,1 perceiving that the Barbarians had the advantage of the Europeans, as to the waging of War in that Country; upon this apprehension, I fay, he declin'd fuch fruitless Expeditions, which were very chargeable to the King, and us'd all his efforts to dispose the Savages to a fincere and lasting Peace. This judicious Governor had three things in view; The first was to incourage the greatest part of the French Inhabitants, who would have abdicated the Colony, and return'd to France, if the War had continued. His fecond Topick was, that the conclusion of a Peace would dispose an infinity of People to marry, and to grub up the Trees, upon which the Colony would be better Peopled and inlarg'd. The third Argument that diffuaded him from carrying [25] on the War, was a defign of pursuing the discovery of the Lakes, and of the Savages that live upon their banks, in order to fettle a Commerce with 'em, and at the same time to ingage them in our interests, by good Alliances, in case of a Rupture with the Iroquese. Upon the consideration of these Reasons, he sent some Canadans by way of a formal Embassy to the Iroquese Villages, in order to acquaint them,

Louis de Baude, count de Frontenac (born in 1620), had from his fifteenth year seen service in French armies, and was also an accomplished courtier. He was made lieutenant-general of New France in 1672, and while the most able of the governors, his imperious disposition and autocratic temper involved him in many disputes. The opposition became so great that he was recalled in 1682. Seven years later, the peril of the colony was such that Frontenac was again summoned to defend it. This he did vigorously, his expedition of 1696 crushing the Iroquois, and saving Canada to the French. He died at Quebec November 28, 1698.—ED.

that the King being inform'd that a groundless War was carried on against them, had sent him from France to make peace with 'em. At the same time the Ambassadors had orders to flipulate all the advantages they could obtain with reference to the Commerce. The Iroquese heard this Proposal with a great deal of Satisfaction; for Charles II. King of England, had order'd his Governor in New-York to represent to 'em, that if they continu'd to wage War with the French, they were ruin'd, and that they would find themselves crush'd by the numerous Forces that were ready to fail from France. In effect, they promis'd to the Ambassadors that four hundred of their number should meet Count Frontenac, attended by an equal number of his Men, at the place where Fort Frontenac now stands. Accordingly, fome Months after, both the one and the other met at the place appointed, and fo a Peace was concluded. Mr. de la Salle was very serviceable to this Governor, in giving him good and feafonable Advices, which I cannot now enter upon, being oblig'd to make some preparations for my Voyage.1 When the Campaign is over, you may expect to hear from me. In the mean time, I am,

SIR,

Yours, &c.

¹ Lahontan here refers to Frontenac's expedition of 1673, which built Fort Frontenac, and made peace with the Iroquois. La Salle was one of the messengers sent to Onondaga to summon the chiefs to council. See Parkman, La Salle (Boston, 1892), chap. vi.

Thomas Dongan, governor of New York (1682-88), was an Irish gentleman who had served in both English and French armies in Europe, and had acted as lieutenant-governor of Tangiers. He attempted to thwart the plans of the French, to control the Iroquois and monopolize the trade with the interior, which conduct brought upon him reprimands from the English king, then subservient to the crown of France.—ED.

LETTER VI.

Dated at Monreal June 20. 1684.

Being an ample Description of the Canows made of Birch-bark, in which the Canadans perform all their Voyages; with an account of the manner in which they are made and manag'd.

SIR,

T THOUGHT to have fet out as this day; but in regard that Lour Complement of great Canows is not yet brought up, our Voyage is put off for two days. Having so much leisure time upon my Hands, I have a mind to imploy it in prefenting you with a short view of these slender Contrivances in which the Canadans perform all their Voyages: And this will furnish you with an Idea of the Voiture of this Country. I saw but now above an hundred Canows, some great and some little; but confidering that the former are only proper for Martial Expeditions, and long Voyages, I shall confine my Description to that fort. Even the great ones are of different fizes; for they run from ten to twenty eight Foot long. Indeed the least of all hold but two Persons set upon their Breech, as in a Coffin; and are apt to over-set, if the Passengers move to one fide or t'other: But those of a larger fize will eafily afford stowage for fourteen Persons; tho' they are commonly mann'd only with three Men, when they are imploy'd

in transporting Provisions and Merchandize; and even then they'll carry twenty hundred weight. The largest fort are safe and [27] steddy, when they are made of the Bark of the Birchtree, which comes off with hot Water in the Winter time. The greatest Trees afford the best Barks for Canows; but oftentimes the Bark of one Tree is not fufficient. The bottom of the Boat is all of one piece, to which the fides are fo artfully few'd by the Savages, that the whole Boat appears as one continu'd Bark. They are trimm'd and strengthn'd with wicker Wreaths, and ribs of Cedar-Wood, which are almost as light as Cork; the Wreaths are as thick as a Crown-piece; but the Bark has the thickness of two Crowns, and the Ribs are as thick as three. On the two fides of the Boat, there runs from one end to the other two principal Head-bars, in which the ends of the Ribs are inchas'd, and in which the Spars are made fast, that run a-cross the Boat and keep it compact. These Boats have twenty Inches in depth, that is, from the upper edge to the Platform of the Ribs; their length extends to twenty eight Foot, and the width at the middle Rib is computed to be four Foot and a half. They are very convenient upon the account of their extream lightness, and the drawing of very little Water; but at the same time their brittle and tender Fabrick, is an Argument of an equivalent inconveniency; for if they do but touch or grate upon Stone or Sand, the cracks of the Bark fly open, upon which the Water gets in, and spoils the Provisions and Merchandize: Every day there is some new chink or feam to be gumm'd over. At Night they are always unloaded, and carried on

shoar where they are made fast with Pegs, lest the Wind should blow 'em away: For they are fo light, that two Men carry 'em upon their shoulders with ease. This conveniency of lightness and easie carriage, renders 'em very serviceable in the Rivers of Canada, which are full of Cataracts, Water-falls, and Currents: For in these Rivers we are oblig'd either to transport [28] 'em over-land where such obstructions happen, or elfe to tow 'em along where the Current is not over-rapid, and the shoar is accessible. These Boats are of no use for the Navigation of Lakes; for the Waves would fwallow 'em up, if they could not reach the shoar when a wind arises.1 'Tis true, the Inhabitants venture in 'em for four or five Leagues, from one Island to another; but then 'tis always in calm Weather, and nothing is made use of but Oars; for besides the rifque of being over-set, the Goods are in danger of being dammag'd by the Water, especially the Furs which are the most valuable part of the Cargoe. When the feafon ferves, they carry little Sails; but if the Wind be but a little brisk, tho' they run right afore it, 'tis impossible to make any use of it without running the rifque of Ship-wrack. If their course lies directly South, they cannot put up fail without the wind stands at one of the eight points, between North-West and North-East; and if a wind happens to spring any where else, (unless it comes from the Land which they coast along) they

¹ For a brief description of the process of making a birch bark canoe, see McKenney, Tour of the Lakes (Baltimore, 1827), pp. 319, 320. Lahontan errs in saying that these craft were unfitted for the navigation of the lakes; he was later to learn of their usefulness on those waters.—Ed.

are oblig'd to put in to the shoar with all possible expedition, and unload the Boat out of hand, till such time as a calm returns.

As for the working of these Boats, the Canow-Men ply fometimes on their Knees, namely, when they run down the fmall Water-falls; fometimes standing, when they stem a Current by fetting the Boat along with Poles; and fometimes fitting, viz. in fmooth and stagnating water. The Oars they make use of are made of Maple-wood, and their form is represented in the annex'd Cutt. The Blade of the Oar is twenty Inches long, fix Inches broad, and four Lines thick: The Handle is about three Foot long, and as big as a Pigeons Egg. When they have occasion to run up against rapid Currents, they make use of Poles made of Pine-wood; and the fetting of the Boat along with these, [29] is what they call Piquer de fond. The Canows have neither Stern nor Prow, for they run to a point at both ends: Neither have they Keels, Nails or Pegs, in the whole Structure. The Steersman, or he who Conns the Boat, rows without interruption as well as the rest. The common purchase of such a Boat is eighty Crowns; but it do's not last above five or fix years.

This day I have received advice, that Mr. de la Barre has rais'd the Militia in the neighbourhood of Quebec, and that the Governor of this Island has receiv'd orders to have that of the adjacent Cantons in readiness to march. I am,

SIR,

Yours, &c.

LETTER VII.

Dated at Monreal Novemb. 2. 1684.

Describing the Course of the River of St. Laurence, from Monreal to the first great Lake of Canada; with the Water-falls, Catarasts, and Navigation of that River: As also Fort Frontenac, and the Advantages that accrue from it. Together with a Circumstantial account of the Expedition of Mr. de la Barre, the Governor-General, against the Iroquese; the Speeches he made, the Replies he receiv'd, and the sinal Accommodation of the difference.

SIR,

THANK God I have finish'd this Campaign, and am now return'd in safety to this place. To present you with the History of our Campaign, be [30] pleas'd to know that in two or three days after the date of my last, I imbarqu'd on board of a Canow that was work'd by three expert Canow-Men. Every Canow contain'd two Soldiers; and we all row'd up against the Current of the River till we arriv'd at Saut de St. Louis, about three Leagues above this Town, which is a little Water-fall, but so rapid, that our Watermen were forc'd to stand in the water up to their Middle, in order to drag the Canows against the Stream for half a quarter of a League.

¹ Sault St. Louis was the name originally given to Lachine Rapids, just above Montreal, by Champlain (1611), apparently in memory of a lad named Louis who

We reimbarqu'd above this Pass, and row'd about twelve Leagues up the River, and thro' the Lake of St. Louis, till we arriv'd at a place call'd the Cascades, where we were forc'd to turn out and carry our Boats and Baggage over-land, about half a quarter of a League. 'Tis true, we might have tow'd our Boats against the Stream in this place with some labour; but there was a Cataract a little above it, which they call le Cataracte du Trou. I had taken up a notion that the only difficulty of failing up the River, confifted in the trouble of Land-carriage; but when I came to be a Spectator of the matter, I found that the stemming of the Currents whether in towing of the Canows, or in fetting them along with Poles, was equally laborious. About five or fix Leagues higher we came to the Water-falls call'd Sauts des Cedres, and du Buisson, where we were forc'd to transport our Boats five hundred paces over Land. Some Leagues above that, we enter'd the Lake of St. Francis, which is faid to be twenty Leagues in Circumference; and having cross'd it, met with as strong Currents as before, particularly at a fall call'd Long Saut, where we had recourse to Land-carriage for half a League. Then

was drowned at this place. The head of navigation upon the St. Lawrence, Cartier ascended to this point on his second voyage (1535), and explored the region in 1541. The name "Lachine" commemorates the derision excited among the enemies of La Salle; upon his embarkation thither for the West (1669), they said he was headed for China (La Chine), an allusion to the then prevalent notion that in the West might be found a transcontinental waterway which should prove a short-cut to China. The term "La Chine" was equivalent to our "China-town." The Lachine Rapids are the most dangerous on the St. Lawrence, and are now avoided by the Lachine canal, eight and a half miles long, on the northern side. In descending, however, specially-constructed passenger steamers "shoot the rapids," a favorite amusement among the people of Montreal. — ED.

we were forc'd to drag up the Boats against the rapid Stream; and after a great deal of fatigue came at last to a Pass call'd la Galete, from whence we had but twenty Leagues sailing to Fort Frontenac.¹ This [31] Pass was the last difficulty we had to surmount; for above it the water was as still as that of a Pool, and then our Watermen ply'd with their Oars in stead of Poles.

The Maringouins, which we call Midges, are unfufferably troublesom in all the Countries of Canada. We were haunted with such clouds of 'em, that we thought to be eat up; and smoaking being the only Artifice that could keep 'em off, the Remedy was worse than the Disease: In the Night-time the People shelter themselves from 'em in Bowers or Arbours, made after the following manner. They drive into the Ground Stakes or little branches of Trees, at a certain distance one from another, so as to form a semicircular Figure; in which they put a Quilt and Bedcloaths, covering it above with a large Sheet that falls down to the Ground on all sides, and so hinders the Insects to enter.

We landed at Fort Frontenac after twenty days failing; and immediately upon our arrival, Mr. Duta our Commander in chief, view'd the Fortifications of the place, and three large Barques that lay at Anchor in the Port.² We repair'd the

¹ Lahontan here describes in some detail the passage from Montreal to Lake Ontario. For a similar description in reverse order, with enumeration of the rapids, see Journal of Father Bonnecamps (1749), in *Jesuit Relations*, lxix, pp. 195, 197. The Long Sault of the St. Lawrence is now paralleled by the Cornwall canal.—ED.

² Captain Du Tas (Tartre) was in command of the advance guard sent to convey provisions to Fort Frontenac. See New York Colonial Documents, ix, p. 234. He

Fortifications in a very little time, and fitted up the three Barques. This Fort was a Square, confifting of large Curtains flanked with four little Bastions; these Flanks had but two Battlements, and the Walls were fo low, that one might eafily climb upon 'em without a Ladder. After Mr. de la Salle concluded the Peace with the Iroquese, the King bestow'd upon him and his Heirs the property of this place; but he was fo negligent, that instead of enriching himself by the Commerce it might have afforded, he was confiderably out of pocket upon it.1 To my mind this Fort is fituated very advantageously for a Trade with the five Iroquese Nations: For their Villages lye in the Neighbourhood of the Lake, upon which they may transport their Furs in Canows with more [32] ease, than they can carry 'em over-land to New-York. In time of War I take it to be indefenfible; for the Cataracts and Currents of the River are fuch, that fifty Iroquese may there stop

stopped but a brief time in the colony, but again brought reinforcements in 1690, when Frontenac sent him to guard the St. Lawrence. He served in the English Channel in 1692; went to Hudson Bay (1695), and the following year was in the campaign in Acadia.—ED.

¹ Courcelle had recommended the site of Fort Frontenac (Catarakouy) on his expedition of 1671. His successor, acting upon the suggestion, advanced up the St. Lawrence in 1673, and built the stockade on the present site of Kingston, Ontario. Two years later, La Salle, strongly endorsed by Frontenac, obtained from the court at Versailles a grant of the fort and district as a seigniory. Had La Salle been a mere merchant, he would, as Lahontan suggests, have made his fortune therefrom. Using it merely as the base of Western exploration, he became involved in financial difficulties, and upon the departure of his patron Frontenac it was seized by his enemies, headed by La Barre (1683). Upon the order of the king, it was restored the following year to La Salle's lieutenant. At the outbreak of Frontenac's War (1689), Denonville gave orders for the destruction of this fort; but Frontenac restored it in 1695, and the French maintained it until its capture by the British in 1758.—ED.

five hundred French, without any other Arms but Stones. Do but confider, Sir, that for twenty Leagues together the River is fo rapid, that we dare not fet the Canow four paces off the shoar; Besides, Canada being nothing but a Forrest, as I intimated above, 'tis impossible to travel there without falling every foot into Ambuscades, especially upon the banks of this River, which are lin'd with thick Woods, that render 'em inaccessible. None but the Savages can skip from Rock to Rock, and fcour thro' the Thickets, as if 'twere an open Field. If we were capable of fuch Adventures, we might march five or fix hundred Men by Land to guard the Canows that carry the Provisions; but at the same time 'tis to be consider'd, that before they arriv'd at the Fort, they would confume more Provisions than the Canows can carry; Not to mention that the Iroquese would still out-number 'em. As to the particulars relating to the Fort, I shall take notice of 'em when I come to give a general description of New-France.

While we continued at Fort Frontenac, the Iroquese who live at Ganeousse and Quentè, at the distance of seven or eight Leagues from thence, threw in upon us Harts, Roe-bucks, Turkeys and Fish; in exchange for Needles, Knives, Powder

In 1668 several Cayugas, asking for a missionary, came to Montreal from a new settlement recently made on Quinté Bay, on the north shore of Lake Ontario. The Sulpitians sent out two of their members, who maintained the mission until 1673, when Frontenac granted the Recollects the chaplaincy of his new fort. Hennepin was stationed here, and administered to the mission for several years. See Hennepin, New Discovery (Thwaites's ed., Chicago, 1903), pp. 47, 97. The mission was abandoned during the Iroquois disturbances just preceding the outbreak of Frontenac's War (or about 1687).—Ed.

and Ball. Towards the end of August Mr. de la Barre joyn'd us; but he was dangerously ill of a Feaver, which rag'd in like manner among most of his Militia; so that only our three Companies were free from Sickness. This Feaver was of the intermitting kind; and the convulfive Motions, Tremblings, and frequency of the Pulse that attended the cold Fit, were so violent, that most of our fick Men dy'd in the second or third Fit. Their Blood was [33] of a blackish brown colour, and tainted with a fort of yellowish Serum, not unlike Pus or corrupt Matter. Mr. de la Barre's Physician, who in my opinion knew as little of the true causes of Feavers as Hippocrates or Galen, and a hundred thousand besides; this mighty Physician, I fay, pretending to trace the cause of the Feaver I now speak of, imputed it to the unfavourable qualities of the Air and the Aliment. His plea was, that the excessive heat of the season, put the Vapours or Exhalations into an over-rapid Motion; that the Air was fo over-rarify'd, that we did not fuck in a fufficient quantity of it; that the small quantity we did receive was loaded with Infects and impure Corpufculum's, which the fatal necessity of Respiration oblig'd us to swallow; and that by this means nature was put into diforder: He added, that the use of Brandy and falt Meat sower'd the Blood, that this fowerness occasion'd a fort of Coagulation of the Chyle and Blood, that the Coagulation hindered it to circulate thro' the Heart with a due degree of Celerity; and that thereupon there infued an extraordinary Fermentation, which is nothing else but a Feaver. But after all, to my mind this Gentleman's

Systeme was too much upon the Iroquese strain; for at that rate the Distemper must have seiz'd all without distinction, whereas neither our Soldiers nor the season'd Canadans were troubled with it; for it raged only among the Militia, who being unacquainted with the way of setting the Boats with Poles, were forc'd at every turn to get into the water and drag'em up against the rapid Stream: Now, the waters of that Country being naturally cold, and the heat being excessive, the Blood might thereupon freeze by way of Antiperistasis, and so occasion the Feaver I speak of, pursuant to the common Maxim, Omnis repentina mutatio est periculosa, i. e. All sudden changes are of dangerous Consequence.

[34] As foon as Mr. de la Barre recover'd, he imbarqu'd in order to continue his march; tho' he might have easily known, that after halting fourteen or fifteen days at that Fort, when the feason was so far advanc'd, he could not pretend to compass the end of his Expedition. We row'd Night and Day the Weather being very calm, and in five or fix days came before the River of Famine, where we were forc'd to put in upon the apprehension of a Storm. Here we met with a Canow that Mr. Dulbut had sent from Missimakinac, with advice, that pursuant to orders he had ingag'd the Hurons,

¹Rivière la Famine was previously identified with Onondaga (Oswego) River, but later investigations have proven that it was Salmon River, Oswego County, N. Y. See N. Y. Colonial Documents, ix, p. 242. The region was not named for lack of supplies in La Barre's army, but from some previous Indian famine. La Barre encamped on the northwest side of the river, opposite the present Port Ontario. See Hawley, Early Chapters of Cayuga History (Auburn, 1879).—ED.

Outaoua's, and fome other People, to joyn his Army; in which he had above two hundred brave * Forest Rangers. These News were very acceptable to Mr. de la Barre; but at the same time he was very much perplexed; for I'm perswaded **See Coureurs de Bois in the Table.

he repented oftner than once, of his entring upon an Expedition that he forefaw would prove Successles; and to aggravate the danger of his Enterprise, the Iroquese had at that time an opportunity to fall upon us. In fine, after a mature consideration of the Consequences, and of the Difficulties that stood in the way, he sent back the Canow to Mr. Dulbut, with orders to dismiss the Forest Rangers and Savages immediately, where ever he was, and by all means to avoid the approaching to his Troops. By good luck Mr. Dulbut had not yet reach'd Niagara, when he receiv'd these Orders; with which the Savages that accompany'd him were so disfatissied, that they threw out all manner of Invectives against the French Nation.

As foon as Mr. de la Barre had dispatch'd this Canow, he

¹ Daniel Greysolon DuLuth (duLhut), "king of coureurs des bois," had been an officer in the French army. Coming to Canada before 1674, he set out four years later on an expedition to the Sioux country, and remained in the Northwest for over twelve years, exploring, trading, and securing the Indians in the French interest. He was so powerful that his services were sought by successive governors. He brought an Indian force to the aid of Denonville in 1687; and in 1694 was fighting the Iroquois under Frontenac. Two years later he was commandant at Fort Frontenac, and died in 1710. See McLennan "Gentlemen of the King's Guard," in Harper's Magazine, Sept., 1893; and "Death of DuLuth" in Roy. Soc. Proc., 2d series, ix, pp. 39-47. The Huron and Ottawa who composed his party upon the occasion here cited by Lahontan, were from those tribes that had fled from the Iroquois attacks and settled under French protection at Fort Mackinac.—ED.

fent Mr. le Moine to the Village of the Onnontagues, which lay about eighteen Leagues up the River. This Mr. le Moine was a Gentleman of Normandy, and highly esteem'd by the Iroquese, who [35] call'd him Akouessan, i. e. the Partridge. 1 His Orders were, to indeavour by all means to bring along with him some of the old standers of that Nation; and accordingly he return'd in a few days, accompany'd with one of their most confiderable Grandees, who had a Train of thirty young Warriours, and was distinguish'd by the Title of the Grangula.2 As foon as he debarqued, Mr. de la Barre sent him a Present of Bread and Wine, and of thirty Salmon-Trouts, which they fish'd in that place in such plenty, that they brought up a hundred at one cast of a Net: At the same time he gave the Grandee to understand, that he congratulated his Arrival, and would be glad to have an Interview with him after he had rested himself for some days. You must know that he had us'd the precaution of fending the fick back to the Colony,

¹ Charles Le Moyne, sieur de Longueuil, was a native of Dieppe, born in 1624. He came to Canada in 1641, and after four years among the Huron with the Jesuits, settled at Montreal. There he acted for many years as interpreter of the colony, and captain of militia. In 1655 he was captured by the Iroquois, who were so impressed by his intrepidity that they adopted him into their tribe, and sent him home unharmed. The value of his services to the colony was so great that he was ennobled by the king (1668). His sons distinguished themselves in the history of the colony; the eldest, first baron of Longueuil, was governor of Canada; Iberville and Bienville were the founders of Louisiana.—ED.

² By this Latinized form Lahontan designates the Iroquois chieftain known by the French as La Grande Gueule (Big Mouth), in allusion to his oratorical ability. His Indian name was Otréouaté, and he belonged to the Onondaga tribe. Although not one of their great chiefs, he was a wily diplomatist, and owed his influence to skill in oratory and powers of dissimulation. For his signature in the totems of his clan, see N. Y. Colon. Docs., ix, p. 386.—Ed.

that the Iroquese might not perceive the weakness of his Forces; and to favour the Stratagem, Mr. le Moine represented to the Grangula, that the Body of the Army was left behind at Fort Frontenac, and that the Troops he saw in our Camp, were the General's Guards. But unhappily one of the Iroquese that had a smattering of the French Tongue, having stroul'd in the Night-time towards our Tents, over-heard what we said, and so reveal'd the Secret. Two days after their arrival, the Grangula gave notice to Mr. de la Barre that he was ready for an Interview; and accordingly an hour being appointed, the whole Company appear'd as the figure represents it.

The Grangula sat on the East side, being plac'd at the head of his Men, with his Pipe in his Mouth, and the great Calumet of Peace before him. He was very attentive to the following Harangue, pronounc'd by our Interpreters; which you cannot well understand, without a previous explication of the Calumet, and the Coliers that it mentions.

[36] The Calumet of Peace is made of certain Stones, or of Marble, whether red, black, or white. The Pipe or Stalk is four or five foot long; the body of the Calumet is eight Inches long, and the Mouth or Head in which the Tobacco is lodg'd, is three Inches in length; its figure approaches to that of a Hammer. The red Calumets are most esteem'd. The Savages make use of 'em for Negotiations and State Affairs, and especially in Voyages; for when they have a Calumet in their hand, they go where they will in safety. The Calumet is trimm'd with yellow, white, and green Feathers,

and has the same effect among the Savages, that the Flag of friendship has amongst us; for to violate the Rights of this venerable Pipe, is among them a flaming Crime, that will draw down mischief upon their Nations.1 As for the Coliers, they are certain swathes of two or three Foot in length, and fix Inches in breadth; being deck'd with little Beads made of a certain fort of shells that they find upon the Sea shoar, between New-York and Virginia. These Beads are round, and as thick as a little Pea; but they are twice as long as a grain of Corn: Their colour is either blew or white; and they are bor'd thro' just like Pearl, being run after the same manner upon strings that lye fideways one to another. Without the intervention of these Coliers, there's no business to be negotiated with the Savages; for being altogether unacquainted with writing, they make use of them for Contracts and Obligations. Sometimes they keep for an Age the Coliers that they have receiv'd from their Neighbours; and in regard that every Colier has its peculiar Mark, they learn from the old Perfons, the Circumstances of the time and place in which they were deliver'd; but after that age is over, they are made use of for new Treaties.2

On the uses of the calumet, see Jesuit Relations, index. The red stone is known as "catlinite," from the artist George Catlin, who was the first to explore and describe the quarries at Pipestone, Minnesota.—ED.

² These "collars" (so called by the French; the English entitled them "belts") were made of wampum, of which Lahontan has here described the primitive type in the form of shells. Later they were made of beads. See Jesuit Relations, viii, note 70; also Hale, "Indian Wampum Records" in Popular Science Monthly, February, 1897. Belts of wampum were always used in the negotiation of Indian treaties; they were sent with envoys as credentials, preserved by a chief as the ensign of his authority, employed in ransom and atonement for crime, and also as ornament and in place of money. The English term was "wampum"; that of the French, "porcelain."—ED.

[37] Mr. de la Barre's Harangue, was to this purpose.

'The King, my Master, being inform'd that the five 'Iroquese Nations have for a long time made infractions 'upon the measures of Peace, order'd me to come hither with 'a Guard, and to send Akouessan to the Canton of the Onnotagues, in order to an Interview with their principal Leaders, in the Neighbourhood of my Camp. This great Monarch 'means, that you and I should smoak together in the great 'Calumet of Peace, with the Proviso, that you ingage in the 'name of the Tsonnontouans, Goyoguans, Onnotagues, Onnoyoutes, 'and Agnies, to make reparation to his Subjects, and to be 'guilty of nothing for the future, that may occasion a fatal 'rupture.

'The Tfonnontouans, Goyogouans, Onnotagues, Onnoyoutes and 'Agnies, have strip'd, rob'd, and abus'd all the Forest-Rangers, 'that travel'd in the way of Trade to the Country of the 'Illinese, of the Oumamis, and of several other Nations, who 'are my Master's Children. Now this usage being in high 'violation of the Treaties of Peace concluded with my Prede'cessor, I am commanded to demand Reparation, and at the

¹ According to Parkman, La Barre had brought this about by giving leave to the Iroquois to plunder La Salle's canoes. The Indians had taken advantage of this permission to seize several canoes and employés of the governor himself. See Parkman, Frontenac, pp. 86, 87.

The Illinois Indians, of Algonquian stock, were encountered by the French in the state to which they have given their name. La Salle had founded his colony among them, only to have it raided by the Iroquois. See Hennepin, New Discovery (Thwaites's ed.), pp. 337-342. The Miami (Oumamis) were first encountered by white men in Wisconsin. On their migrations see Wis. Hist. Colls., xvi, pp. 41, 99, 127, 285, 361, 398.—ED.

'fame time to declare, that in case of their resusal to comply with my demands, or of relapsing into the like Robberies, 'War is positively proclaim'd.

This Colier makes my words good.

'The Warriours of these five Nations have introduc'd the 'English to the Lakes, belonging to the King my Master, and 'into the Country of those Nations to whom my Master is a 'Father: This they have done with a design to ruine the 'Commerce of his Subjects, and to oblige these Nations to 'depart from their due Allegiance; notwithstanding the Remonstrances of the late Governor [38] of New-York, who saw 'thro the danger that both they and the English expos'd themfelves to. At present I am willing to forget those Actions; 'but if ever you be guilty of the like for the future, I have 'express orders to declare War.

This Colier warrants my Words.

'The fame Warriours have made feveral barbarous Incur'fions upon the Country of the *Illinefe*, and the *Oumamis*.
'They have maffacred Men, Women, and Children; they
'have took, bound, and carried off an infinite number of the
'Natives of those Countries, who thought themselves secure
'in their Villages in a time of Peace. These People are my
'Master's Children, and therefore must hereafter cease to be
'your Slaves. I charge you to restore 'em to their Liberty,
'and to send 'em home without delay; for if the sive Nations

'refuse to comply with this demand, I have express orders to 'declare War.

This Colier makes my words good.

'This is all I had to fay to the Grangula, whom I defire to 'report to the five Nations, this Declaration, that my Master 'commanded me to make. He wishes they had not oblig'd 'him to send a potent Army to the Fort of * Cat- *The French 'aracouy, in order to carry on a War that will call it Fort 'prove fatal to them: And he will be very much Frontenac. 'troubled, if it so falls out, that this Fort which is a work of 'Peace, must be imploy'd for a Prison to your Militia. These 'mischiefs ought to be prevented by mutual endeavours: The 'French who are the Brethren and Friends of the five Nations, 'will never disturb their Repose; provided they make the satis-'faction I now demand, and prove religious observers of their 'Treaties. I wish my words [39] may produce the defir'd 'effect; for if they do not, I am oblig'd to joyn the Governor 'of New-York, who has orders from the King his Master, to 'affift me to burn the five Villages, and cut you off.

This Colier confirms my word.

'While Mr. de la Barre's Interpreter pronounc'd this Harangue, the Grangula did nothing but look'd upon the end of his Pipe: After the Speech was finish'd he rose, and having took five or six turns in the Ring that the French and the Savages made, he return'd to his place, and standing upright

fpoke after the following manner to the General, who fat in his Chair of State.

* This Title they give to the Governor-General of Canada.

'* Onnontio, I honour you, and all the 'Warriors that accompany me do the fame:

'Your Interpreter has made an end of his 'Discourse, and now I come to begin mine.

'My Voice glides to your Ear, pray listen to my words.

'Onnontio, in fetting out from Quebec, you must needs have 'fancy'd that the scorching Beams of the Sun had burnt down 'the Forests which render our Country unaccessible to the 'French; or else that the Inundations of the Lake had fur-'rounded our Cottages, and confin'd us as Prisoners. This 'certainly was your thought; and it could be nothing else but 'the curiofity of feeing a burnt or drown'd Country, that 'mov'd you to undertake a Journey hither. But now you 'have an opportunity of being undeceiv'd, for I and my war-'like Retinue come to affure you, that the Tonontouans, Goyogo-'uans, Onnontagues, Onnoyoutes and Agnies, are not yet destroy'd. 'I return you thanks in their name, for bringing into their 'Country the Calumet of Peace, that your Predecessor receiv'd 'from their hands. At the fame time I congratulate your [40] 'Happiness, in having left under Ground *Burying the Axe i* the bloody Axe, that has been fo often fignifies Peace. 'dy'd with the blood of the French. I must 'tell you, Onnontio, I am not asleep, my Eyes are open; and 'the Sun that vouchfafes the light, gives me a clear view of a great Captain at the head of a Troop of Soldiers, who speaks 'as if he were asleep. He pretends that he do's not approach An Leoquefe Canon made of Um






Savages rowinging great Canon and standing upright



A canow of birch bark with & Seats.







'to this Lake with any other view, than to smoak with the 'Onnotagues in the great Calumet; but the Grangula knows better things, he sees plainly that the Onnontio mean'd to knock 'em on the Head, if the French Arms had not been so 'much weaken'd.

'I perceive that the Onnontio raves in a Camp of fick 'People, whose lives the great Spirit has sav'd by visiting 'them with Infirmities. Do you hear, Onnontio, our Women 'had took up their Clubbs; and the Children and the old 'Men, had visited your Camp with their Bows and Arrows, 'if our Warlike Men had not stop'd and disarm'd 'em, when 'Akouessan your Ambassadour appear'd before my Village. 'But I have done, I'll talk no more of that.

'You must know, Onnontio, we have robb'd no French-Men, but those who supply'd the Illinese and the Oumamis (our Enemies) with Fusees, with Powder, and with Ball: These indeed we took care of, because such Arms might have cost us our life. Our Conduct in that point is of a piece with that of the Jesuits, who stave all the barrels of Brandy that are brought to our Cantons, lest the People getting drunk should knock them in the Head. Our Warriours have no Beavers to give in exchange for all the Arms they take from the French; and as for the old superannuated People, they do not think of bearing Arms.

[41] This Colier comprehends my word.

'We have conducted the English to our *They pretend '*Lakes, in order to traffick with the Outaouas, to the property 'and the Hurons; just as the Algonkins con-

'ducted the *French* to our five Cantons, in order to carry on a 'Commerce that the *English* lay claim to as their Right. We 'are born Freemen, and have no dependance either upon the

† Corlar is the Title of the Governor of New-York.

'Onnontio or the † Corlar. We have a power to 'go where we please, to conduct who we will 'to the places we resort to, and to buy and sell

'where we think fit. If your Allies are your

'Slaves or Children, you may e'en treat 'em as fuch, and rob ''em of the liberty of entertaining any other Nation but your 'own.

This Colier contains my word.

'We fell upon the *Illinese* and the *Oumamis*, because they cut down the trees of Peace that serv'd for limits or boundaries to our Frontiers. They came to hunt Beavers upon our Lands; and contrary to the custom of all the Savages,

|| Among the Savages, 'tis a capital Crime to destroy all the Beavers of a Setlement. 'have carried off whole Stocks, ||both Male and 'Female. They have ingag'd the Chaouanons

'in their interest, and entertain'd 'em in their 'Country.² They supply'd 'em with Fire-Arms,

'after the concerting of ill defigns against us.

'We have done less than the English and the

¹ The significance of the word Onontio, by which the Iroquois designated the governor of Canada, was said to be "great" or "beautiful mountain," and to have been a translation of the name of the second governor, Montmagny. Corlaer, the Indian name for the governor of New York, was derived from Van Curler, an early Dutch trader who had much influence among the Mohawk.—ED.

² The Shawnee (French Chaouanon) were an Algonquian tribe, concerning whose migrations and relations there has been considerable controversy. La Salle found them in the Ohio country, where in the eighteenth century they were a terror to the Western settlers of the United States. See Jesuit Relations, xlvii, p. 316; lxi, p. 249; Wis. Hist. Colls., xvi, pp. 48, 364; xvii, index.—Ed.

'French, who without any right, have usurp'd the Grounds 'they are now posses'd of; and of which they have dislodg'd 'feveral Nations, in order to make way for their building of 'Cities, Villages, and Forts.

[42] This Colier contains my word.

'I give you to know, Onnontio, that my Voice is the Voice 'of the five Iroquese Cantons. This is their Answer, pray 'incline your Ear, and listen to what they represent.

'The Tsonontouans, Goyogouans, Onnontagues, Onnoyoutes, and

'Agnies declare, that they interr'd * the 'Axe at Cataracouy, in the presence of your

'Precedesfor, in the very center of the Fort; ' and planted the Tree of Peace in the same

* Interring the Axe, fignifies the making of a Peace; and the digging of it up imports a Declaration of War.

'place, that it might be carefully preferv'd; 'that 'twas then stipulated, that the Fort should be us'd as a 'place of retreat for Merchants, and not a refuge for Soldiers; 'and that instead of Arms and Ammunition, it should be made 'a Receptacle of only Beaver-Skins, and Merchandize Goods. 'Be it known to you, Onnontio, that for the future you ought 'to take care, that so great a number of Martial-Men as I now 'fee, being shut up in so small a Fort, do not stifle and choak 'the Tree of Peace. Since it took Root so easily, it must 'needs be of pernicious consequence to stop its growth, and 'hinder it to shade both your Country and ours with its 'Leaves. I do affure you, in the name of the five Nations, 'that our Warriors shall dance the Calumet Dance under its

† This Phrase signifies keeping the Peace.

'branches; that they shall rest in Tran-'quility upon their † Matts, and will never 'dig up the Axe to cut down the Tree of

'Peace; till fuch time as the Onnontio and the Corlar, do either 'joyntly or separately offer to invade the Country, that the 'great Spirit has dispos'd of in the favour of our Ancestors.

[43] This Colier contains my word; and the other comprehends the power granted to me by the five Nations.

Then the *Grangula* address'd himself to Mr. le Moine, and spoke to this purpose.

'Akouessan, take Heart, you are a Man of Sense; speak and 'explain my meaning; be sure you forget nothing, but declare 'all that thy Brethren and thy Friends represent to thy chief

'Onnontio, by the voice of the Grangula, who pays you all 'Honour and Respect, and invites you to accept of this Pre-

'fent of Beavers, and to affift at his Feaft immediately.

'This other Present of Beavers is sent by the five Nations to the Onnontio.

As foon as the Grangula had done, Mr. le Moine and the Jesuits that were present, explain'd his answer to Mr. de la Barre, who thereupon retir'd to his Tent and storm'd and bluster'd, till some body came and represented to him, that, Iroca Progenies nescit habere modos, i. e. The Iroquese are always upon extreams. The Grangula danc'd after the Iroquese manner,

¹ Father Jacques Bruyas was interpreter upon this occasion. See ante, p. 56, note 1.— Ep.

by way of prelude to his Entertainment; after which he regal'd feveral of the French. Two days after he and his Martial-Retinue return'd to their own Country, and our Army fet out for Monreal. As foon as the General was on board, together with the few healthy Men that remain'd, the Canows were dispers'd, for the Militia straggled here and there, and every one made the best of his way home. Our three Companies indeed kept together, because all of us, both Officers and Soldiers, were carried in flat-bottom'd Boats, made of Deal on purpose for our use. However, I could have wish'd to have run down the falls and Cataracts [44] in the same Canow that brought me up, for every body thought we should have been cast away at these Passes, which are full of Eddy's and Rocks; and 'twas never heard before, that fuch Precipices were pass'd with Deal Boats either upwards or downwards. But we were forc'd to run all hazards, and had certainly been fwallow'd up in those Mountains of Water, if we had not oblig'd feveral Canows to shoot the Cataracts at the head of our Boats, in order to shew us the way; at the fame time we had prepar'd our Soldiers for rowing, and shieving upon occasion. Do but consider, Sir, that the Currents run as fast as a Cannon Ball; and that one false stroak of the Oar, would have run us unavoidably upon the Rocks; for we are oblig'd to steer a Zig-zag course pursuant to the thread of the Stream, which has fifty windings. The Boats which are loaded are fometimes lost in those places. But after all, tho' the rifque we run be very great, yet by way of Compensation, one has the satisfaction of running a great way in a little time; for we run from Galete to this Town in two days time, notwithstanding that we cross'd the two stagnating Lakes I took notice of before.

As foon as we landed, we receiv'd advice that the Chevalier de Callieres was come to supply the room of Mr. Perrot, the Governor of this place.1 Mr. Perrot has had several scuffles with Mr. de Frontenac, and Mr. de la Barre; of which you may expect a farther account, when I am better inform'd. All the World blames our General for his bad Success: 'Tis talk'd publickly, that his only defign was to cover the fending of feveral Canows to traffick with the Savages in those Lakes for Beaver-Skins. The People here are very bufie in wafting over to Court a thousand Calumnies against him; both the Clergy and the Gentlemen of the long Robe, write to his disadvantage. Tho' after all, the whole charge is [45] false; for the poor Man could do no more than he did.2 Just now, I was inform'd that Mr. Hainaut, Mr. Montortier, and Mr. Durivau, three Captains of Ships, are arriv'd at Quebec, with a defign to pass the Winter there, and to affift him as Counfellors; and that the

¹Louis Hector, sieur de Callières-Bonnevue was born in 1646 or 1647, and early adopted the profession of arms. Coming to Canada in 1684 as governor of Montreal, he soon proved himself an important factor in the defense of the colony. He ably seconded the measures of Frontenac, and upon his death (1698) was appointed his successor. He brought Frontenac's war with the Iroquois to a successful issue, and made a peace (1701) with this redoubtable foe. His death occurred in 1703.—ED.

² For La Barre's own account of the expedition, see N. Y. Colon. Docs., ix, pp. 239-243. The account of his detractors, headed by the intendant Meules, follows, pp. 244-248.—Ed.

last of these three has brought with him an Independent Company, to be commanded by himself.¹

I shall have no opportunity of writing again before the next Spring; for the last Ships that are to return for France this year, are now ready to sail.

I am, SIR, Yours, &c.

¹ These officers, whose names are given, Desnots, Montortié, and Du Rivau Huet, came out in charge of reinforcements in the autumn of 1684, but were permitted to return the following year. See N. Y. Colon. Docs., ix, p. 250; Canadian Archives, supplement, 1899, pp. 269, 270.—ED.

LETTER VIII.

Dated at Monreal, June 28. 1685.

Representing the Fortifications of Monreal, and the indiscreet Zeal of the Priests, who are Lords of that Town: With a Description of Chambli, and of the Commerce of the Savages upon the great Lakes.

SIR,

HAVE just receiv'd yours, by a small Vessel of Bourdeaux loaded with Wine; which is the first that came to Quebec this Year. I am mightily pleas'd to hear that the King has granted to Mr. de la Salle four Ships, to go upon the Discovery of the Mouth of the Missippi; and cannot but admire your Curiosity, in desiring to know the Occurrences of this Place, and how I spent my time in the Winter.

Mr. de Callieres was no sooner posses'd of his Government, than he order'd all the Inhabitants of this Town, and of the adjacent Country, to cut down and bring in great Stakes, of fifteen Foot in length, [46] to fortifie the Town. During the Winter, these Orders were pursued with so much Application, that all things are now ready for making the Inclosure; in which five or six hundred Men are to be imploy'd. I spent part of the Winter in Hunting with the Algonkins, in order to a more perfect knowledge of their Language; and the rest I

fpent in this Place, with a great deal of uneafiness: for, here we cannot enjoy our felves, either at Play, or in vifiting the Ladies, but 'tis prefently carried to the Curate's ears, who takes publick notice of it in the Pulpit. His Zeal goes fo far, as even to name the Persons: and fince he refuses the Sacrament of the Holy Supper to Ladies of Quality, upon the most flender Pretences, you may eafily guess at the other steps of his Indefcretion. You cannot imagine to what a pitch these Ecclefiastical Lords have screw'd their Authority: They excommunicate all the Masks, and wherever they fpy 'em, they run after 'em to uncover their Faces, and abuse 'em in a reproachful manner: In fine, they have a more watchful eye over the Conduct of the Girls and married Women, than their Fathers and Husbands have. They cry out against those that do not receive the Sacrament once a Month; and at Easter they oblige all forts of Persons to give in Bills to their Confessors. They prohibit and burn all the Books that treat of any other Subject but Devotion. When I think of this Tyranny, I cannot but be inrag'd at the impertinent Zeal of the Curate of this City. This inhumane Fellow came one day to my Lodging, and finding the Romance of the Adventures of Petronius upon my Table, he fell upon it with an unimaginable fury, and tore out almost all the Leaves. This Book I valued more than my Life, because 'twas not castrated; and indeed I was fo provok'd when I faw it all in wrack, that if my Landlord had not held me, I had gone immediately to that turbulent Paftor's [47] House, and would have pluck'd out the Hairs of his Beard with as little mercy as he did the

Leaves of my Book. These Animals cannot content themfelves with the studying of Mens Actions, but they must likewise dive into their Thoughts. By this Sketch, Sir, you may judge what a pleasant Life we lead here.

The 30th of the last March the Ice melted; and the River being then open, I was fent with a small Detachment to Chambli: for commonly the Sun refumes its Vigour here much about that time. Chambli stands on the brink of a Basin, about five or fix Leagues off this Place: That Bafin is two Leagues in Circumference, and receives the Lake of Champlain by a Water-fall that is a League and a half in length; out of which there arises a River that disembogues at Sorel into the River of St. Laurence, as I intimated above in my fourth Letter. In former times this Place had a great Trade in Beaver-skins, which is now decay'd: for the Soccokis, the Mahingans, and the Openangos, us'd formerly to refort thither in shoals, to exchange their Furs for other Goods; but at present they are retir'd to the English Colonies, to avoid the pursuit of the Iroquese.1 The Champlain Lake, which lies above that Water-fall, is eighty Leagues in circumference. At the end of this Lake we met with another, call'd S. Sacrement, by which one may go very eafily to New-York, there being but

¹ These were tribes who had formerly occupied Acadia and Maine, and had migrated with the Abenaki to the St. Lawrence. The Sokoki (Soccoki) were Abenaki whose habitat was the Saco River, and whose enmity with the Mohawk was of long standing. One of this tribe, Squanto, led the attack on the English settlement at Saco, Sept. 18, 1675. The Openangoes were the Algonquian of New Brunswick, called by the English Quoddy Indians. The Mahican (Mohegan) was a numerous Algonquian tribe, whose first habitat was the valley of the Hudson, later that of the Connecticut. The French usually called them Loups (Wolves).—ED.

a Land-carriage of two Leagues from thence to the River Du Fer, which falls into the Manathe. 1 While I was at Chambli, I faw two Canows loaded with Beaver-skins pass privately by that way; and 'twas thought they were fent thither by Mr. de la Barre. This smuggling way of Trade is expresly prohibited: for they are oblig'd to carry these Skins before the Office of the Company, where they are rated at an Hundred and 60 per Cent. less than the English buy 'em at in their Colonies.2 But the little Fort that stands at the bottom [48] of the Water-fall, upon the brink of the Basin of Chambli, being only fingle Pallisadoes, it cannot hinder People to pass that way; especially considering that the Prospect, of so great a profit, renders the Paffengers the more daring. The Inhabitants of the adjacent Villages are very much expos'd to the Incursions of the Iroquese in time of War. Notwithstanding the weakness of the Fort, I continued in that place a Month and a half, and then I return'd hither, where Mr. de la Barre arriv'd some days after; being accompany'd with Mr. Hennaut,

¹ The Indian name for Lake George was Andiatarocté, "where the lake is shut in." The Jesuit missionary Jogues named it (1646) Lac du St. Sacrement. In 1755 Sir William Johnson changed the name in honor of the English king. The River Du Fer is the north branch of the Hudson which falls into the "Manathe," i. e. the river of Manhattan. — ED.

² The Compagnie des Indes Occidentales was created May 24, 1664, and given the monopoly of the fur-trade of Canada. Upon the protestation of the colony's merchants, the company relinquished the monopoly in favor of the right to levy a duty of one-fourth of the beaver skins and one-tenth of the moose skins imported from Canada. The company was dissolved in 1674, but the king retained the duties in the same form, and farmed them out for 350,000 livres. The farmer formed a company, sometimes spoken of as the "Company of Domain." This is the one to which Lahontan here refers. The price paid for beaver was regulated by edict.—ED.

Mr. Montortier, and Mr. du Rivau. Much about the same day there arriv'd 25 or 30 Canows, belonging to the Coureurs de Bois, being homeward bound from the great Lakes, and laden with Beaver-skins. The Cargo of each Canow amounted to 40 Packs, each of which weighs 50 pound, and will fetch 50 Crowns at the Farmers Office. These Canows were follow'd by 50 more of the Outaouas and Hurons, who come down every Year to the Colony, in order to make a better Market than they can do in their own Country of Missilmakinac, which lies on the Banks of the Lake of Hurons, at the Mouth of the Lake of the Illinese. Their way of Trading is as follows.

Upon their first Arrival, they incamp at the distance of five or fix hundred Paces from the Town. The next day is spent in ranging their Canows, unloading their Goods, and pitching their Tents, which are made of Birch Bark. The next day after, they demand Audience of the Governour General; which is granted 'em that same day in a publick place. Upon this Occasion, each Nation makes a Ring for it self; the Savages sit upon the Ground with their Pipes in their Mouths, and the Governour is seated in an arm'd Chair; after which, there starts up an Orator or Speaker from one of these Nations, who makes an Harangue, importing, 'That his 'Brethren are come to visit the Governour general, and to 'renew [49] with him their wonted Friendship: That their 'chief View is, to promote the Interest of the French, some of

¹ For the early history of Mackinac (Missilimakinac) see Thwaites, "Story of Mackinac," in *How George Rogers Clark Won the Northwest* (Chicago, 1903). Illinois Lake (Lac d' Ilinois) was an early name for Lake Michigan. — ED.

'whom being unacquainted with the way of Traffick, and 'being too weak for the transporting of Goods from the 'Lakes, would be unable to deal in Beaver-skins, if his Breth-'ren did not come in person to deal with 'em in their own 'Colonies: That they know very well how acceptable their 'Arrival is to the Inhabitants of Monreal, in regard of the 'Advantage they reap by it: That in regard the Beaver-skins 'are much valued in France, and the French Goods given in 'exchange are of an inconfiderable Value, they mean to give 'the French sufficient proof of their readiness to furnish 'em 'with what they defire fo earnestly: That by way of prepara-'tion for another Years Cargo, they are come to take in 'Exchange, Fusees, Powder, and Ball, in order to hunt great 'numbers of Beavers, or to gall the Iroquese, in case they offer 'to disturb the French Settlements: And, in fine, That in con-'firmation of their Words, they throw a Purcelain Colier 'with some Beaver-skins to the Kitchi-Okima (so they call the 'Governour-General) whose Protection they lay claim to in 'case of any Robbery or Abuse committed upon 'em in the 'Town.1

The Spokesman having made an end of his Speech, returns to his Place, and takes up his Pipe; and then the Interpreter explains the Substance of the Harangue to the Governour, who commonly gives a very civil Answer, especially if the Present be valuable: in consideration of which he likewise

¹ See Lahontan's explanation of this term in his Table, post. John Long, an English trader of a century later, gives nearly the same form for the Algonquian word. See Long, *Voyages and Travels* (Thwaites's ed., Cleveland, 1904), p. 242.—ED.

makes them a Present of some trisling things. This done, the Savages rise up, and return to their Hutts to make suitable Preparations for the ensuing Truck.

The next day the Savages make their Slaves carry the Skins to the Houses of the Merchants, who bargain with 'em for fuch Cloaths as they want. All the Inhabitants of Monreal are allow'd to traffick with [50] 'em in any Commodity but Wine and Brandy; these two being excepted upon the account that when the Savages have got what they wanted, and have any Skins left, they drink to excess, and then kill their Slaves; for when they are in drink, they quarrel and fight; and if they were not held by those who are sober, wou'd certainly make Havock one of another.1 However, you must observe, that none of 'em will touch either Gold or Silver. 'Tis a comical fight, to fee 'em running from Shop to Shop, stark naked, with their Bow and Arrow. The nicer fort of Women are wont to hold their Fans before their eyes, to prevent their being frighted with the view of their ugly Parts. But these merry Companions, who know the brisk She-Merchants as well as we, are not wanting in making an Offer, which is fometimes accepted of, when the Present is of

¹ The sale of liquor to the Indians had long agitated the colony. Champlain forbade the traffic (1633), except under strict control; but by 1660 it had attained such excesses that Bishop Laval pronounced excommunication against all colonists who sold brandy to savages, and the following year secured a royal edict punishing the crime with death. The excitement in the colony was so great that the edict was revoked, and in Frontenac's first governorship a compromise established, whereby the carrying of liquor into the woods was prohibited, but a moderate sale allowed in the colony. The question never ceased to be agitated by the missionaries, and the evasions of the ordinance by coureurs des bois were a standing grievance.— ED.

good Mettle. If we may credit the common Report, there are more than one or two of the Ladies of this Country, whose Constancy and Vertue has held out against the Attacks of several Officers, and at the same time vouchsas'd a free access to these nasty Lechers. 'Tis presum'd their Compliance was the Effect of Curiosity, rather than of any nice Relish; for, in a word, the Savages are neither brisk, nor constant. But whatever is in the matter, the Women are the more excusable upon this Head, that such Opportunities are very unfrequent.

As foon as the Savages have made an end of their Truck, they take leave of the Governour, and fo return home by the River of Outaouas.¹ To conclude, they did a great deal of good both to the Poor and Rich; for you will readily apprehend, that every body turns Merchant upon fuch occasions.

I am, SIR, Yours, &c.

¹ The Ottawa River was at first called River of the Algonkins, and Rivière des Prairies. Its present name arose not from its being the habitat of the Ottawa tribe, but because it was the route by which the Ottawa came to Canada from the "upper courtry" (pays en haut).—Ed.

LETTER IX.

Dated at Boucherville, Octob. 2. 1685.

Being an Account of the Commerce, and Trade of Monreal: Of the Arrival of the Marquis of Denonville with some Troops; and of the recalling of Mr. de la Barre. With a curious Description of certain Licenses for Trading in Beaver-skins in the remote Countries.

SIR,

RECEIV'D your fecond Letter three Weeks ago, but could not fend a fpeedier Answer, by reason that none of our Ships have yet set Sail for *France*. Since you want to know the nature of the Trade of *Monreal*, be pleas'd to take the following Account.

Almost all the Merchants of that City act only on the behalf of the Quebec Merchants, whose Factors they are. The Barques which carry thither dry Commodities, as well as Wine and Brandy, are but few in number; but then they make several Voyages in one Year from the one City to the other. The Inhabitants of the Island of Monreal, and the adjacent Cantons, repair twice a Year to the City of Monreal, where they buy Commodities fifty per Cent. dearer than at Quebec. The Savages of the neighbouring Countries, whether settled

or erratick, carry thither the Skins of Beavers, Elks, Caribous, Foxes, and wild Cats; all which, they truck for Fusees, Powder, Lead, and other Necessaries. There every one is allow'd to trade; and indeed 'tis the best place for the getting of an Estate in a short time. All the Merchants have such a perfect good understanding one with another, that they all sell at the same price. [52] But when the Inhabitants of the Country find their Prices exorbitant, they raife their Commodities in proportion. The Gentlemen that have a Charge of Children, especially Daughters, are oblig'd to be good Husbands, in order to bear the Expence of the magnificent Cloaths with which they are fet off; for Pride, Vanity, and Luxury, reign as much in New France as in Old France. In my opinion, 'twould do well, if the King would order Commodities to be rated at a reasonable Price, and prohibit the selling of Gold or Silver Brocadoes, Fringes, and Ribbands, as well as Points and rich Laces.

The Marquis of Denonville is come to fucceed Mr. de la Barre in the quality of Governour-General; for the King has recall'd Mr. de la Barre, upon the Accusations laid against him by his Enemies. To be sure, you who are in France know better than I, that Mr. de Denonville was Maitre de Camp to the Queen's Regiment of Dragoons, which Place he sold to Mr. Murcey when the King bestow'd this Government upon him; and, that he brought with him some Companies of Marines, besides his Lady and his Children: for it seems the danger and inconveniencies that attend such a long and

troublesome Voyage, made no Impression upon her.1 This Governour stay'd at first some Weeks at Quebec, after which he came to Monreal, with 500 or 600 Men of Regular Troops, and fent back the Captains Hainaut, Montortier, and du Rivo, with feveral other Officers. His Army is now in Winter Quarters all round Monreal. My Quarters are at a Place call'd Boucherville, which lies at the distance of three Leagues from Monreal.2 I have been here fifteen Days, and in all appearance shall live more happily than in the Town, abating for the Solitude; for at least I shall have no other opposition to encounter in the case of Balls, Gaming, or Feasting, but the zealous Freaks of a filly Priest. I am inform'd, that the Governour [53] has given Orders to compleat the Fortifications of Monreal,3 and is now ready to embarque for Quebec, where our Governours commonly pass the Winter. The Savages I spoke of in my last, met the Iroquese upon the great River of the Outaouas, who inform'd 'em that the English were making Preparations to transport to their Villages in Missilmakinac, better and cheaper Commodities than those they had from the

¹ Jacques Réné de Brisay, marquis de Denonville, had served in the French armies for thirty years. He was a zealous and pious officer, but unequal to the difficulties of the situation in Canada; recalled in 1689, he was given honorable preferment at court. Madame de Denonville was the last French woman of rank to honor Canada with her presence at the government house.—ED.

²Boucherville was founded in 1667 by Pierre Boucher, formerly governor of Trois Rivières, and the first Canadian ennobled by the king. The Boucher family was one of the most important in the colony. See Sulte, "Pierre Boucher et son Livre" in Can. Roy. Soc. Proc., series ii, vol. ii, sec. i, pp. 99-168. — ED.

³ Montreal until this time had scarcely any military protection. In 1685 six hundred men were employed, under a royal engineer, in erecting a palisade over twelve feet in height, with five gates and five posterns.— ED.

French. This piece of News did equally alarm the Gentlemen, the Pedlers call'd Coureurs de Bois, and the Merchants; who, at that rate, would be confiderable Losers: for you must know, that Canada substitutes only upon the Trade of Skins or Furrs, three fourths of which come from the People that live round the great Lakes: So that if the English should put such a Design in execution, the whole Country would suffer by it; especially considering, that 'twould sink certain Licenses: an Account of which will be proper in this place.

These Licenses are granted in Writing by the Governours General, to poor Gentlemen and old Officers who have a Charge of Children. They are dispos'd of by the King's Orders; and the Design of 'em is, to enable such Persons to send Commodities to these Lakes. The Number of the Persons thus impower'd, ought not to exceed twenty sive in one Year: but God knows how many more have private Licenses. All other Persons, of what Quality or Condition soever, are prohibited to go or send to these Lakes, without such Licenses, under the pain of Death. Each License extends to the lading of two great Canows; and whoever procures a whole or a half License for himself, may either make use of it himself, or sell it to the

¹The licenses (congés) for trade in the Western country were established in the latter years of Frontenac's first administration, partly, as Lahontan says, as a measure of charity or relief, partly as a means of restricting the coureurs des bois. The abuses were so great that in 1697 the king revoked all licenses and abolished the system. At the close of Queen Anne's War (1702-13), the licenses were again issued, and utilized as a means for provisioning expeditions against the Foxes and the other recalcitrant Indians of the upper country. See Wis. Hist. Colls., xvi, xvii. This policy was maintained throughout the French regime. Henry describes it as still existing in 1765; see his Travels and Adventures (Bain's ed., Boston, 1901), pp. 183, 184.—ED.

highest Bidder. Commonly they are bought at fix hundred Crowns a-piece. Those who purchase 'em are at no trouble in finding Pedlars or Forest-Rangers to undertake the long Voyages, which fetch the most considerable [54] Gains, and commonly extend to a Year, and fometimes more. The Merchants put into the two Canows stipulated in the License, fix Men with a thousand Crowns-worth of Goods, which are rated to the Pedlars at fifteen per Cent. more than what they are fold for in ready Money in the Colony. When the Voyage is perform'd, this Sum of a thousand Crowns commonly brings in feven hundred per Cent. clear profit, and sometimes more, sometimes less; for these Sparks call'd Coureurs de Bois bite the Savages most dexterously, and the lading of two Canows, computed at a thousand Crowns, is a Purchase for as many Beaver-skins as will load four Canows: Now, four Canows will carry a hundred and fixty Packs of Skins, that is, forty a-piece; and reckoning each Pack to be worth fifty Crowns, the value of the whole amounts to eight thousand Crowns. As to the Repartition of this extravagant Profit, 'tis made after the following manner: In the first place, the Merchant takes out of the whole bulk fix hundred Crowns for the Purchase of his License; then a thousand Crowns for the prime Cost of the exported Commodities. After this, there remains 6400 Crowns of Surplufage, out of which the Merchant takes forty per Cent. for Bottomree, which amounts to 2560 Crowns; and the Remainder is divided equally among the fix Coureurs de Bois, who get little more than 600 Crowns a-piece: and indeed I must fay 'tis fairly earn'd; for their Fatigue is inconceivable.

In the mean time, you must remark, that over and above the foregoing profit, the Merchant gets 25 per Cent. upon his Beaver-skins by carrying them to the Office of the Farmers General, where the Price of four forts of Beaver-skins is fix'd. If the Merchant fells these Skins to any private Man in the Country for ready Money, he is paid in the current Money of the Country, which is of less value than the Bills of Exchange that the Director of [55] that Office draws upon Rochel or Paris; for there they are paid in French Livres, which are twenty Sols, whereas a Canada Livre is but fifteen Sols. This Advantage of 25 per Cent. is call'd le Benefice; but take notice, that 'tis only to be had upon Beaver-skins: for, if you pay to a Quebec Merchant 400 Canada Livres in Silver, and take from him a Bill of Exchange upon his Correspondent in France, his Correspondent will pay no more than 300 French Livres, which is a just Equivalent.

This is the last Intelligence I shall give you for this Year, which has already brought in a very cold Autumn. The Quebec Ships must set Sail in the middle of November, pursuant to the wonted Custom. I am,

SIR,

Yours, &c.

LETTER X.

Dated at Boucherville July 8. 1686.

Relating the Arrival of Mr. de Champigni, in the room of Mr. de Meules, who is recall'd to France; the arrival of the Troops that came along with him, the curiofity of the Rackets, and the way of hunting Elks; with a Description of that Animal.

SIR,

THOUGH I have not heard from you this year, yet I will not flight this opportunity of writing to you. Some Ships from France are arriv'd at Quebec, and have brought over Mr. de Champigni Noroua, [56] with fome Companies of Marines. He comes to fupply the place of Mr. de Meules, whom the King recalls upon the unjust complaints that are made of him. He is charg'd with preferring his private Interest to the publick Good; but the charge is false, and he will easily clear himself. I am apt to believe he may have carry'd on some underhand Commerce, but in so doing he injur'd no body; nay, on the contrary he has procur'd Bread for a thousand poor Creatures, that without his Assistance would have starv'd for Hunger. This new Intendant is descended of one of the most Illustrious Families of the Robe in France. He is said to be a Man of Honour, and Fame entitles his

Lady to a diffinguishing Merit: I understand, he and Mr. Denonville are bound speedily for Monreal, where they mean to take a review of the Inhabitants of this Island, and of the Neighbouring Cantons. Probably, they take such precautions in order to some new effort against the Iroquese. Last Winter we had no new Occurrences in the Colony. I spent the whole Winter at the hunting of Orignals or Elks along with the Savages, whose Language I am learning, as I have intimated to you several times.

The hunting of Elks is perform'd upon the Snow, with fuch Rackets as you fee defign'd in the annex'd Cutt. These Rackets are two Foot and a half long, and fourteen Inches broad; their ledges are made of a very hard Wood, about an Inch thick, that fastens the Net just like a Tennis Racket, from which they differ only in this; that those for the Tennis are made of Gut-strings, whereas the others are made of little thongs of the skins of Harts or Elks. In the Cut, you may perceive two little spars of Wood, which run a-cross to render the Net sirmer and stiffer. The hole that appears by the two Latchets, is the place in which they put the Toes and fore-

¹ Jean Bochart de Champigny was one of the most able and faithful of Canadian intendants. He was sent (1686) to replace Jacques de Mueles, who had come out with La Barre (1682), but had proven his bitter enemy, and was also complained of by the new governor Denonville. Champigny lived in concord with the latter, with whose politics he coincided. The harmony with Frontenac was less sincere; but in the last years of the latter, they became good friends. Champigny was recalled to France (1702) to take position as intendant at Havre.— ED.

² The "original" or elk of Canada is not to be confounded with the American elk or wapiti (*Gervus Canadensis*), called La Biche by the French; this is the moose of northern North America (*Gervus alches*). See Caton, *Antelope and Deer of North America* (New York, 1877).—ED.

part of the Foot; fo that 'tis tied fast by [57] the two Latchets, which run twice round about the Heel, and every step they make upon the Snow, the fore-part of the Foot sinks into that hole, as often as they raise their Heel. By the help of this Contrivance they walk faster upon the Snow, than one can do with Shoes upon a beaten path: And indeed 'tis so necessary for them, that 'twould be otherwise impossible not only to hunt and range the Woods, but even to go to Church, notwithstanding they are so near; for commonly the Snow is three or four Foot deep in that Country during the Winter. Being oblig'd to march thirty or forty Leagues in the Woods in pursuit of the above-mention'd Animals, I found that the fatigue of the Journey equal'd the pleasure of it.

The Orignal is a fort of Elk, not much different from that we find in Muscovy. 'Tis as big as an Auvergne Moyle, and much of the same shape, abating for its Muzzle, its Tail, and its great flat Horns, which weigh sometimes 300, and sometimes 400 weight, if we may credit those who pretend to have weigh'd 'em. This Animal usually resorts to planted Countries. Its Hair is long and brown; and the Skin is strong and hard, but not thick. The Flesh of the Orignal, especially that of the Female sort, eats deliciously; and 'tis said, that the far hind Foot of the Female kind, is a Cure for the Falling-Sickness; it neither runs nor skips, but its trot will almost keep up with the running of a Hart. The Savages assure us, that in Summer 'twill trot three Days and three Nights without intermission. This sort of Animals commonly gather into a body towards the latter end of Autumn; and the Herds are

largest in the beginning of the Spring, at which time the she ones are in rutting; but after their heat is over, they all difperfe themselves. We hunted 'em in the following manner: First of all, we went 40 Leagues to the Northward of the River of St. Laurence, [58] where we found a little Lake of three or four Leagues in Circumference, and upon the banks of that Lake, we made Hutts for our felves of the barks of Trees, having first clear'd the Ground of the Snow that cover'd it. In our Journey thither, we kill'd as many Hares and Woodhens, as we could eat. When we had fitted up our Hutts, the Savages went out upon the discovery of the Elks, some to the Northward, and fome to the South, to the distance of two or three Leagues from the Hutts. As foon as they discover'd any fresh foot-steps, they detach'd one of their number to give us notice, to the end, that the whole Company might have the pleasure of seeing the chace. We trac'd these foot-steps sometimes for one, and fometimes for two Leagues, and then fell in with five, ten, fifteen or twenty Elks in a body; which prefently betook themselves to slight, whether a part or in a Body, and funk into the Snow up to their Breaft. Where the Snow was hard and condenfated, or where the frost following wet Weather had glaz'd it above, we came up with 'em after the chace of a quarter of a League: But when the Snow was foft or just fallen, we were forc'd to pursue 'em three or four Leagues before we could catch 'em, unless the Dogs happen'd to stop 'em where the Snow was very deep. When we came up with them, the Savages fired upon 'em with Fusees. If the Elks be much inrag'd they'll fometimes turn upon the Savages, who cover themselves with Boughs in order to keep off their Feet, with which they would crush 'em to pieces. As foon as they are kill'd, the Savages make new Hutts upon the fpot, with great Fires in the middle; while the Slaves are imploy'd in fleaing 'em, and stretching out the Skins in the open Air. One of the Soldiers that accompany'd me, told me one Day, that to withstand the violence of the Cold, one ought to have his Blood compos'd of Brandy, [59] his Body of Brass, and his Eyes of Glass: And I must say, he had some ground for what he spoke, for we were forc'd to keep a Fire all round us, all the Night long. As long as the Flesh of these Animals lasts, the Savages seldom think of stirring; but when 'tis all confum'd, they then look out for a new Discovery. Thus they continue to hunt, till the Snow and the Ice are melted. As foon as the great thaw commences, 'tis impossible for 'em to travel far; fo that they content themselves with the killing of Hares and Partridges, which are very numerous in the Woods. When the Rivers are clear of the Ice, they make Canows of the Elk-skins, which they fow together very eafily, covering the Seams with a fat fort of Earth instead of pitch. This work is over in four or five days time, after which they return home in the Canows with all their Baggage.

This, Sir, was our Diversion for three Months in the Woods. We took fifty fix Elks, and might have kill'd twice as many, if we had hunted for the benefit of the Skins. In the Summer season, the Savages have two ways of killing 'em, both of which are equally troublesom. One consists in hanging a Rope-gin between two Trees, upon a Pass surrounded with Thorns; the

other is compass'd by crauling like Snakes among the Trees and Thickets, and approaching to 'em upon the Leeward side, so that they may be shot with a Fusee. Harts and Caribous are kill'd both in Summer and Winter, after the same manner with the Elks; excepting that the Caribou's, which are a kind of wild Asses, make an easie escape when the Snow is hard, by vertue of their broad Feet; whereas the Elk sinks as fast as he rises. In sine, I am so well pleas'd with the hunting of this Country, that I have resolv'd to imploy all my leisure time upon the Exercise. The Savages have promised, that in three Months time [60] I shall see other forts of chases, which will prove less fatiguing, and more agreeable. I am,

SIR,

Yours, &c.

¹ Caribou is the American woodland reindeer, Rangifer caribou or tarandus. By the term "hart," Lahontan intends the common deer, Cerwus virginianus.—ED.

LETTER XI.

Dated at Boucherville May 28. 1687.

Being a curious Description of the Hunting of divers Animals.

SIR,

You complain that the last year you receiv'd but one of my Letters, dated July 8. and with the same breath assure me, that you writ two to me, neither of which is come to hand. I receiv'd a Letter from you this Day, which is so much the more acceptable, that I thought you had been dead, and that I find you continue to give proof of your remembrance of me. I find by your Letter, that you have an agreeable relish for the curious Elk-Hunting in this Country, and that a further account of our other hunting Adventures, would meet with a welcome Reception. This Curiosity, indeed, is worthy of so great a Hunts-Man as your self; but at present I must beg your excuse as to the Beaver-hunting, for I know nothing of it yet but by hear-say.

In the beginning of September, I fet out in a Canow upon feveral Rivers, Marshes, and Pools, that disembogue in the Champlain Lake, being accompany'd with thirty or forty of the Savages that are very expert in Shooting and Hunting, and perfectly [61] well acquainted with the proper places for finding Water-foul, Deer, and other fallow Beasts. The first

Post we took up was upon the fide of a Marsh or Fen of four or five Leagues in Circumference; and after we had fitted up our Hutts, the Savages made Hutts upon the Water in several places. These Water-Hutts are made of the branches and leaves of Trees, and contain three or four Men: For a Decoy they have the skins of Geefe, Bustards, and Ducks, dry'd and fluff'd with Hay, the two feet being made fast with two Nails to a small piece of a light plank, which floats round the Hutt. This place being frequented by wonderful numbers of Geefe, Ducks, Bustards, Teals, and an infinity of other Fowl unknown to the Europeans; when these Fowls see the stuff'd Skins swimming with the Heads erected, as if they were alive, they repair to the same place, and so give the Savages an opportunity of shooting 'em, either flying, or upon the Water; after which the Savages get into their Canows and gather 'em up. They have likewise a way of catching 'em with Nets, stretch'd upon the furface of the Water at the Entries of the Rivers. In a word, we eat nothing but Water-fowl for fifteen Days; after which we refolv'd to declare War against the Turtle-Doves, which are so numerous in Canada, that the Bishop has been forc'd to excommunicate 'em oftner than once, upon the account of the Damage they do to the Product of the Earth. With that view, we imbarqued and made towards a Meadow, in the Neighbourhood of which, the Trees were cover'd with that fort of Fowl, more than with Leaves: For just then 'twas the feason in which they retire from the North Countries, and repair to the Southern Climates; and one would have thought, that all the Turtle-Doves upon Earth had chose to pass thro'

this place. For the eighteen or twenty days that we flay'd there, I firmly believe that a thousand [62] Men might have fed upon 'em heartily, without putting themselves to any trouble. You must know, that through the middle of this Meadow there runs a Brook, upon which I and two young Savages shot several Snipes, Rayles, and a certain fort of Fowl call'd Bateurs de faux, which is as big as a Quail, and eats very deliciously.¹

In the fame place we kill'd fome Musk-Rats, or a fort of Animals which refemble a Rat in their shape, and are as big as a Rabbet. The Skins of these Rats are very much valued, as differing but little from those of Beavers. Their Testicles fmell fo strong of Musk, that no Civet or Antilope that Asia affords, can boast of such a strong and sweet smell. We spy'd 'em in the Mornings and Evenings, at which time they usually appear upon the Water with their Nose to the Windward, and betray themselves to the Huntsmen, by the curling of the Water. The Fouteraux, which are an amphibious fort of little Pole-Cats, are catch'd after the same manner. I was likewise entertain'd upon this occasion, with the killing of certain little Beasts, call'd Siffleurs, or Whistlers, with allusion to their wonted way of whistling or whizzing at the Mouth of their Holes in fair Weather. They are as big as Hares, but somewhat shorter, their Flesh is good for nothing, but their Skins are recom-

¹ Many early travellers speak of the number of wild pigeons (*Ectopistes migratoria*). See *Jesuit Relations*, index. Batteurs de faux are the North American rail (*Porzana Carolina*) — in French, rale de la Caroline. This identification is made by M. Dionne, curator of Laval University, Quebec. — Ed.

mended by their rarity. The Savages gave me an opportunity of hearing one of these Creasures whistle for an hour together, after which they shot it.1 To gratifie the curiofity I had to see fuch diversity of Animals, they made a diligent search for the Holes or Dens of the Carcaioux, and having found fome at the distance of two or three Leagues from the Fen upon which we were posted, they conducted me to the place. At the break of day we planted our felves round the Holes, with our Bellies upon the Ground; and left some Slaves to hold the Dogs a Musket-shot behind [63] us. As soon as these Animals perceiv'd Day-light, they came out of their Holes, which were immediately stop'd up by the Savages, and upon that the Dogs fetch'd 'em up with ease. We saw but two of 'em, which made a vigorous defence against the Dogs, but were ftrangled after a dispute of half an hour. These Animals are not unlike a Badger, only they are bigger, and more mischievous.2 Tho' our Dogs shew'd a great deal of Courage in attacking the Carcaioux, they betray'd their Cowardice the next day in a rencounter with a Porcupine, which we spy'd upon a little Tree. To obtain the pleasure of seeing the Porcupine fall, we cut down the Tree; but neither the Dogs nor we durst go near it: The Dogs only bark'd and jump'd round it; for it darted its long and hard hair like fo many Bodkins, three or

¹ Muskrats (Fiber zibethicus) are widely distributed over the North American continent. The "whistler" is the hoary marmot (Arctomys pruniosus). M. Dionne thinks that "foutereaux" must be mink (Lutreola vison), which is amphibious, preys on fish, and is a foe to the muskrat.—ED.

² Carcajou is the usual Canadian term for the wolverine (Gulo luscus), also called at times the "beaver eater."—ED.

four paces off. At last we pelted it to death, and put it upon the fire to burn off its Darts; after which we scalded it like a Pig, took out the Intrails, and roasted it: But tho' 'twas very fat, I could not relish it so well as to comply with the affertion of the Natives, who alledge, that it eats as well as a Capon or a Partridge.

After the Turtle-Doves had all pass'd over the place, in quest of their Southern retreats, the Savages offer'd to send fome of their number with Canows to conduct me home, before the Rivers and Lakes were frozen over; for themselves were to tarry out for the Elk-hunting; and they imagin'd that the Cold and Hardship attending that Exercise, had made me sick of it the year before. However, we had then a Month good before the commencement of the Frost, and in that interval of time, they proffer'd to entertain me with more diverting Game than any I had feen before. They propos'd to go fifteen or fixteen Leagues further up the Country, affuring me, that they knew of a certain place that had the most advantageous fituation [64] in the World, both for Pleasure and Profit, and that afforded great plenty of Otters, of the Skins of which they mean'd to make a great Cargoe. Accordingly we pull'd down our Hutts, and having imbarqu'd in our Canows, fail'd up the River, till we came to a little Lake of two Leagues in Circumference, at the end of which we faw another greater Lake, divided from this by an Ishmus of 150 Paces in length. We pitch'd our Hutts at the distance of a League from that Ishmus; and some of the Savages fish'd for Trouts, while the rest were imploy'd in laying Traps for the

Otters upon the brinks of the Lake. These Traps are made of five Stakes plac'd in the form of an oblong Quadrangle, fo as to make a little Chamber, the Door of which is kept up, and supported by a Stake. To the middle of this Stake they tye a string which passes thro' a little fork, and has a Trout well fasten'd to the end of it. Now, when the Otter comes on shoar, and sees this bait, he puts above half his Body into that fatal Cage, in order to swallow the Fish; but he no fooner touches, than the string to which 'tis made fast pulls away the Stake that fupports the Door, upon which an heavy and loaded Door falls upon his Reins and quashes him. During our Pilgrimage in that part of the Country, the Savages took above two hundred and fifty Canada Otters; the Skins of which are infinitely prittier than those of Muscovy or Sweden. The best of 'em which are not worth two Crowns in this place, are fold in France for four or five, and fometimes for ten, if they are black and very rough. As foon as the Savages had fet their Traps, they gave orders to their Slaves to go round the Lake every Morning, in order to take out the amphibious Animals. After that they conducted me to the above-mention'd Isthmus, where I was furpriz'd to see a fort of a Park or Fence made of Trees, fell'd one upon another, [65] and interlac'd with Thorns and Branches; with a quadrangular inclosure of Stakes at the end of it, the entry of which was very narrow. They gave me to know, that they used to hunt Harts in that place, and promis'd to divert me with the shew, as soon as the Inclosures were a little mended. In effect, they carry'd me two or three Leagues off, upon

fuch Roads as had nothing on either fide but Fens and Marshes; and after they had dispers'd themselves, some on one hand and some on the other, with a Dog for every Man; I faw a great many Harts running to and again, in quest of places of Safety. The Savage that I kept company with, affur'd me, that he and I had no occasion to walk very fast, because he had took the straightest and the nearest Road. Before us we saw above ten Harts, which were forc'd to turn back, rather than throw themselves into the Marsh, of which they could never get clear. At last, after walking a great pace, and running now and then, we arriv'd at the Park, and found the Savages lying flat upon the Ground all round it, in order to shut up the entry of the stake Inclosure as soon as the Harts enter'd. We found thirty five Harts in the place, and, if the Park had been better fenc'd, we might have had above fixty; for the nimblest and lightest of 'em, skip'd over before they came to enter the Inclosure. We kill'd a great many of 'em, but spar'd the Dams, because they were great with young. I ask'd of the Savages the Tongues and the Marrow of the Harts, which they gave me very readily. The Flesh was very fat, but not delicious, excepting some few bits about the Ribs. But after all, this was not our only Game; for two days after we went a Bear-hunting, and the Savages who fpend three parts of four of their life in Hunting in the Woods, are very dexterous at that Exercise, especially in singling out the Trunks of the Trees upon [66] which the Bears Nestle. I could not but admire their knowledge in that Point, when, as we were walking up and down in a Forest, at the

distance of an hundred Paces one from another, I heard one Savage call to another, Here's a Bear. I askt 'em how he knew that there was a Bear upon the Tree which he knock'd with his Axe; and they all reply'd, that 'twas as eafily diffinguish'd as the print of an Elks foot in the Snow. For five or fix times they never miss'd; for after they had knock'd two or three times upon the Trunk of the Tree, the Bear came out of its hole, and was prefently shot. The Canada Bears are extream black, but not mischievous, for they never attack one, unless they be wounded or fir'd upon. They are so fat, especially in the Autumn, that they can scarce walk: Those which we kill'd were extream fat, but their fat is good for nothing but to be burnt, whereas their Flesh, and, above all, their Feet are very nice Victuals. The Savages affirm, that no Flesh is so delicious as that of Bears; and indeed, I think they are in the right of it. While we rang'd up and down in quest of Bears, we had the pleasure of spying some Martins and wild Cats upon the branches of the Trees, which the Savages shot in the Head to preserve their Skin. But the most Comical thing I faw, was the Stupidity of the Wood-hens, which fit upon the Trees in whole Flocks, and are kill'd one after another, without ever offering to stir. Commonly the Savages shoot at 'em with Arrows, for they say they are not worth a shoot of Powder, which is able to kill an Elk or an Hart. I have ply'd this fort of Fowling in the Neighbourhood of our Cantons or Habitations in the Winter time, with the help of a Dog who found out the Trees by scent, and then bark'd; upon which I approach'd to the Tree, and found the Fowls

upon the Branches. When the thaw came, I went two or three Leagues further [67] up the Lake, in Company with some Canadese, on purpose to see that Fowl slap with its Wings. Believe me, Sir, this fight is one of the greatest Curiofities in the World; for their flapping makes a noise much like that of a Drum all about, for the space of a Minute or thereabouts; then the noise ceases for half a quarter of an Hour, after which it begins again. By this noise we were directed to the place where the unfortunate Moor-hens fat, and found 'em upon rotten mosfy Trees. By flapping one Wing against the other, they mean to call their Mates; and the humming noise that infues thereupon, may be heard half a quarter of a League off. This they do only in the Months of April, May, September, and October; and, which is very remarkable, a Moorhen never flaps in this manner, but upon one Tree. It begins at the break of day, and gives over at nine a Clock in the Morning, till about an hour before Sunset that it flutters again, and continues fo to do till Night: I protest to you, that I have frequently contented my felf with feeing and admiring the flapping of their Wings without offering to shoot at 'em.

Besides the pleasure of so many different sorts of Diversion, I was likewise entertain'd in the Woods with the company of the honest old Gentlemen that liv'd in former Ages. Honest Homer, the amiable Anacreon, and my dear Lucian, were my inseparable Companions. Aristotle too desir'd passionately to go along with us, but my Canow was too little to hold his bulky Equipage of Peripatetick Silogisms: So that he was e'en fain to trudge back to the Jesuits, who vouchsaf'd him a

very honourable Reception. I had a great deal of reason to rid my self of that great Philosopher's Company; for his ridiculous Jargon, and his senseless Terms, would have frighted the Savages out of their wits. Farewell, Sir, I am now arriv'd at once at the end of [68] my Game and my Letter. I have heard no News from Quebec, where they continue to make mighty Preparations for some considerable Enterprise. Time will discover a great many things, an Account of which I mean to transmit to you by the Ships that are to leave this Harbour in the end of Autumn. I conclude with my usual Compliment,

Yours, &c.

LETTER XII.

Dated at St. Helens, over against Monreal, June 8. 1687.

The Chevalier de Vaudreuil arrives in Canada with some Troops.

Both the Regular Troops and the Militia, are posted at St.

Helens, in a readiness to march against the Iroquese

SIR.

HAVE fuch a budget-full of News, that I know not where to begin. I receiv'd Letters but now from Mr. Senelay's Office; by which I have Advice, that Orders are fent to Mr. Denonville to allow me to go for France, upon my private Concerns.² No longer fince than Yesterday, he told me I should have Leave to go after the Campaign is over. My Relations write, that the procuring of this Leave cost 'em a great deal of pains; and that the sooner I come to Paris, 'twill be the better for me.

The Governour arriv'd at Monreal three or four days ago,

¹ St. Helen Island, in the St. Lawrence opposite Montreal, was named by Champlain in honor of his wife. It was the seigniory of Jacques Le Moyne, sieur de Ste. Hélène, second son of Longueuil, who distinguished himself in the opening of Frontenac's War, and fell at the siege of Quebec (1690). The island, where the troops rendezvoused for Denonville's expedition, is now a public park. — ED.

² Jean Baptiste Colbert, marquis de Seignelay, eldest son of the great Colbert, succeeded his father (1683) as minister of the marine, which office he administered until his death in 1690. The colonies were controlled by this department of the French administration.—ED.

with all the Militia of the Country, who lie now incamp'd along with our Troops in that Island. Mr. D'Amblemont has been at Quebec this Month, with five or fix fecond Rate Ships, having [69] fail'd from Rochel thither in 28 days. He brought over with him ten or twelve Companies of Marines, who are to guard the Colony while we invade the Iroquese Country.1 'Tis faid, that last Year Mr. Denonville sent several Canadese, that were known and esteem'd by the Savages, our Allies, who live upon the Banks of the Lakes and the adjacent Countries, with Orders to engage 'em to favour our Defign of extirpating the Iroquese. In the Winter he made Magazines of Ammunition and Provisions, and now he has fent feveral Canows, laden with Provisions, to Fort Frontenac, and given Orders for the building of an infinite number of fuch Boats as I describ'd in my fourth Letter, for the Transporting of our twenty Companies of Marines. The Militia who are incamp'd in this Island along with our Troops, make fifteen hundred Men, and are join'd by five hundred of the converted Savages that live in the Neighbourhood of Quebec and the Island of Monreal. The Chevalier Vaudreuil, who is come from France to Command our Troops, is refolv'd to appear in the Field, notwithstanding the Fatigue of his Passage to Canada2: and the

¹ D'Amblemont commanded the royal ships sent out with reinforcements. There were now about sixteen hundred regular troops in the colony. — ED.

² Philippe de Rigaud, Chevalier de Vaudreuil, came to Canada in 1687 as commander of the king's regiment. Three years later he married a Canadian, and permanently threw in his fortunes with the colony. His services were of sufficient value to secure him a marquisate (1702), when he was appointed governor to succeed Callières, an office held until his death in 1726. His son was the last French governor of Canada. — Ed.

Governour of Monreal is of the same mind. Mr. de Champigni, the Intendant of this Country, went from hence to Fort Frontenac two days ago. The day after to morrow, Mr. de Denonville means to march at the Head of his little Army, being accompany'd with an ancient Iroquese, that is very much respected by the five Cantons. The History and various Adventures of this old Gentleman, are too tedious to bear a Relation in this place. Every body is apprehenfive that this Expedition will prove as successes as that of Mr. de la Barre: And if their Apprehensions are not disappointed, the King lays out his Money to no purpose. For my own part, when I reflect upon the Attempt we made three Years ago, I can't but think it impossible for us to succeed. Time will discover the Confequences of [70] this Expedition; and perhaps we may come to repent, tho' too late, of our complying with the Advice of some Disturbers of the Publick Peace, who project to enlarge their private Fortunes in a general Commotion. I lay this down for an uncontested Truth, that we are not able to destroy the Iroquese by our selves: besides, what occasion have we to trouble 'em, fince they give us no Provocation? However, let the Event be what it will, I shall not fail upon my Return to transmit you a Journal of our Actions, unless it be, that I embarque for Rochel, and deliver it my felf: In the mean time, believe me to be,

SIR,

Yours, &c.

LETTER XIII.

Dated at Niagara, Aug. 2. 1687.

Representing the unfavourable Issue of the Campaign made in the Iroquese Country; the Discovery of an Ambuscade; and the issuing of Orders for the Author to march with a Detachment to the great Lakes.

SIR,

I has been a Maxim in all Ages, That the Events of things are not always answerable to Mens Expectations: When Men form to themselves a promising prospect of compassing their Ends, they frequently meet with the mortification of seeing themselves disappointed. This I speak by way of application to my self; for instead of going for France, pursuant to the Contents of the Letter I writ to you [71] two Months ago, I am now oblig'd to straggle to one End of the World, as you'll find by the following Journal of our Expedition.

We broke up from St. Helens much about the time I spoke of in my last. Mr. de Champigni went before us with a strong Guard, and arriv'd in a Canow at Fort Frontenac, eight or ten days before we came up. As soon as he arriv'd, he sent two or three hundred Canadese to surprise the Villages of Kente and Ganeousse, which lie at the distance of seven or eight Leagues

from the Fort, and are inhabited by a fort of Iroquese, that deferv'd no other Usage than what they met with. Our Canadefe had no great difficulty in mastering them; for they surpris'd 'em when they least thought of any Alarm, and brought 'em Prisoners to Fort Frontenac, where they were tied to Posts with Cords round their Necks, Hands, and Feet. We arriv'd at the Fort on the first of July, after the encountering of several Difficulties among the Water-falls, Cataracts, and Currents. that I formerly describ'd to you in my Account of Mr. de la Barre's Expedition. We were more perplex'd in this Voyage than the former; for our Boats were fo heavy, that we could not transport 'em over Land as we did the Canows, but were oblig'd to drag 'em up through the impracticable Passes with the force of Men and Ropes. Immediately upon our Debarquing, I went straight to the Fort, where I saw the miserable Prisoners in the abovemention'd Posture. The fight of this piece of Tyranny fill'd me at once with Compassion and Horror; but in the mean time the poor Wretches fung Night and Day, that being the customary Practice of the People of Canada when they fall into the hands of their Enemies. They complain'd, 'That they were betray'd without any ground; 'that in compensation for the care they had took ever fince 'the Peace to furnish the Garrison with Fish and Venison, they 'were bound and [72] tied to Posts, and whip'd in such a 'manner, that they could neither fleep, nor guard off the Flies; 'that the only Requital they met with for procuring to the ' French a Commerce in the Skins of Beavers and other Ani-'mals, was, to be doom'd to Slavery, and to fee their Fathers,

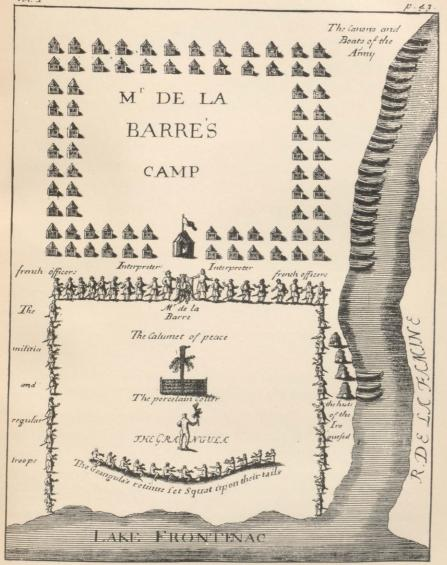
'and the ancient Men of their Country, murder'd before their 'eyes. Are these the French, said they, that the Jesuits cry'd 'up so much for Men of Probity and Honour? Even the 'cruellest fort of Death that Imagination it self can reach, 'would be nothing to us in comparison with the odious and 'horrible Spectacle of the Blood of our Ancestors, that is shed 'fo inhumanely before our eyes. Affuredly, the five Villages 'will revenge our Quarrel, and entertain an everlasting and 'just Resentment of the tyrannical Usage we now meet with.' I made up to one of these Wretches that was about five and twenty Years old, and had frequently regal'd me in his Hutt, not far from the Fort, during my fix Weeks Service in that Place in the Year of Mr. de la Barre's Expedition. This poor Man being Master of the Algonkin Language, I gave him to know, that I was heartily griev'd to fee him in that difmal Posture; that I would take care to have Victuals and Drink convey'd to him twice a day, and would give him Letters for my Friends at Monreal, in order to his being us'd more favourably than his Companions. He reply'd, That he faw and was very well acquainted with the Horror that most of the French were affected with, upon the view of the Cruelty they underwent; and, that he fcorn'd to be fed, or us'd more civily than his Fellow Prisoners. He gave me an account of the manner in which they were furpris'd, and how their Ancestors were masfacred; and truly, I do not believe that any one can be touch'd with more cutting and bitter Reflexions than this poor Man was, when he recounted the many Services he had done the French, during [73] the whole course of his Life: At last, after


many Sighs and Groans, he bow'd down his Head, and wrap'd himself up in Silence. Quaque potest narrat, restabant ultima slevit. But this was not the only thing that affected me, when I beheld the misery of these innocent Creatures: I saw some young Savages of our side burn their Fingers with Fire in their lighted Pipes; which provok'd me to thresh'em soundly: but I was severely reprimanded for my pains, and consin'd to my Tent for sive or six days, where I only repented that I had not dealt my blows in a double measure. These Savages resented the matter so highly, that they ran presently to their Hutts, and slew to their Fusees, in order to kill me. Nay, all that could be done was scarce sufficient to appease 'em; for the Dispute came to that heighth, that they would have left us, if

|| Among the Savages, drunken Perfons are always excus'd: for, the Bottle attones for all Crimes. it had not been that our Men affur'd 'em I was || drunk, that all the French were prohibited to give me either Wine or Brandy, and that I should certainly be imprison'd as soon as the Campaign were over. How-

ever, the poor Wretches, the Prisoners, were carried to Quebec; from whence they are to be sent to the French Galleys. Much about that time, the Sieur de la Forest, one of the Mr. de la Salle's Officers, arriv'd at the Fort in a great Canow, being conducted

¹ For the treacherous action of Denonville in seizing these friendly Iroquois, reprisals were made on the colony. See Parkman, Frontenac, pp. 167-183. Thirty-six were shipped to France as the first installment for the royal galleys. See Jes. Rel., lxiii, p. 281. The remnant that survived were reprieved and sent back under Frontenac's care (1689). See list in Collection de Manuscrits relatifs à la Nouvelle France (Quebec, 1883), i, p. 454. The French edition of Lahontan gives a more extended and vivid narration of his own peril upon this occasion.—ED.





thither by eight or ten Coureurs de Bois.¹ He gave Mr. de Denonville to understand, that a Party of the Illinese and the Oumamis waited for the Hurons and the Outaouas at the Lake of St. Claire, in order to joyn 'em, and to march with joint Forces to the River of the Tsonontouans, that being the place of their general Rendezvous.² He added, that in the Lake of the Hurons near Missilimakinac, Mr. de la Durantais,³ assisted by the Savages, our Allies, had taken an English Company conducted by some Iroquese, who had sifty [74] thousand Crownsworth of Goods in their Canows, to be dispos'd of in exchange

¹ François Dauphine, sieur de la Forest, was one of La Salle's trusted lieutenants. Born in 1648, he arrived in the colony with his chief (1675), who left him (1678) in charge of Fort Frontenac. Thence he was summoned (1680-81) to accompany La Salle and carry succor to Illinois. In 1683, his fort was treacherously seized by La Barre, La Forest being offered the command if he would forsake La Salle's interests. He preferred to seek redress in France, where an order was issued restoring all to him, in trust for his absent chief. In 1685, he was relieved of Fort Frontenac, and joined Tonty in Illinois, whence he issued to aid this expedition. In 1690 La Forest and Tonty received a grant of Fort St. Louis, in Illinois; this being revoked in 1702. La Forest then became La Mothe's lieutenant at Detroit, and in 1710 was appointed commandant of this post, which position he held until 1714, dying at Boucherville five years later.—ED

² As the sequel shows, the rendezvous was at Irondequoit Bay, Monroe County, N. Y. The "River of the Tsonontouans" was Irondequoit Creek, a highway toward the towns of that nation.—Ed.

³ Olivier Morel de la Durantaye, born at Nantes in 1641, came to Canada with the regiment de Carignan. A brief contemporary biography (Can. Arch., 1899, Supp., p. 26) is as follows: "In 1662, ensign; in 1665, captain; in 1663, commandant over the Ottawa country by order of the Court; in 1689, captain on halfpay in Canada; in 1694, captain enpied in that country, where he has settled. A good officer. An honest man; ready for any service; entitled to a company." After retiring from his command at Mackinac (1683–89), he aided in Frontenac's War, and was esteemed the first soldier in the colony. He died in 1717, leaving descendants who still live in Canada.—ED.

with the Nations that dwell upon these Lakes: as also, That Mr. Dulbut had taken another English Convoy, being affisted by the Coureurs de Bois, and the Savages, who had shar'd the former Capture; and that he had kept the English and Iroquese as Prisoners, as well as their Commander, who was call'd Major Gregory. In fine, he represented to Mr. de Denonville, that 'twas high time for him to set out from Fort Frontenac, if he mean'd to appear at the general Rendezvous, where the Auxiliary Troops sent from the Lakes would arrive very speedily. The next day, being the 3d of July, the Sieur de la Forest embarqued again for Niagara, and steer'd to the North-side of the Lake. At the same time we embarqued, and stood to the opposite side of the Lake, being savour'd by the Calms which in that Month are very common.

By good luck, our whole Body arriv'd almost at one and the same time in the River of the *Tfonontouans*; and upon that occasion, the Savages, our Allies, who draw Predictions from the most trisling Accidents, shew'd their wonted Superstition in taking this for an infallible Presage of the utter Destruction of the *Iroquese*: tho' after all they prov'd false Prophets, as you will find by the sequel of this Letter. The same Night that we Landed, we hawl'd our Canows and Boats out of the Water, and set a strong Guard upon 'em. This done, we

¹ For an account of the capture of the English and Dutch traders commissioned by Dongan, see Parkman, Frontenac, pp. 145-147; N. Y. Colon. Docs., ix, pp. 318-322, 363. Colonel Patrick MacGregory emigrated with a colony from Scotland to Maryland, in 1684; later, he removed to New York and engaged in the Indian trade. He was released from imprisonment and sent back to New York in the autumn of 1687, and next year was employed against the Indians in Maine. He was killed during the Leisler rebellion in New York, 1691.—ED.

built a Fort of Stakes or Pales, where we left the Sieur Dorvillers with four hundred Men to guard our Shipping and Baggage.1 The next day, a young Canadese, call'd Fontaine Marion was unjustly shot to death. His case stood thus: Having travell'd frequently all over this Continent, he was perfectly well acquainted with the Country, and with the Savages of Canada; and after the doing of feveral good Services to the King, defir'd Leave from the Governour general to continue [75] his Travels, in order to carry on fome little Trade: but his Request was never granted. Upon that he refolv'd to remove to New England, the two Crowns being then in Peace. The Planters of New England gave him a very welcome Reception; for he was an active Fellow, and one that underflood almost all the Languages of the Savages. Upon this Confideration he was employ'd to conduct the two English Convoys I spoke of but now, and had the Misfortune to be taken along with them. Now, to my mind, the Usage he met with from us was extream hard; for, we are in Peace with England: and befides, that Crown lays Claim to the Property of the Lakes of Canada.

The next Day we began our March towards the great Village of the *Tfonontouans*, without any other Provisions than ten Biskets a Man, which every one carry'd for himself.²

¹ François Chorel, sieur de St. Romain dit d'Orvilliers, was born near Lyons in 1639, came to Canada about 1660, and was prominent in military affairs in the colony until his death in 1709. Denonville placed him in charge of Fort Frontenac (1685–87), and he commanded in person one division of his expedition.—ED.

² The great village of the Seneca was situated in Ontario County, just south of the present town of Victor. See map in Cayuga County Historical Society Collections, iii, and Jes. Rel., li, p. 293.—ED.

We had but feven Leagues to march in a great Wood of tall Trees, upon a smooth even Ground. The Coureurs de Bois, with a Party of the Savages, led the Van, and the rest of the Savages brought up the Rear, our Regular Troops and our Militia being posted in the middle. The first Day the Army march'd four Leagues, and the advanc'd Guards made no Discovery. The second Day our advanc'd Parties march'd up to the very Fields of the Village without perceiving any thing, tho' they past within a Pistol-shot of five hundred Tsonontouans, who lay flat upon the Ground, and fuffer'd 'em to pass and repass without molestation. Upon their Intelligence we march'd up with equal Precipitation and Confusion, being bouy'd up with the Apprehenfion that the Iroquese had fled, and that at least their Women, Children, and superannuated Perfons would fall into our hands. When we arriv'd at the bottom of the Hill upon which the Ambuscade was plac'd, at the distance of a quarter of a League from the Village, they began to raife their wonted Cry, which [76] was follow'd by the firing of fome Muskets. Had you but feen, Sir, what Diforder our Troops and Militia were in amidst the thick Trees, you would have joyn'd with me, in thinking that feveral thousands of Europeans are no more than a sufficient number to make head against five hundred Barbarians. Our Battalions were divided into straggling Parties, who fell in to the right and left, without knowing where they went. Inflead of firing upon the Iroquese, we fir'd upon one another. 'Twas to no purpose to call in the Soldiers of such and such a Battalion, for we could not fee thirty Paces off: In fine, we were fo

disorder'd, that the Enemy were going to close in upon us with their Clubs in their hands; when the Savages of our fide having rally'd, repuls'd the Enemy, and pursu'd 'em to their Villages with fo much fury, that they brought off the Heads of eighty, and wounded a great many. In this Action we lost ten Savages, and a hundred French: We had twenty or two and twenty wounded, in which number was the good Father Angeleran the Jesuit, who receiv'd a Musket-shot in those Parts which Origen chose to lop off, in order to qualify himself for instructing the Fair Sex without the disturbance of Passion, or the danger of Scandal. When the Savages brought in the Heads of their Enemies to Mr. de Denonville, they ask'd him why he halted, and did not march up? He made Answer, That he could not leave his wounded Men behind, and that he thought it proper to encamp, that the Surgeons might have time to drefs their Wounds. To obviate this Pretence, the Savages offer'd to make Litters for the transporting of 'em to the Village that lay but a little way off. But our General did not approve of their Advice; upon which, notwithstanding his Remonstrances, they drew up into a Body, and tho' they confifted of ten different Nations, agreed in a joynt Resolution of pursuing their Enemy, in hopes of taking, at [77] least their Women, their Old-men, and their Children.

¹ Father Jean Enjalran (born in 1639) came to Canada in 1676, and the following year was sent to the Ottawa mission at Mackinac, where he remained until 1688, acting as superior of Ottawa missions for the last seven years. He had been instrumental in persuading the savages to join this expedition. The next year (1688) he went to France, but was again in Canada until 1701, when he returned to his native land for the last time, and died there in 1718.—ED.

Our General being acquainted with their Resolution, gave 'em to know, that he earnestly defir'd they would rest for one day, and not depart from his Camp, and that the next day he would burn their Villages, and starve 'em to Death by spoiling their Crops. But they took this Compliment so ill, that most of 'em return'd to their own Country; remonstrating, 'That 'the French came out to fetch a Walk, rather than to wage 'War, fince they would not take the Advantage of the best 'Opportunity in the World: That their Ardour, like a flash 'of Fire, was extinguish'd as soon as kindled: That 'twas a 'fruitless Adventure, to draw together so many Warriours, 'from all Parts, to burn fome Hutts of Bark, that the Enemy 'could rebuild in four days: That the Tsonontouans did not 'matter the spoiling of their Corn, for that the other Iroquese 'Nations were able to fupply 'em: And in fine, That fince 'they had joyn'd the French twice together to no purpose, 'they would never trust 'em for the future, in spite of all the Remonstrances they could make.' Some are of the opinion, that Mr. de Denonville ought to have gone farther; and others affirm, that 'twas impossible for him to do more than he did. For my part, I shall not venture upon any Decision of the matter; those who sit at the Helm are most liable to be perplex'd. To pursue the bare matter of Fact; we march'd next day to the great Village, and carry'd our wounded Men upon Litters: but we found nothing there but Ashes; for the Iroquese had burnt the Village themselves, by way of Precaution. Then we spent five or fix days in cutting down the Indian Corn with our Swords. From thence we march'd to the two little Villages

of the *Thegaronbies* and the *Danoncaritaoui*, which lay about two or three Leagues off.¹ Having done the like Exploits there, we return'd to the Lake fide. In all these Villages we [78] found plenty of Horses, black Cattel, Fowl, and Hogs. All the Country round afforded us a very charming, pleasant, and even Prospect. The Forests thro which we march'd were replenish'd with Oak, Wall-nut, and wild Chesnut-Trees.

Two days after we imbarqu'd for Niagara, which lay thirty Leagues off, and arriv'd there in four days. As foon as the Troops had debarqu'd, we imploy'd 'em in making a Fort of Pales with four Bastions, which was finish'd in three days.² Here we mean to leave 120 Soldiers under the command of Mr. des Bergeres, with Ammunition and Provisions for eight Months.³ The Fort stands on the South side of the Streight of Herriè Lake, upon a Hill; at the foot of which, that Lake stalls into the Lake of Frontenac. Yesterday the Savages our

¹ These villages were in the vicinity of Honeoye Falls, Monroe County, N. Y. See Hawley, "Jesuit Missions among the Senecas," in Cayuga Co. Hist. Soc. Collections, iii, pp. 25, 26.— Ed.

² It had long been a favorite plan of the leaders of New France to place a fort at Niagara, and thus intercept the fur-trade which passed through the Great Lakes to the Iroquois and English. La Salle built a block house on this site in 1679, which was destroyed by the Senecas; see Hennepin, New Discovery. Dongan (1686) complained that Denonville was planning to build "a fort at Ohinagero on this side the lake, within my Master's territoryes without question." N. Y. Colon. Docs., iii, p. 455. Denonville ordered the demolition of this fort, Sept. 15, 1688. A permanent French fort was begun on this site in 1726, being captured by the English (1759), and later surrendered to the Americans (1796). See Severance, Old Trails on the Niagara Frontier (Buffalo, 1899).—ED.

³ Chevalier de Troyes was left first in command at this fort, where he died in the following year. See N. Y. Colon. Docs., ix, pp. 335, 368, 396. Raymond Blaise des Bergères, sieur de Rigauville, was captain of a company stationed at Niagara; later he was major at Three Rivers. His son commanded at Niagara (1732–36).—ED.

Allies took leave of Mr. de Denonville, and made a Speech after their usual manner; in which, among other things, they infinuated, That they were pleas'd to fee a Fort fo conveniently plac'd, which might favour their retreat upon any Expedition against the Iroquese; That they depended upon his promise, of continuing the War till the five Nations should be either destroy'd or disposses'd of their Country; That they earnestly defir'd that part of the Army should take the Field out of hand, and continue in it both Winter and Summer, for that they would certainly do the same on their part; and in fine, That for as much as their Alliance with France was chiefly grounded upon the promises the French made of listening to no Proposals of Peace, till the five Nations should be quite extirpated; they therefore hop'd they would be as good as their Word; especially confidering that a Cessation of Arms would sully the honour of the French, and infallibly difengage their Allies. Mr. de Denonville gave them fresh assurances of his intention to carry on the War, in spite of all the efforts of the Iroquese; and in a [79] word, protested that he would prosecute this defign so vigorously, that in the end these Barbarians should be either quite cut off, or oblig'd to shift their Seats.

The General call'd for me that very day, and acquainted me, that in regard I understood the Language of the Savages, I was to go with a Detachment to cover their Country purfuant to their Request. At the same time he assur'd me, he would inform the Court of the Reasons that mov'd him to detain me in Canada, nothwithstanding that he had orders to give me leave to go home. You may easily guess, Sir, that I

was thunderstruck with these News, when I had fed my self all along with the hopes of returning to France, and promoting my Interest, which is now so much thwarted. However, I was forc'd to be contented; for the greater Power bears the sway all the World over. Pursuant to my orders, I made all suitable preparations for my Voyage, without loss of time. I took leave of my Friends, who fingled out the best Soldiers for me; and made me Prefents of Cloaths, Tobacco, Books, and an infinity of other things, that they could spare without any inconveniency, because they were then upon their return to the Colony, which affords every thing that one can defire. By good luck, I brought my Aftrolabe with me from Monreal, which will enable me to take the Latitudes of this Lake, and to make several other useful Observations; for in all appearance, I shall be out two years or such a matter. The Men of my Detachment are brisk proper fellows, and my Canows are both new and large. I am to go along with Mr. Dulbut, a Lions Gentleman, who is a Person of great Merit, and has done his King and his Country very confiderable Services. Mr. de Tonti makes another of our Company1; and a Company of Savages is to follow us. Mr. de Denonville will fet out [80]

¹ Henry de Tonty was a Neapolitan, whose father invented the insurance system called from his name, "tontine." Tonty entered the French service at the age of eighteen, and won distinction in the army, where he lost one of his hands. In 1677 he met La Salle, and embarked on his enterprise of discovery, accompanied him to the Illinois, and there took command of Fort St. Louis. After La Salle's death this fort was granted to Tonty and La Forest as a seigniory, and there for ten years or more they held command. Tonty assisted Cadillac in founding Detroit (1701), after which he was ordered to aid Iberville in Louisiana, where he died of yellow fever in 1704. See Legler, "Henry de Tonty," Parkman Club Papers (Milwaukee, 1896).—ED.

for the Colony by the North fide of the Lake of Frontenac, in two or three days. He defigns to leave at Fort Frontenac, a number of Men and Ammunition equal to what he leaves here. I herewith transmit some Letters for my Relations, which I beg you would convey to their Hands. If I meet with any opportunity, I'll send you a Journal of my Voyage the next year. In the mean time, I am,

SIR,

Yours, &c.

LETTER XIV.

Dated at Missilimakinac May 26. 1688.

The Author leaves Niagara, and has an Incounter with the Iroquese at the end of the Land-Carriage. The after part of his Voyage. A Description of the Country. He arrives at Fort St. Joseph in the Mouth of the Lake of Hurons. A Detachment of the Hurons arrive at the same place. After an Ingagement, they set out for Missilimakinac. A strange Adventure of Mr. de la Salle's Brother. Missilimakinac describ'd.

SIR,

I AM at a loss to determine whether 'tis owing to Stupidity, or greatness of Mind, that the loss of my Estate, which I infallibly foresee, do's not at all affect me. Your Letter is but too shrewd a confirmation of my Prophecy: However, I cannot but pursue your seasonable advice in writing to Court; [81] in the meantime suffer me to satisfie my promise, in presenting you with a relation of my Voyages.

I imbarqued at Niagara August 3. on board a Canow mann'd with eight Soldiers of my Detachment; and after running three Leagues against the Current of the Streight, came that same day to the place where the Navigation stops. There I met with the Sieur Grisolon de la Tourette, Brother to Mr. Dulbut, who had ventur'd to come from Missilimakinac with a

fingle Canow to joyn the Army.1 The 4th we commenc'd our great Land-Carriage to the Southward, being oblig'd to transport our Canows from a League and a half below the great Fall of Niagara, to half a League above it. Before we got at any beaten or level Path, we were forc'd to climb up three Mountains, upon which an hundred Iroquese might have knock'd us all on the head with Stones.2 While we were imploy'd in this transport Service, we were alarm'd twice or thrice; which caution'd us to keep a ftrict guard, and to transport our Baggage with all possible Expedition: Nay, after all our precautions we were forc'd to leave one half of our Baggage about half way, upon the discovery of a thousand Iroquese that march'd towards us. Do you judge, Sir, if we had not fome reason to be alarm'd; and whether we would stand to Sacrifice all to the natural principle of Self prefervation; tho' indeed we were in danger of losing our Lives as well as our Baggage: for we had not imbarqued above the Fall half a quarter of an hour, when the Enemy appear'd upon the Streight fide. I affure you, I 'scap'd very narrowly; for about a quarter of an hour before, I and three or four Savages had

¹ Claude Greysolon de la Tourette, younger brother of Duluth, assisted him in all his adventures, and ably seconded his measures. In 1678 he accompanied him to the upper country, and when Duluth built the fort on Lake Nipigon (1683), he named it La Tourette and placed his brother in charge. Their uncle patron bequeathed his possessions to the younger nephew in 1691, and at the time of Duluth's death, La Tourette was living in Lyons, France. The report which he made to Denonville after this encounter with Lahontan, is found in N. Y. Colon. Docs., ix, p. 343.—ED.

² For a description of the "three Mountains," which are the three levels of the cliff above Lewiston, see Parkman, La Salle, p. 132, note. Hennepin first described the portage path; see New Discovery, pp. 103, 104, 324.—Ed.

gone five hundred paces out of our Road, to look upon that fearful Cataract; and 'twas as much as I could do, to get at the Canows before they put off. To be taken by fuch cruel Fellows, [82] was to me no trifling thing.

Il morir e niente, ma il vivere brugiando & troppo. To die is nothing, but to live in the midst of Fire * is too much.

*The Prisoners taken by the *Iroquese* are frequently burnt.

As for the Waterfall of Niagara; 'tis feven or eight hundred foot high, and half a League broad. Towards the middle of it we defcry an Island that leans towards the Precipice, as if it were ready to fall. All the Beasts that cross the Water within half a quarter of a League above this unfortunate Island, are suck'd in by force of the Stream: And the Beasts and Fish that are thus kill'd by the prodigious fall, serve for food to sifty Iroquese, who are setled about two Leagues off, and take 'em out of the water with their Canows. Between the surface of the water that shelves off prodigiously, and the foot of the Precipice, three Men may cross in a breast without any other dammage, than a sprinkling of some sew drops of water.¹

To return to the Story of the thousand Iroquese; I must tell you, that we cross'd the Streight with all the vigour we were

¹ The first allusion to Niagara Falls is found in the account of Cartier's voyage, in 1535. Champlain heard many relations of the falls from the Indians, but never saw them in person. Hennepin's appears to be the first detailed description by an eye witness; but he characteristically exaggerates the height and noise of the cataract. See New Discovery, pp. 54-56, with illustration.

The Seneca village mentioned by Lahontan must have been a temporary camp. The Senecas lived east of Genesee River until after Denonville's expedition, and had no permanent village near Niagara until a number of years later. — Ep.

masters of, and after rowing all Night, arriv'd next Morning at the mouth of the Lake, which appear'd to be indifferent rapid. Then we were fecure from all danger, for the Iroquefe Canows are fo dull and large, that they cannot fail near fo quick as those made of Birch-bark. The former are made of Elm-bark, which is very heavy, and their form is very aukard; for they are so long and broad that thirty Men row in them, two abreast, whether fitting or standing, and the sides are so low, that they dare not venture 'em upon the Lakes, tho' the wind be very flack. We coafted along the North-Coast of the Lake of Erie, being favour'd by the Calms, which are in a manner constant in that season, especially in the Southern Countries. Upon the brink of this Lake we frequently faw [83] flocks of fifty or fixty Turkey's, which run incredibly fast upon the Sands: And the Savages of our Company kill'd great numbers of 'em, which they gave to us in exchange for the Fish that we catch'd. The 25th we arriv'd at a long point of Land which shoots out 14 or 15 Leagues into the Lake; and the heat being excessive, we chose to transport our Boats and Baggage two hundred paces over-land, rather than coast about for thirty five Leagues.1 Septemb. 6. We enter'd the Streight of the Lake of Huron, where we met with a flack Current of half a League in breadth, that continued till we arriv'd in the Lake of St. Claire, which is twelve Leagues in Circumference. The 8th of the same Month we steer'd on to the other end, from whence we had but fix Leagues to run against the stream,

¹ Long Point, Lake Erie, which Hennepin called "Cape St. Francis." - ED.

till we arriv'd in the Mouth of the Lake of Hurons, where we landed on the 14th. You cannot imagine the pleasant profpect of this Streight, and of the little Lake; for their banks are cover'd with all forts of wild Fruit-Trees. 'Tis true, the want of Agriculture finks the agreeableness of the Fruit; but their plenty is very furprifing.1 We fpy'd no other Animals upon the shoar, but Herds of Harts, and Roe-bucks: And when we came to little Islands, we scour'd 'em, in order to oblige these Beasts to cross over to the Continent, upon which they offering to swim over, were knock'd on the head by our Canow-men that were planted all round the Islands. After our arrival at the Fort, of which I was order'd to take possesfion, Mr. Dulbut and Mr. de Tonti had a mind to rest themfelves for some days, as well as the Savages that accompany'd us. This Fort, which was built by Mr. Dulbut, was Garrison'd upon his own charges by the Coureurs de Bois, who had taken care to fow in it some Bushels of Turkey-Wheat, which afforded a plentiful Crop, that prov'd of great use to me.2

¹ Hennepin says that he named Lake St. Clair, and gives its Iroquois name as "Otsi Keta." All early travellers remark on the beauty of the landscape and the abundance of wild fruit in the vicinity of Detroit. See Wis. Hist. Colls., xvi, pp. 129, 366.—Ed.

² It was part of Denonville's plan to bar the English from the upper lakes by erecting a fort at Detroit River. Accordingly in 1686 he sent word to Duluth to proceed thither and erect a stockade. In the autumn of that year, Duluth collected fifty coureurs des bois, and built the post, which he named Fort St. Joseph—not on the site of Detroit, but where St. Clair River flows from Lake Huron, apparently near the present Fort Gratiot, Michigan. See N. Y. Colon. Docs., ix, pp. 300, 302. A contemporary description says: "Our Fort covers a square of one Arpent in extent, without the Bastions, and is very advantageously Situated on an Eminence, separated from the River by a gentle slope of about forty paces, which forms a very pleasant

The Garrison surrendred their Post very [84] chearfully to my Detachment; and then purfued their Commerce with our Savages, for every one had leave to go where he pleas'd. This gave me an opportunity of fending two Canows under a guard of Soldiers, to dispose of a great Roll of Tobacco of 200 weight, that Mr. Dulbut had kindly presented me with; for that honest Gentleman inform'd me, that my Soldiers might eafily purchase Corn in exchange for Tobacco, sooner than for any other Commodities. I am oblig'd to him as long as I live; but I am much affraid, the Treasurer of the Navy will make him no better compensation for this piece of Service, than for a thousand other disbursements upon the King's account. The Soldiers I fent with the Tobacco, return'd in the latter end of November, and brought with 'em the Reverend Father Avenau the Jesuit, who found no occasion to trouble himself with preaching up Abstinence from Meat in the time of Lent.1 They brought advice, that a Party of the Hurons being prepar'd to march out of their Villages, to attack the Iroquese Beaver-hunters, would speedily repair to the Fort to rest themselves. In the mean time I waited with impatience

Glacis [parapet]. Care has been taken to place it at the narrowest part of the River, which is here a gunshot in width." Wis. Hist. Colls., xvi, p. 128. The further history of Fort St. Joseph, which Lahontan was to command, is related by him.

[&]quot;Turkey wheat" is maize or Indian corn, so called from a vague notion that it was first found in Turkey. — ED.

¹ Father Claude Aveneau came to Canada in 1685, and was assigned next year to the Ottawa mission at Mackinac. One would judge from Lahontan's remark that this missionary acted as chaplain of Fort St. Joseph throughout the winter of 1687–88. He passed the remainder of his life in the West, for many years serving in the Miami mission, and finally dying at Quebec in 1711. — ED.

for the arrival of one Turcot,1 and four more of the Coureurs de Bois, who were to come to me in the beginning of December, along with some other Huntsmen that Mr. de Denonville had promis'd to fend me: But hearing nothing of 'em, and our Commons being at that time very short, I should have been very much pinch'd, if four young Canadese who were expert Huntsmen, had not tarry'd with me all Winter. The abovemention'd Party of the Hurons arriv'd Decemb. 2. being headed by one Saentsouan, who left me his Canow and his Baggage, to keep till he return'd; for he could not possibly continue his Navigation longer, upon the account that the furface of the water began then to be cover'd with Ice. These Savages chose to march [85] over-land to the Fort of Niagara, where they expected to receive intelligence before they enter'd the Country of the Iroquese. They march'd ten days, i. e. fifty Leagues, without feeing one Soul. But at last their Scouts perceiv'd the foot-steps of some Huntsmen, which they trac'd at a great pace for a whole Night, the Snow being then a foot deep. Towards the break of day they return'd, and gave notice to their Fellow-Adventurers, that they had discover'd fix Hutts, with ten Men lodg'd in each of 'em. Upon this Intelligence the whole party made a halt, in order to paint their faces, to prepare their Arms, and to concert proper Measures. The attack was so form'd, that two Men made

¹ A habitant by this name was captured by the Iroquois in 1652. As coureur des bois, he was accused of taking refuge among the English to escape his crimes—
N. Y. Colon. Docs., ix, p. 133. He appears to have been pardoned and again received in favor by the French authorities.—ED.

foftly up to the two doors of the Hutts with their Clubs in their Hands, to knock down any one that offer'd to come out, while the rest were imploy'd in firing their pieces. And the Action was crown'd with wonderful Success; for the Iroquese being furpriz'd and shut up in their bark Prisons, there was but two out of fixty four that made their escape; and these two being naked and deftitute of Fire-Arms, could not but perish in the Woods. Three of the Hurons indeed were kill'd upon the spot, but to attone for that loss, the Agresfors carry'd off fourteen Prisoners, and four Women. This done, they march'd back to my Fort with all possible Expedition. Among the Captive Slaves, there were three who had made part of the number of the 1000 Iroquese that thought to have surpris'd us the year before, when we were imploy'd in the great Land-Carriage at Niagara. They gave us to understand, that the Fort of Niagara was block'd up by eight hundred Iroquese, who mean'd to appear before my Post without any delay. This troublesom piece of news gall'd me to the last degree, for fear of being reduc'd to extremities; and with that view I was a very nice Husband of what Corn I had [86] left. I was not apprehensive of being attack'd by 'em, for the Savages never fight fairly, neither do they ever attempt to pull up Palissadoes; but I was affraid that they would starve us out by cramping our Huntsmen in their due range. However, the Hurons continuing fifteen days in my Fort to refresh themfelves, I us'd the precaution of ingaging them to affift my Huntsmen in providing Meat: But as soon as they took leave of me in order to return home, our hunting was at an end and the Gates were kept shut.

At last, finding that my Provisions were almost out, I refolv'd to go to Missilimakinac, to buy up Corn from the Hurons and the Outaquans.1 Accordingly, having left fome Soldiers to guard the Fort in my absence, I imbarqu'd with the rest of my Detachment on the first of April, with a gentle South-East Gale; by the help of which we infensibly cross'd the Bay of Saguinan. That little Gulf is fix hours over, and in the middle of it there are two little Islands, which afford a very feafonable shelter when a wind arises in the crossing over. Before you have cross'd this Bay, the Coast is all a long full of Rocks and Shelves, one of which that I faw was fix Leagues broad: But above it the Coast is clean and low, especially towards the Sand-River, which lies half way between that Bay and a place call'd l'Anse du Tonnere.2 Now this last place is reckon'd thirty Leagues off the Bay. Having paft that, we had but thirty Leagues more to fail; which we did without any danger, by the help of an East-South-East Gale, that fwell'd the Waves prodigiously. In the Mouth of the Illinese Lake we met the party of the Hurons that I mention'd before; and four or five hundred Outaouas, who were bound home, after having spent the Winter in hunting of Beavers upon the River of Saguinan. Both they and we were forc'd to

¹ In the French edition, Lahontan explains that to abandon one's post would be censured in the Old World; in the New, it is regarded as a species of heroism.— Ed.

² The description of Saginaw Bay, River Au Sable (Sand River), and Thunder Bay is easily recognized. — ED.

lye by in that place for three or [87] four days, by reason of the Ice: After which the Lake was clear'd, and we cross'd it together. When the Hurons came ashoar, they consulted among themselves how to dispose of their Slaves: After which they made a Present of one of 'em to Mr. de Juchereau, who commanded in that place1; but the poor wretch was presently shot to Death. Another of 'em was presented to the Outaouas, who granted him his Life, for such reasons as you would easily apprehend, if you were better acquainted with the policy and cunning of that sort of Men, whom you now take for Beasts.

I arriv'd in this place on the 18th of April, and my uneafiness and trouble took date from the day of my arrival: For I found the Indian Corn so scarce by reason of the preceding bad Harvests, that I despair'd of finding half so much as I wanted. But after all, I am hopeful, that two Villages will furnish me with almost as much as I have occasion for. Mr. Cavelier arriv'd here May 6, being accompany'd with his Nephew, Father Anastase the Recollet, a Pilot, one of the Savages, and some sew Frenchmen, which made a fort of a party-colour'd Retinue. These Frenchmen were some of those that Mr. de la Salle had conducted upon the discovery of

¹ This was probably Charles Juchereau de St. Denis, eldest son of Nicolas, sieur de Beauport, who the previous year had been employed as a messenger to Mackinac by Denonville. During the absence of La Durantaye (1687–88) he commanded the post. In later years he became councillor of the king, and lieutenant general of Montreal; he assisted Iberville in founding Louisiana, and in 1702 built a post near the mouth of the Ohio. A younger brother, Louis, undertook a remarkable exploration into New Mexico, and lived for many years at Natchitoches.—ED.

Missippi. They give out, that they are sent to Canada, in order to go to France, with some Dispatches from Mr. de la Salle to the King: But we suspect that he is dead, because he do's not return along with 'em. I shall not spend time in taking notice of their great Journey over-land; which by the account they give cannot be less than eight hundred Leagues.¹

Missilimakinac, the place I am now in, is certainly a place of great Importance. It lies in the Latitude of forty five Degrees, and thirty Minutes; but as for its Longitude, I have nothing to say of it, for reasons mention'd in my second Letter. 'Tis not above half a League distant from the Illinese Lake, [88] an account of which, and indeed of all the other Lakes, you may expect else-where. Here the Hurons and Outaouas have, each of 'em, a Village; the one being sever'd from the other by a single Palissadoe: But the Outaouas are

¹ These were the survivors of La Salle's last and fatal expedition, which was to have founded a colony at the mouth of the Mississippi. See Parkman, La Salle, pp. 356-446; Sulte, "Le Mort de La Salle," in Can. Roy. Soc. Proc., 2d series, iv, pp. 3-32.

Abbe Jean Cavelier, the elder brother of the explorer, was born in Rouen, and became a Sulpitian priest. He had preceded La Salle to Canada, and often vexed him by his censoriousness. Joining this last expedition, he led the few survivors of the party, after the murder of La Salle, back from Texas to Canada; and concealed the death of the explorer from all his friends en route, partly to secure his brother's property. He died in 1717 at the house of his sister in Rouen.

Jean Cavelier, the younger, was a nephew of La Salle, a lad of fourteen when he embarked with his uncle at La Rochelle (1684). Returning to France, he entered the army.

Father Anastase Douay was, according to Hennepin, a native of Hainault. This was his first journey to America, and his published *Memoir* is largely used as a source for the expedition. After his return to Europe he was vicar of the Recollects at Cambray, and in 1699 embarked the second time for Louisiana, with Iberville, to found a mission among the Cenis. — Ep.

beginning to build a Fort upon a Hill, that stands but 1000 or 1200 paces off. This Precaution they were prompted to by the murder of a certain Huron, call'd Sandaouires, who was affassinated in the Saguinan River by four young Outaouas. In this place the Jesuits have a little House, or Colledge adjoyning to a fort of a Church, and inclos'd with Pales that separate it from the Village of the Hurons. These good Fathers lavish away all their Divinity and Patience to no purpose, in converting such ignorant Infidels: For all the length they can bring 'em to, is, that oftentimes they'll defire Baptism for their dying Children, and some few superannuated Persons confent to receive the Sacrament of Baptism, when they find themselves at the point of Death.1 The Coureurs de Bois have but a very small settlement here; though at the same time 'tis not inconfiderable, as being the Staple of all the Goods that they truck with the South and the West Savages; for they cannot avoid paffing this way, when they go to the Seats of the Illinese, and the Oumamis, or to the Bay des Puants,2 and to the River of Missipi. The Skins which they import from

¹ During the French regime Michillimackinac (now Mackinac) was the capital of the Northwest. It had been occupied by traders for many years; but the first Jesuit mission was not begun until Marquette established that of St. Ignace in 1671. A few years later the fort was built and garrisoned. Mackinac Island is 45° 54' north latitude by 80° 30' west longitude; but the Mackinac of Lahontan's time lay on the north shore of the strait, as his map plainly indicates. For further details of the history of this place, see Thwaites, "Story of Mackinac," in How George Rogers Clark Won the Northwest (Chicago, 1903).—ED.

² Bay des Puants (Stinkards) was the French name for Green Bay, Wisconsin. The origin of the term arose from the significance of the name of the Winnebago (men from the bad-smelling water). For further details, see *Wis. Hist. Colls.*, xvi, p. 3; Thwaites, *Stories of the Badger State* (New York, 1900), p. 30.—ED.

these different places, must lye here some time before they are transported to the Colony. Missilimakinac is situated very advantageously; for the Iroquese dare not venture with their sorry Canows, to cross the Streight of the Illinese Lake, which is two Leagues over; besides that the Lake of the Hurons is too rough for such slender Boats: And as they cannot come to it by Water, so they cannot approach to it by Land, by reason of the Marshes, Fens, and little Rivers, which 'twould be very difficult to cross; not to mention that the Streight of the Illinese Lake lies still in their way.

[89] You can scarce believe, Sir, what vast sholes of white Fish are catch'd about the middle of the Channel, between the Continent and the Isle of Missilimakinac. The Outaouas and the Hurons could never subsist here, without that Fishery; for they are oblig'd to travel above twenty Leagues in the Woods, before they can kill any Harts or Elks, and 'twould be an infinite fatigue to carry their Carcases so far over Land. This fort of white Fish in my opinion, is the only one in all these Lakes that can be call'd good; and indeed it goes beyond all other forts of River Fish. Above all, it has one singular property, namely, that all forts of Sauces spoil it, so that 'tis always eat either boil'd or broil'd, without any manner of seasoning. In the Channel I now speak of the Currents are so strong, that they sometimes suck in the Nets, though they are two or three Leagues off. In some seasons, it so falls out that the Currents

¹ There are several species of the whitefish of the lakes. The common one, Coregonus clupeiformis, is the largest and the best food. These fish formed an important article of Indian diet.—ED.

run three days Eastward, two days to the West, one to the South, and four Northward; fometimes more, and fometimes less. The cause of this diversity of Currents could never be fathom'd, for in a calm, they'l run in the space of one day to all the points of the Compass, i. e. sometimes one way, sometimes another, without any limitation of time; fo that the decifion of this matter must be left to the Disciples of Copernicus. Here the Savages catch Trouts as bigh as one's Thigh, with a fort of Fishing-Hook made in the form of an Awl, and made fast to a piece of Brass wire, which is joyn'd to the Line that reaches to the bottom of the Lake. This fort of Fishery is carried on not only with Hooks, but with Nets, and that in Winter, as well as in Summer: For they make holes in the Ice at a certain distance one from another, thro' which they conduct the Nets with Poles. The Outaquas and the Hurons have very pleafant Fields, in which they fow Indian Corn, Peafe, [90] and Beans, befides a fort of Citruls,2 and Melons, which differs much from ours, and of which I shall take occasion to fpeak in another place. Sometimes, these Savages fell their Corn very dear, especially when the Beaver-hunting happens not to take well: Upon which occasion they make sufficient reprifals upon us for the extravagant price of our Commodities.

As foon as I have bought up fixty facks of Corn, each of

¹ This is the Mackinac trout (Salvelinus namycush), which often grows to great size. Its flesh is inferior to that of the whitefish.—ED.

 $^{^2}$ Citrouille, or summer squash (Cucurbita polymortha) was raised extensively by the North American Indians. — Ed.

which may weigh fifty pound, I am to march with my Detachment alone to St. Mary's Fort, in order to ingage the Sauteurs or the Inhabitants of Saut Saint Marie, to joyn the Outaouas¹; after which we mean to march with joynt Forces to the Country of the Iroquese. Besides these, there's a party of a hundred Hurons ready to march, under the Command of the great Leader Adario, whom the French call the Rat; but they do not march our way. I shall write to you with the first Opportunity after my return from this Expedition.² Perhaps the Jesuits will send your Letters for me along with Mr. Denonville's to Fort St. Joseph, where I am to reside. I shall expect their arrival with the utmost impatience. In the mean time I send you a Letter directed to Mr. de Seignelai, the purport of which I have here subjoyn'd. 'Twill be a very sensible obligation laid upon me, if you vouchsafe to believe that I always am,

SIR,

Yours, &c.

¹ The Saulteurs were a Chippewa tribe, so named by the French from first encountering one of their bands at Sault Ste. Marie; the name was afterwards extended to the entire tribe. Sault Ste. Marie was visited by traders as early as 1616, and the Jesuit mission thereat was established in 1669. In early days it took precedence of Mackinac; but after the discovery of the Mississippi, the latter place increased in importance, as being upon the path thither, and by 1689 the Sault was practically abandoned, except as a station on the trade route to the far Northwest.—ED.

² This is Lahontan's first mention of the famous chief, to whom he ascribes his *Dialogues*. Kondiaronk, to give him his Huron name, was a savage of much ability, who played a prominent part in Frontenac's War (1689-97). His skill in diplomacy, and in confederating the tribes, makes of him a precursor of Pontiac and Tecumseh. He was strongly attached to Frontenac, and accepted his counsel. Charlevoix says that he was a Christian convert, and often preached at Mackinac. Dying at Montreal during an important peace conference (1701), he was interred with elaborate rites. See Charlevoix, *Histoire de Nouvelle France* (Shea's trans.), v, pp. 145-148.—ED.

[91] The Letter directed to Mr. de Seignelay.

Honoured Sir,

AM the Son of a Gentleman that spent three hundred I thousand Crowns in deepening the Water of the two Gaves of Bearn: He had the good luck to compass his End by conveying a great many Brooks to these two Rivers; and the Current of the Adour was by that means fo far strengthen'd as to render the Bar of Bayonne passable by a fifty Gun Ship, whereas in former times a Frigot of ten Guns durst not venture over it. 'Twas in confideration of this great and fucceffful Attempt, that his Majesty granted to my Father and his Heirs for ever, certain Duties and Taxes, amounting to the Sum of three thousand Livres a Year. This Grant was confirm'd by an Act of the Council of State, dated January 9. 1658, Sign'd Boffuet, Collated, &c. Another Advantage accruing to the King and the Province from my Father's Services, confifts in the bringing down of Masts and Yards from the Pyrenean Mountains, which could never have been effected, if he had not by his Care, and by the disburfing of immense Sums, enlarged the quantity of Water in the Gave of Oleron to a double proportion. These Duties and Taxes which had been justly intail'd upon him and his Heirs, ceas'd to be ours when he dy'd; and to inflame the Difgrace, I loft his Places, viz. that of being a Honorary Judge of the Parliament of Pau, and Chief

Justice in Eyre for the Province of Bearn; all which were mine by Inheritance.1 These Losses are now follow'd by an unjust Seizure that some pretended Creditors have made of the Barony of la Hontan, [92] of a piece of Ground that lies contiguous to it, and of a hundred thousand Livres that lay in the hands of the Chamber of Bayonne. These faithless Creditors have no other reason to sue me, but that I am now in the fagg end of the World, and that they are rich, and supported by the Credit and Protection of the Parliament of Paris, where they hope to make good their unjust Pretensions in my Absence. Last Year I obtain'd Leave to return to France, in order to take care of this matter: but now Mr. de Denonville has fent me with a Detachment to these Lakes; from whence I humbly petition that your Honour would vouchsafe me Leave to come home the next Year, and at the same time honour me with your Protection. I am, with all possible respect,

Your Honours, &c.

¹ For a further account of the services of Lahontan's father, Isaac Lom d'Arce, baron de Lahontan and d'Esleich, see Roy, "Le Baron de Lahontan," in Can. Roy. Soc. Proc., 1st series, xii, pp. 67-69, 166-173.—Ed.

LETTER XV.

Dated at Missilimakinac Sept. 18. 1688.

Describing the Fall call'd Saut St. Marie, where the Author perfwades the Inhabitants to joyn the Outaouas, and march against the Iroquese. And containing an Account of the Occurrences of the Voyage between that Place and Missilimakinac.

SIR,

AM now return'd from the Iroquese Country, and have quitted the Fort of St. Joseph, against my Will. I cannot allow my self to doubt, but that you took care of the Letter directed for Mr. de Seignelay, which I transmitted to you three Months ago.

[93] I set out from hence in my Canow, June 2. And after my Arrival at the Water-fall call'd Saut Sainte Marie, I per-swaded forty young Warlike Fellows to joyn the Party of the Outaouas that I mention'd in my last. This Saut Sainte Marie is a Cataract, or rather a Water-fall of two Leagues in length, which gives vent to the Waters of the upper Lake, and at the bottom of which, not far from the Jesuits House, there's a Village of the Outchipoues, aliàs Sauteurs. This Place is a great Thoroughsare for the Coureurs de Bois that trade with the

¹ For an interesting Indian legend of the origin of Sault Ste. Marie, see Jes. Rel., liv, p. 201.—ED.

Northern People, who usually repair to the brinks of that Lake in the Summer. The continual Fogg that rifes from the upper Lake, and spreads over the adjacent Country, renders the Ground so barren, that it bears no Corn. The 13th of the same Month I set out from the abovemention'd Village, being accompany'd by the forty young Sauteurs, who embark'd in five Canows, each of which held eight Men. The 16th we arriv'd at the Isle of Detour, where my Soldiers and the Party of the Outaouas had tarry'd for me two days.1 The first day was spent by the Outaouas and the Sauteurs in Warlike Feafts, Dancing, and Singing, pursuant to their wonted Custom: The next day we all embark'd, and traverfing from Isle to Isle, made the Island of Manitoualin in four days. This Island is 25 Leagues long, and feven or eight broad. In former times 'twas poffess'd by the Outaouas of Talon, call'd the Otontagans; who were diflodg'd by the Progress of the Iroquese, that has ruin'd fo many Nations.2 We coasted upon that Isle a whole day; and being favour'd by a Calm, crofs'd from Isle to Isle

¹ Isle of Detour was the present Drummond Island, which lies east of Detour Strait—the passage to St. Mary's River; the Indian name was "Pontaganipy." In 1815 the island obtained its present title in honor of Sir Gordon Drummond, then lieutenant-governor of Canada. See Cook, *Drummond Island* (Lansing, Mich., 1896).—Ed.

² Grand Manitoulin Island appears to have been the original home of the Ottawa—first called by the French "cheveux relevez," from their custom of wearing the hair erect. See Jes. Rel., xiv, note 9. After the devastation of the Huron country by the Iroquois (1649-51), many of the vanquished Huron fled to Manitoulin; later, the entire island appears to have been deserted. The Relation of 1670-72 speaks of a tribe of Ottawa who had betaken themselves to this island, their former home; probably this was the band led by chief Talon (named for the intendant of Canada), whom Hennepin encountered in this country. See his New Discovery, pp. 316, 317. The present Indian population is an admixture of Huron and Ottawa.—ED.

till we made the East-fide of the Lake. In this Passage we cross'd between two Islands that were fix Leagues distant the one from the other; and upon that occasion our Watermen, who were not us'd to venture so far out in their flender Boats. were fain to tugg hard at their Oars.1 The Savages stood out at first, and refus'd to [94] venture so far from Land, for they would rather have gone fifty Leagues about; but at last I over-perswaded 'em, by representing that I would have been very loth to venture my own Person, if I had not been sufficently provided against all danger by an exact knowledge of the Winds and the Storms. The Calm continuing, we made the River of Theonontate on the 25th. The next day there fprung up a Gale from the West-south-west, which kept us back for four or five days; but our stop was of no great advantage to us, for it rain'd fo heavily, that we could not hunt. This Country is the ancient Seat of the Hurons, as it appears from the Name they give to their Nations in their own Language, viz. Theonontateronons, i. e. the Inhabitants of Theonontate. But after the Iroquese had, upon divers occasions, taken and defeated great numbers of 'em, the rest quitted the Country to avoid the like Fate.2 We re-embark'd on the

¹ Scadding (Canadian Journal, new series, xiii, p. 313) identifies the two islands as those now known as Fitzwilliam, and the Isle of Caves off Cape Hurd, both across the entrance of Georgian Bay. He identifies the River Theonontaté with the Maitland, in Huron County, Ontario. It was more probably the Nottawausaga, in Simcoe County, where the Tionnontaté had their earliest home.—Ed.

² The Tionnontaté, called by the French Tobacco Huron or Petuns, were known to the earliest French explorers. Their ancient seat was in Simcoe County, but all the peninsula between Georgian Bay and lower Lake Huron was known as the "Country of the Ancient Hurons." This is the tribe among whom Marquette had

29th, and on the 1st of July arriv'd at Fort St. Joseph, where the Soldiers I had left waited for us with great Impatience. Having landed some Sacks Corn at the Fort, we set out again on the 3d of July, and pursued our Course with all diligence, in order to an early Appearance in the Iroquese Country. We sail'd through the Streight or Neck, and stood to the Southside, of the Lake Erie; and being favour'd by the Weather, arriv'd on the 17th in the River of Conde, which I shall have occasion to take notice of in describing the Lakes of Canada. Immediately, upon our Landing, the Savages fell to work in cutting down Trees, and making a Redoubt of Stakes, or Pales, for the Security of our Canows and Baggage, and for a safe Retreat to our selves in case of necessity.

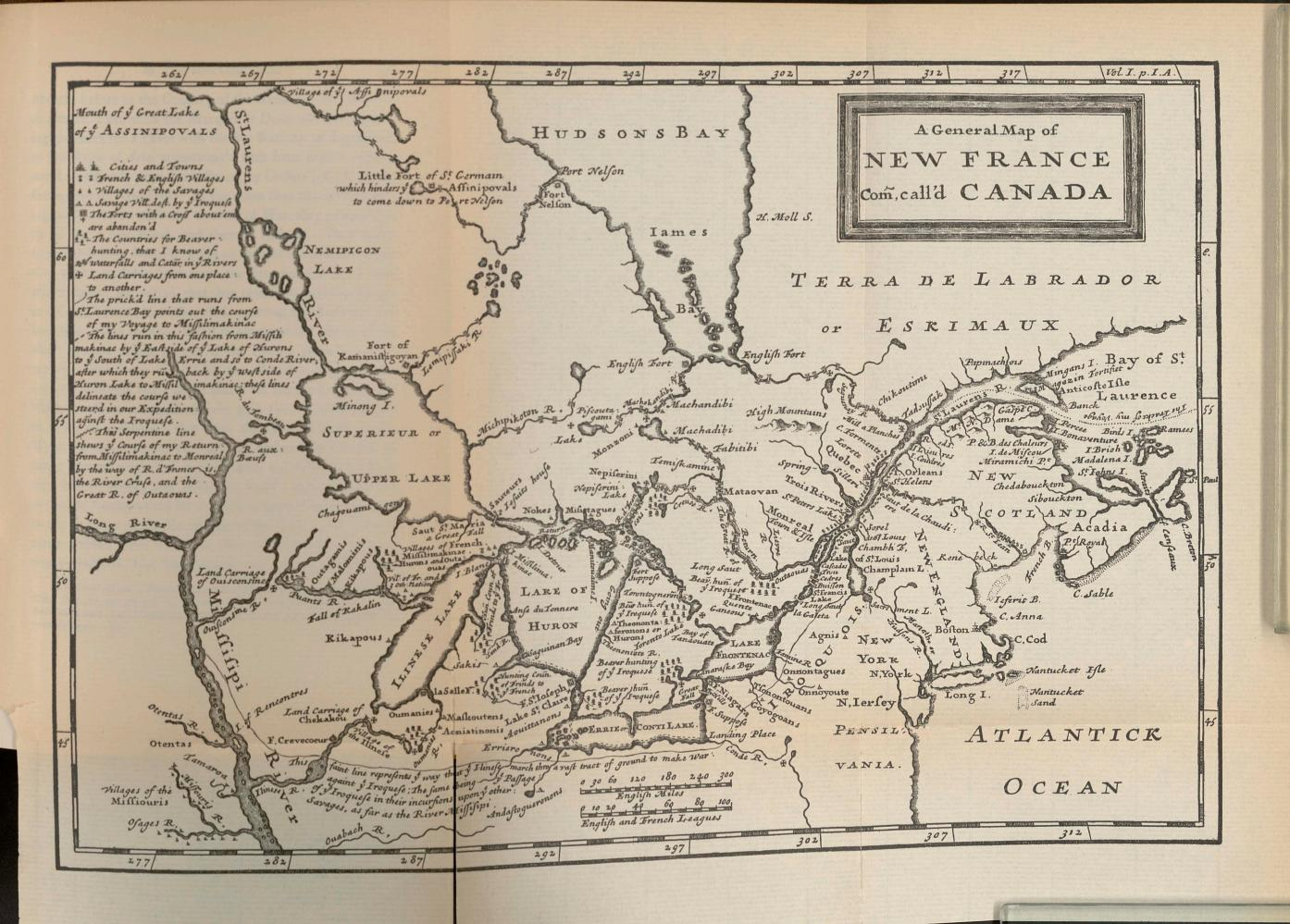
The 20th they march'd, each Man being provided with a light Covering, a Bow, and some Arrows, (or else a Fusee) and a little Bag containing ten pound weight of the Flowr of the *Indian* Corn. [95] They thought it most convenient to keep to the Banks of the River, upon which the Goyogoans are


his Mackinac mission of St. Ignace; they afterwards settled at Detroit, and were known to the English as Wyandots. On the Iroquois war which expelled them from their ancient home, see Parkman, Jesuits, pp. 403-410. On their later history and migrations, see Shea, in Historical Magazine, v, pp. 262-265. A remnant still exists on a reservation near Amherstburg, Ont. — ED.

¹This name, "River de Conde," appears to be peculiar to Lahontan, from whom Pownall quotes it in his description of 1754 (N. Y. Colon. Docs., vi, p. 896). In our author's later description, and upon his map he exaggerates the size and length of the stream, which from its location must be either Mill Creek, Erie County, Pa., whence the portage ran to the sources of the Allegheny, or Chautauqua Creek, in New York, whence the usual portage to the lake of that name was about six miles. Scadding thinks it was Cattaraugus Creek; but the portage thence to the Allegheny was much longer than Lahontan describes, post.—ED.

wont to fish for Sturgeon; for that Fish, which is fix foot in length, comes out of the Lakes in hot Weather, and swims up the Rivers.1 They had refolv'd likewife, if they found the Country clear, to march up and furprise the Villages of the Goyogoans: but they were foon eas'd of that trouble; for they had not march'd two days when their Scouts descry'd three hundred Iroquese: and on the other hand the Iroquese spy'd them to fuch purpose, that the Scouts escap'd very narrowly, and had much ado to return to the body of the Party, which immediately betook themselves to slight. I was mightily surpris'd when I heard the Centinel of our Redoubt cry out, Aux Armes, our Men are beaten and purfued; but I was yet more furpriz'd when I faw the Fugitives run at full speed, when there was no body behind them. When they came up they were all filent for half an hour, purfuant to their Use and Wont; after which their Leader recounted to me the Particulars of the Adventure. I thought at first that their advanc'd Guards had mistook the number of the Enemies; for I knew that the Outaouas had not the Reputation of too much Courage: but the next day a Party of the Iroquese appear'd in fight of our Redoubt, which gave me occasion to believe that they were in the right of it. Nay, this Truth was afterwards confirmed by a certain Slave call'd Chaouanon, who made his escape to the Redoubt, and affur'd me, that the Iroquese were not less than four hundred; to which he added, that they expected to be joyn'd by fixty more that had march'd fome

Lahontan here correctly describes the habits of the lake sturgeon (Acipenser rubicundus) which spawns in the small streams. — ED.





Months before to the Country of the Oumamis. He inform'd us farther, That while the Marquis de Denonville was concerting measures for a Peace with the five Nations, an Englishman, of the Name of Aria, accompany'd with some others, endeavour'd to diffwade them from Peace, by Orders [96] from the Governour of New York.1 In the mean time the Savages having press'd me to affift at a Council of War, they propos'd to lie by for a fair Wind, and then to embark. They reprefented, that they defign'd to fail to the end of the Lake, where they would infallibly light upon the fixty Iroquese that I mention'd above; but withal, that they could not agree to fet out in a Calm, because that after their quitting the Redoubt, and launching out, a contrary Wind might force 'em ashore, where their Throats might be cut if the Enemy pursu'd 'em. I reply'd, That 'twas then fuch fine Weather, that we had nothing to expect but Calms; that if we tarry'd longer in this Place, our Enemies would thereby gain time to make Canows in order to a Pursuit; that fince the favourableness of the Wind was fo uncertain, we ought to embark without lofs of time; that we might fail in the Night, and fculk in the Daytime behind Rocks and Points of Land; and, that by this means the Enemy would be at a loss to know whether we flood to the South or to the North fide of the Lake. The Savages made Answer, That 'twas true their tarrying might be every way prejudicial; but 'twas equally true, that my Expedient

¹ For the negotiations between Governors Denonville and Dongan, see N. Y. Colon. Docs., iii, pp. 438-564; ix, 388-404. By the "Englishman Aria," Lahontan doubtless intends Arnout Cornelisse Viele, whom Dongan employed as his messenger to the Iroquois.—Ed.

was dangerous: However, they confented to embark along with us, and for that end gumm'd their Canows. We embark'd on the 24th at night, and the Weather being fair, clear, and calm, made a great deal of way that night, and the succeeding day. The next Evening we came to an Anchor, designing to sleep for three or four hours, but not to stir out of the Canows. About Midnight we weigh'd our little wooden Anchors, and one half of the Men row'd while the other was at rest. Thus did we continue to steer with a great deal of Precaution and Care, rowing all night, and lying by all day.

July 28. when we were lying almost all asleep in a Creek of a little Island, the Watch descrying some [97] Canows that made towards us, wak'd fome Savages that had gone a-shore to fleep the more conveniently. The Noise having alarm'd us all, we prefently made our felves ready to get in head of these Canows; but at the same time, tho' we were but half a League off, we could not diftinguish who they were, by reason that the Sun-beams falling perpendicularly, made the Surface of the Water look like a Looking-glass. Indeed there being but two of 'em, we reckon'd they were mann'd with Iroquese, and that each of 'em contain'd at least twenty Men: upon which fuspicion, the Leader of the Sauteurs offered to go a-shore with his Men, and post himself at the Entry of a Wood, from whence he would foftly follow the Canows without being discover'd, till fuch time as we forc'd 'em a-shore. At the same time he propos'd that the Outaouas and my Detachment should suffer 'em to be within a Musket-shot of the Island before we discover'd our felves, or offer'd to give 'em chase, upon the

apprehension that if we follow'd 'em closer, they would be so far from getting on shore, that they would fight as desperate, and choose rather to be kill'd or drown'd than to be taken. This Propofal was lik'd, and every thing was manag'd accordingly. As foon as our unknown Enemy perceiv'd us, they made the Shore with all imaginable Precipitation; and just when they were going to knock their Prisoners on the Head, the Sauteurs fell upon 'em, but miss'd of their aim in taking 'em all alive; for they fought to the last gasp, like Men that knew no Medium betwixt Conquest and Death. Una salus victis nullam sperare salutem. This Engagement happen'd while we landed: however, the Sauteurs came off with Honour, for they lost only four Men, and of twenty Iroquefe they kill'd three, wounded five, and took the rest Prisoners, so that not one of 'em escap'd. The Iroquese had along with them eighteen Slaves of the Oumamis, who were all wounded, and feven bigbelly'd [98] Women, from whom we had Intelligence that the rest of their Party were then upon their Return by Land upon the Banks of the Lake, having thirty four Prisoners, of both Sexes; and that they could not then be far off. When this Intelligence was laid before us, the Outaouas were of the opinion that we should rest satisfied with the Feats we had done, upon the Plea that the above-mention'd four hundred Iroquese would certainly get before us. On the other hand, the Sauteurs maintain'd that they had rather perish than fail to attempt the Rescue of these Prisoners, and the Defeat of the whole Party; and that if no body would fecond 'em, they would make the Attempt by themselves. The Bravery of this Resolution

oblig'd me to encourage and egg on the Outaouas. I remonstrated to 'em, that in regard the Sauteurs ingross'd the Glory of the former Action, they had more reason than we to decline the risque of a second Engagement: that if we refus'd to back 'em, our Cowardice would cover us with everlasting Infamy: and, that in order to render the Attack more secure, we ought to use a speedy Precaution in finding out some Point or Elbow of Land where our Canows, our Baggage, and our Prisoners might be lodg'd safe. The Outaouas had a great deal of Reluctancy to the matter; however, after consulting among themselves, they comply'd with the Proposal, more for Shame, than out of true Courage. Having laid down that joint Resolution, we made up a little fort of a Fence in seven or eight hours, and then sent out Scouts on all hands, while the main Body was kept in readiness to march upon the first Alarm.

August 4. two of our Spies return'd upon full speed, to acquaint us that the Iroquese were not above three Leagues off, and that they advanc'd towards us; and withal, that upon the Road there was a little Brook, upon which an Ambuscado might be conveniently laid. This Advice animated our Savages so much, [99] that they run immediately to take Possession of that Advantageous Post: but they knew not how to make the right use of it. The Outaouas were too hasty in firing; and by shooting at too great a distance, gave all the Enemies an opportunity of making their Escape, abating for ten or twelve whose Heads were brought into the little Fort where I stay'd. The Slaves indeed were all retaken, and so rescued from the Cruelty of these Tygers; which encourag'd us to

rest satisfied. When the Expedition was over, we stow'd these poor Wretches in our Canows, and steer'd with all Expedition to the Streight or Neck of the Lake of Huron, which we made on the 13th. We enjoy'd a great deal of Pleasure in stemming the Current of that Streight; the Islands of which, that I mention'd above, were cover'd with Roe bucks. This opportunity we did not flight; nor did we grudge our stopping upon these Islands for eight days; during which time we were busied in Hunting, and refresh'd our selves with plenty of excellent Fruit that was fully ripe. Here the wounded and retaken Prisoners had an opportunity of resting, and of drinking the Broth of several forts of Meat; and we had time to broil as much Meat as we could flow in our Canows, not to mention the great numbers of Turkeys that we were oblig'd to eat upon the spot, for fear that the heat of the Season would fpoil 'em.

In that space of time the poor wounded Savages were carefully purg'd with such Roots as the Americans are well vers'd in; which I mean to explain to you in its proper time and place; and they wanted not good Restoratives of Jellybroth. The 24th we re-embark'd, and arriv'd at Night at Fort St. Joseph, where I found a Party of eighty Oumamis commanded by one Michitonka, who being lately return'd from Niagara, expected my Arrival with the utmost impatience. When I landed, I was surpris'd to see the [100] Fort cramm'd with Savages; but on the other hand, they were equally astonish'd to find in our Company their Country-men, to whose hard Fortune they had been altogether Strangers.

The joyful Meeting fill'd the Air with Acclamations, and Panegyricks rung all about to an extravagant degree. I wish, Sir, you had been there to partake of the Pleasure of so fine a Show: had you been prefent, you would have join'd with me in owning that all our French Rhetorick cannot reach such pithy and fignificant Figures, especially upon the score of Hyperbole's, as made up the bulk of the Harangues and Songs that these poor People utter'd with Rapture and Transport. Michitonka acquainted me, that after he went to the Fort of Niagara, with a Defign to make fome Expedition into the Country of the Tsonontouans, he found that the Scurvey had made fuch a terrible havock in that Fort, that it had fweept off the Commander, and all the Soldiers, bating twelve, who had the good luck to get over it, as well as Mr. de Bergeres, who by the advantage of a hale Constitution had stemm'd the raging Violence of that Distemper.1 He inform'd me farther, That Mr. Bergeres having refolv'd to fet out with his twelve Men for the Fort of Frontenac, had defir'd of him a Reinforcement of some young Oumamis, which was granted him; that after Mr. Bergeres had embark'd, himself march'd over Land to the Country of the Onnontagues, where he rejoin'd the Reinforcement he had granted to Mr. de Bergeres, and understood from them, that during the Winter the Scurvey had carried off as many Soldiers at Fort Frontenac as at Niagara; and, that Mr. de Denonville was negotiating a Peace with the Iroquese.

The Governour of Fort Frontenac had requested Michitonka

¹ For the official report of this disaster, and the abandonment of the fort at Niagara, see N. Y. Colon. Docs., ix, pp. 386-388.—Ed.

to engage in no Enterprise, and to return home with his Men; upon which that Leader being in full March homeward, was attack'd by three hundred [101] Onnontagues, whom he durst not engage otherwife than in a running Fight, by which he loft four Men. Being inform'd of all these Circumstances, I consulted with the three different Nations that were then posted in my Fort. After a mature Reslection upon the Intelligence that was laid before 'em, they came to this Resolution; That fince the Marquis de Denonville had a mind to clap up a Peace, and the Fort of Niagara was abdicated, the Fort I then commanded would be of no use; that since I had neither Provisions nor Ammunition for above two Months, I should be oblig'd at the end of these two Months to retreat to the Place from whence I now write; that at that time of the Year our Navigation would be uneafie and dangerous; that in regard I lay under an indispensible necessity of making my Retreat, 'twas of no great moment whether I march'd off two Months fooner or later; and, in fine, that fince I had receiv'd no fresh Orders, nor no Succors, 'twas my Bufiness to go off along with them. This Resolution, which was a sufficient Argument to fway me, afforded matter of joy to the Soldiers, who were afraid of being oblig'd to a more rigorous course of Abstinence in that Post than they had formerly undergone; for the measures of a critical Abstinence do not sit well upon a Soldiers Stomach. In fine, pursuant to our joint Resolution, we fet fire to the Fort on the 27th, and embarked that same day, and keeping close to the South shore of the Lake that I took notice of in my last, arriv'd here on the 10th of September.

The Oumanis march'd over Land to their own Country, and carry'd with 'em the Wounded, who were then in a condition to march.

Upon my Arrival in this Place, I found here Mr. de la Durantay, whom Mr. Denonville has invested with the Commission of Commander of the Coureurs de Bois that trade upon the Lakes, and in the Southern Countries of Canada. The Governour has fent me [102] Orders to return to the Colony if the Season and other Circumstances permit; or to tarry here till the Spring if I foresee unsurmountable Difficulties in the Passage. In the mean time he has sent me Effects to answer the Pay of my Detachment, and to fubfift 'em in the Winter. These Orders would be extream acceptable to me, if I could but contrive how to return to the Colony; but that feems to be absolutely impossible, and both the French and the Savages agree that it is fo. There are in that Passage so many Waterfalls, Cataracts, and Places where there's a necessity of tedious Land-carriages, that I dare not run fuch Hazards with my Soldiers, who cannot work the Boats but upon ftagnating Water. Upon that confideration I have thought it more proper to halt here till the next Year; at which time I defign to take the Advantage of the Company of some Frenchmen and Savages, that promife to take into each of their Canows one of my Men. In the mean time, I am upon the point of undertaking another Voyage, for I cannot mew my felf up here all this Winter. I defign to make the best use of my time, and to travel through the Southern Countries that I have fo

often heard of, having engag'd four or five good Huntsmen of the Outaouas to go along with me.

The Party of the Hurons that I mention'd in the beginning of my Letter, return'd hither two Months ago, and brought with 'em an Iroquese Slave, whom their Leader presented to Mr. de Iuchereau, the late Colonel of the Coureurs de Bois and whom that Colonel order'd to be immediately shot. The crafty Leader acted upon that occasion a very cunning and malicious part, the fatal Consequences of which I easily forefee: He intrusted no body with the Secret but my felf; for he is my true Friend, and he knows that I am his. However, I must go no farther upon this matter, lest my Letter should be intercepted. Tho' after all, if the Blow were not already given, [103] or if 'twere possible to remedy it, my Friendship should not hinder me from acquainting Mr. de Denonville with the Intrigue, that he might get clear of it as well as he could. If it pleases God to allow me a safe Return to France, I shall tell you the Story by word of mouth.

I understand by your last, that the King has preferr'd his Almoner, the Abbot of St. Valiers, to the Bishoprick of Quebec; and that this Bishop was consecrated in St. Sulpice's Church.

¹The Abbé de St. Vallier had been Bishop Laval's vicar-apostolic since 1685; but at the desire of the latter was consecrated bishop, Jan. 25, 1688. Jean Baptiste de la Croix Chevrière, known as St. Vallier from his benefice, was a native of Grenoble (1653) who had served as chaplain of Louis XIV. He was second bishop of Quebec, retaining the office until his death (1727). During his long term of service, he was frequently absent in France (1694-97); again (1700-04), when he was captured by the English on his return voyage, and kept a prisoner five years. He did not finally reach Quebec until 1713. For his portrait see Jes. Rel., lxiv, frontispiece. — Ed.

This piece of News would be very welcome to me, if I thought he would be less rigid than Mr. de Laval, his Predecessor. But what likelyhood is there that the new Bishop will be of a tractable temper? If 'tis true that he has refus'd other good Bishopricks, he must be as scrupulous as the Monk Dracontius, that St. Athanasius censures for not accepting of a Presentation to a Bishoprick that was offer'd him. In fine, if he is of that scrupulous Temper, his critical Strictness will scarce go down in this Country; for the People are already tyr'd out with his Predecessor's Excommunications.

I am,
SIR,
Yours, &c.

[104] LETTER XVI.

Dated at Missilmakinac, May 28. 1689.

Containing an Account of the Author's Departure from, and Return to, Missilimakinac. A Description of the Bay of Puants, and its Villages. An ample Description of the Beavers; follow'd by the Journal of a remarkable Voyage upon the Long River, and a Map of the adjacent Country.

SIR,

THANK God, I am now return'd from my Voyage upon the Long River, which falls into the River of Missippi. I would willingly have trac'd it up to its Source, if several Obfacles had not stood in my way. I set out from hence the 24th of Sept. accompany'd with my own Detachment, and the five Huntsmen I mention'd in my last; who indeed did me a great deal of Service. All the Soldiers were provided with new Canows loaded with Provisions and Ammunition, and such Commodities as are proper for the Savages. The Wind, which stood then in the North, wasted me in three days to the Bay of Pouteouatamis, that lay forty Leagues off. The mouth of that Bay is in a manner choak'd with Isles, and the Bay it self is ten Leagues broad, and twenty five Leagues long.

¹ Now Green Bay, Wis., usually called by the French Baye des Puants; see p. 146, note 2, ante. Charlevoix says that the Potawatomi formerly inhabited these islands at the mouth of the bay, after being driven by the Iroquois from their seats in lower Michigan. — Ed.

The 29th we came to a little deep fort of a River, which disembogues at a place where the Water of the Lake swells three foot high in twelve hours, and decreases as much in the same compass of time. Our tarrying there three or four days gave me an opportunity of making this Remark.1 The Villages of the Sakis, the Pouteouatamis, and some Malominis, are [105] feated on the fide of that River, and the Jesuits have a House or College built upon it.2 This is a place of great Trade for Skins and Indian Corn, which these Savages fell to the Coureurs de Bois, as they come and go, it being the nearest and most convenient Passage to the River of Missipi. The Soil of this Country is fo fertile, that it produces (in a manner without Agriculture) our European Corn, Peafe, Beans, and feveral other Fruits that are not known in France. As foon as I landed, the Warriours of these three Nations came by turns to my Apartment, to regale me with the Calumet-Dance, and with the Captains-Dance; the former being a fignification of Peace and Friendship, and the latter of Respect

¹ The Fox River, first called by the French Rivière des Puants, later Rivière des Rénards (Foxes) from the tribe encountered on its banks. The Jesuits entitled it St. Francis River, but the name did not persist. The Jesuits also remarked the tides in the bay. See Jes. Rel., lvi, pp. 137-139; lvii, pp. 301-305; lx. pp. 205-207.—ED.

² The Sauk, Potawatomi, and Menominee tribes were all of Algonquian stock, and had their habitat about the mouth of the Fox, although the latter tribe were more often upon the river of the same name.

The Jesuit mission of St. Francis Xavier was founded on the shores of Green Bay by Father Claude Allouez in 1669; two years later a chapel was built upon the site of the present city of De Pere. In 1899 the citizens of that place, inspired thereto by the Wisconsin Historical Society, erected a monument near the site of this pioneer missionary station. See Wis. His. Soc. Proc., 1899, p. 105.—Ed.

and Esteem.1 I return'd the Compliment with a Present of fome Rolls of Brafil Tobacco, which they value mightily, and fome strings of Venice Beads, with which they embroider their Coats. Next Morning I was invited to a Feaft with one of the three Nations; and after having fent to 'em fome Dishes and Plates, pursuant to the Custom of the Country, I went accordingly about Noon. They began with congratulating my Arrival, and after I had return'd them thanks, fell a finging and dancing one after another, in a particular manner, of which you may expect a circumstantial account when I have more leifure. The Singing and Dancing lasted for two hours, being feason'd with Acclamations of Joy and Jests, which make up part of their ridiculous Musick. After that the Slaves came to serve,2 and all the Company fat down after the Eastern fashion, every one being provided with his Mess, just as our Monks are in the Monastery-Halls.

First of all four Platters were set down before me, in the first of which there were two white Fish only boil'd in Water; in the second the Tongue and Breast of a Roe-buck boil'd; in the third two Woodhens, the hind Feet or Trotters of a Bear, and [106] the Tail of a Beaver, all roasted; and the fourth contain'd a large quantity of Broth made of several sorts of

¹ For the calumet dance see Marquette's detailed description in Jes. Rel., lix, pp. 129-137. In its modern form it is described in U. S. Bur. of Ethnol. Report, 1881-82, pp. 276-282.—ED.

² Slavery among the Indians was due entirely to prisoners taken in war. It was a mild form, slaves being usually treated as members of the family, and having the hope of exchange or ransom by their own tribe. From the Indians it spread to the French in Illinois, and was authorized by edict in 1709. See Lafontaine, "Del'esclavage en Canada," in Montreal Historical Society Memoires, 1858.—ED.

Meat. For Drink they gave me a very pleafant Liquor, which was nothing but a Syrrup of Maple beat up with Water; but of this more elsewhere. The Feast lasted two Hours; after which I intreated one of the Grandees to fing for me; for in all the Ceremonies made use of among the Savages, 'tis customary to imploy another to act for 'em. I made this Grandee a Present of some pieces of Tobacco, in order to oblige him to act my part till Night. Next day, and the day after, I was oblig'd to go to the Feafts of the other two Nations, who obferv'd the fame Formalities. The most curious thing I saw in the Villages, was ten or twelve tame Beavers, that went and came like Dogs from the Rivers to the Cottages, without ftragling out of the Road. I ask'd the Savages if these Animals could live out of the Water; and receiv'd this answer, that they could live ashoar as well as Dogs, and that they had kept some of 'em above a year, without suffering them to go near the Rivers: From whence I conclude, that the Cafuifts are out in not ranging Ducks, Geefe, and Teals, in the number of Amphibious Animals, as the Naturalists are wont to do. I had heard the same story from several Americans before; but being apprehensive that there were different Species of Beavers, I had a mind to be better inform'd: And indeed there is a particular kind of 'em, which the Savages call the Terrestrial, or Land-Beaver; but at the same time they tell you, these are of a different Species from the Amphibious fort; for they make Holes or Dens in the Earth, like Rabbets or Foxes, and never go near the Water unless it be to drink. They are likewife call'd by the Savages, the lazy or idle kind, as being

expell'd by the other Beavers from the Kennels in which these Animals are lodg'd, to the [107] number of 80. These Kennels I mean to describe afterwards; in the mean time I only take occasion to acquaint you, that the idle fort being unwilling to work, are expell'd by the others, just as Wasps are by Bees; and are so teas'd by 'em, that they are forc'd to quit the Kennels, which the better and more industrious Race huddles up to themselves in the Fens. This supine Beaver resembles the other fort in its Figure, excepting that the Hair is rub'd off the Back and the Belly, which is occasion'd by their rubbing against the Earth when they return to, or stir out from their Holes.¹

The Writers of Natural History are very much out, in fancying that the Beavers cut off their own Testicles, when pursued by the Huntsmen; for that which the Physicians call Castoreum, is not lodg'd in the Testicles, but in a certain Bag that Nature seems to have form'd on purpose for these Animals, and this Bag they make use of to clear their Teeth, after the biting of some gummy Shrub. But supposing the Testicles to be the proper Receptacle of the Castor, we must still conceive that 'tis impossible for a Beaver to pull out his Testicles, without rending the Nerves of the Groin, in which they are seated just by the Sharebone. 'Tis manifest that Elian and several other Naturalists, were scarce acquainted with Beaver-hunting; for had they known any thing of the matter, they

¹The beaver is easily domesticated, and becomes as tame as a kitten. Stories of idle beavers are numerous, but apochryphal; they arise from some disorder in the form of a parasite, which occasionally attacks the animal. See Martin, Castorologia, or the Canadian Beaver (London and Montreal, 1892), pp. 157, 168, 233.—ED.

would never have talk'd of the pursuing of these Animals, which never go from the fide of the Pond where their Kennels are built; and which dive under water upon the least noise, and return to their Dens when the danger is over. If these Creatures were but fensible of the reason for which War is declar'd against 'em, they would flea themselves alive; for 'tis their Skin only that the Huntsmen want, the value of the Castor being nothing in comparison with that. A great Beaver is twenty fix Inches long, from [108] the hind-Head, to the root of the Tail. 'Tis about three Foot and eight Inches round, its Head is seven Inches long, and fix broad; its Tail is fourteen Inches long, and fix broad, and about the middle it has the thickness of an Inch and two lines. The figure of the Tail is Oval; the Scale with which 'tis cover'd, and which performs the Office of what the Phyficians call the Epidermis or Scarf-skin, is an irregular Hexagon. The Beaver carries upon its Tail the Clay, the Earth and other Materials of which they make their Banks and Kennels, or Hutts, by a wonderful Instinct. Its Ears are short, round and hollow; its Legs are five Inches long, its Feet fix Inches and eight Lines, and its Paws are three Inches and a half from the Heel to the end of the great Toe. Its Paws are form'd much like a Man's Hand, and they make use of 'em in feeding, as Apes do. The five Toes are joyn'd like those of a Duck, with a Membrane of a Slate colour. Its Eyes are of the leffer fize, in proportion to the bulk of its Body, and bear the figure of a Rats Eyes. Before its Muzzle there are four Fore-Teeth or Cutters, viz.

two in each Jaw, as in a Rabbet, befides which it has fixteen Grinders, that is, eight in the upper, and as many in the lower Mandible. The Cutters are above an Inch long, and ¼ of an Inch broad, being very strong and sharp like a Cutlas; for a Beaver affifted by its Affociates, (if I may fo call its fellow Beavers) cuts down Trees as big as a Hogshead; which I could never have believ'd, if I had not observ'd with my own Eyes, above twenty Trunks of Trees cut down in that fashion. A Beaver has two lays of Hair; one is long, and of a shining black colour, with a grain as big as that of Mans Hair; the other is fine and fmooth, and in Winter fifteen lines long: In a word, the last is the finest Down in the World. The Skin of fuch a Beaver as I have now describ'd, will be two pound weight, but the [109] price varies according to the goodness. In Winter and Autumn the Flesh of a Beaver eats very well, if it be roasted. Thus, Sir, I have presented you with an exact Description of these reputed Amphibious Animals which make fuch Structures, that all the Art of Man can scarce equal. Upon another occasion perhaps I may give you a circumstantial Account of their wonderful Structure, which I decline at present, because the Digression would be too tedious.1

To return to my Voyage. After our arrival in the Bay of Pouteouatamis, we bid adieu to the Navigation upon the Lakes of Canada; and fetting out September 30, arriv'd October 2. at the foot of the fall of Kakalin, after stemming some little Cur-

¹ Lahontan's description of the beaver is not inaccurate, and shows habits of keen observation. For full description see Martin, op, cit.—ED.

rents in the River of Puants.1 The next day we accomplish'd the fmall Land-carriage, and on the 5th arriv'd before the Village of Kikapous, in the Neighbourhood of which I incamp'd the next day, in order to receive Intelligence. That Village stands upon the brink of a little Lake, in which the Savages fish great quantities of Pikes and Gudgeons.2 I found only thirty or forty Men fit for War in the place, for the rest were gone a Beaver-hunting fome days before. The 7th I reimbarq'd, and rowing hard made in the Evening the little Lake of Malominis, where we kill'd Bucks and Bustards enough for Supper. We went ashoar that Night, and built Hutts for our selves upon a point of Land that shoots out; by break of day I went in a Canow to the Village, and after an hours Conference with some of the Savages, presented 'em with two Rolls of Tobacco, and they by way of Acknowledgment, made me a present of two or three Sacks of Oatmeal: For the fides of

¹The Grand Kakaling, twenty-one miles from the mouth of Fox River, was a series of rapids, the river falling fifty-two feet in the course of a mile. The name signified "the fishing ground for pickerel." The modern town of Kaukauna is on the river bank at this place. See Tanner, "Early Kaukauna" in Wis. Hist. Soc. Proc., 1899, pp. 212-217. The other rapids of Fox River, ascending from the mouth, were those at De Pere, Little Kakalin (now called Little Rapids), the Croche (above Wrightstown), Grand Kakalin (at Kaukauna), Little Chute (still so named), the Cedars (at Kimberly), Grand Chute (at Appleton), and Winnebago Rapids (at Neenah). See Jes. Rel., liv, p. 306.—Ed.

² The Kickapoo were an Algonquian tribe closely associated with the Mascoutin. They were first encountered in Wisconsin, but drifted over various portions of Michigan and Illinois, finally crossing the Mississippi (about 1725), and making their homes in Iowa. See Wis. Hist. Colls., xvi, xvii, index. A remnant of this tribe still exists upon reservations in Kansas and Oklahoma. The village mentioned here by Lahontan is not described by his contemporaries. It would seem to have been on Lake Winnebago, between Neenah and Oshkosh.—ED.

the Lake are cover'd with a fort of Oats, which grows in tufts with a tall Stalk, and of which the Savages reap plentiful Crops.¹ The 9th I arriv'd at the foot of Outagamis Fort, where I found but [110] few People; however, they gave me a very kind Reception, for after dancing the Calumet before the Door of my Hutt, they made me a Present of Venison and Fish. Next day they convey'd me up the River, to the place where their folks were hunting the Beavers. The 11th we imbarq'd, and landed the 13th upon the shoar of a little Lake, where the Head of that Nation resided.² After we had rear'd up our Hutts, that General gave me a Visit, and inquir'd which way I intended to move. I made answer, that I was so far from designing to march toward the Nadouessian to contact the I should not come near 'em by 100 Leagues'; and to con-

¹The "Lake of Malhominis" was probably the present Grand Lake Butte des Morts, where, as now, grew great expanses of wild rice or oats. The French called the Menominee "Folle Avoines," the name for this plant (Zizania aquatica) which formed a staple food for Indians in the Northwest. See Jenks, "Wild-rice Gatherers of the Upper Lakes," in U. S. Bur. of Ethnol. Report, No. 19. Father Allouez mentioned the wild rice in this lake on his journey of 1670. See Jes. Rel., liv, pp. 217–219, 307.—ED.

² The location of the Outagami or Fox Indian villages has been much discussed. See *Wis. Hist. Colls.*, xvi, p. 39. The most that can be said is, that they were probably in Waupaca County, on Wolf River, or some of its affluents.

The Outagami or Fox (Fr., Rénard) Indians were of Algonquian stock, first encountered in Wisconsin, which was their permanent home until driven by the French across the Mississippi, about the middle of the eighteenth century. Their wars upon the French (1712-47) undermined the empire of the latter in the Northwest. See Wis. Hist. Colls., xvii. In 1730 they amalgamated with the Sauk. Remnants of the Sauk and Fox tribes are still extant in Iowa, Nebraska, and Oklahoma.—ED.

³ Nadouessioux, usually abreviated to Sioux, was the name given by the Algonquian tribes to the great Western stock, who called themselves Dakota. The term Nadouessioux meant "snake-like ones," or "enemy." At this time they were hostile

firm the innocence of my Intentions, I pray'd him to fend fix Warriours to accompany me to the long River, which I defign'd to trace up to its Source. He reply'd that he was extream glad to find that I carry'd neither Arms nor Cloaths to the Nadouessious; that he saw I had not the equipage of a Coureur de Bois, but that on the contrary, I had some discovery in my view. At the same time he caution'd me not to venture too far up that Noble River, by reason of the multitudes of People that I would find there, though they have no stomach for War: He mean'd, that fome numerous Party might furprise me in the Night-time. In the mean time, instead of the fix Warriours that I defir'd, he gave me ten, who understood the Lingua, and knew the Country of the Eokoros, with whom his Nation had maintain'd a Peace of twenty years standing. I flay'd two days with this General, during which time he regal'd me nobly, and walk'd about with me to give me the Satisfaction of observing the disposure of the Cottages of the Beaverhunters; a description of which, you may expect in another place; I prefented him with a Fusee, twelve Flint-stones, two pound of Powder, four pound of Ball, and a little Axe, and I gave each of his two Sons a [111] great Coat, and a Roll of Brasil Tobacco. Two of the ten Warriours that he gave me, could fpeak the Language of the Outaouas, which I was well pleas'd with; not that I was a stranger to their own Language, for between that and the Algonkin there is no great difference,

to the Fox, but in their eighteenth-century wars upon the French were their allies. For information concerning the Siouan people, see references in Hennepin, New Discovery, p. 225, note.—ED.

but in regard that there were feveral words that puzled me. My four Outaouas were transported with this little Reinforcement, and were then so incouraged, that they told me above four times, that we might venture safely so far as the Plantation of the Sun. I embarqed with this small Guard the 16th about Noon, and arriv'd that Night at the Land-carriage of Ouisconsinc, which we finish'd in two days, that is, we left the River of Puants, and transported our Canows and Baggage to the River Ouisconsinc, which is not above three quarters of a League distant, or thereabouts. I shall say nothing of the River we left, but that 'twas Muddy, full of Shelves, and inclosed with a steep Coast, Marshes, and frightful Rocks.

The 19th we embarqu'd upon the River Ouisconsine, and being favour'd by a flack Current, arriv'd in four days at the place, where it empties it felf into the River Missipi, which is about half a League broad in that part. The force of the Current, and the breadth of that River, is much the same as that of the Loire. It lies North-East, and South-West; and its sides are adorn'd with Meadows, lofty Trees and Firs. I observ'd but two Islands upon it, though there may be more,

¹Lahontan certainly allows too little time for the passage from the Outagami village to the Fox-Wisconsin portage — not less than 100 miles, following the meanderings of the river.

The Fox-Wisconsin portage was a noted place in the early history of Western discovery. Apparently Radisson and Groseilliers were (1655) the first white men to traverse it. Marquette describes it in 1672. A contemporary writer (1682) says it was "through an oak grove and a flooded meadow."—Wis. Hist. Colls., xvi, p. 106. The portage was about a mile in length; later, the French built a corduroy road through the swamp, and established a rude wagon carriage for their batteaux.—Wis. Hist. Colls., x, pp. 221, 222. A government ship canal now spans the distance.—Ed.

which the darkness of the Night hid from us as we came down. The 23d we landed upon an Island in the River Missippi, over against the River I spoke of but now, and were in hopes to find some wild Goats there, but had the ill fortune to find none. The day after we crost to t'other side of the River, sounding it every where, as we had done the day before, and found nine foot water in the shallowest place. The [112] 2d of November we made the Mouth of the Long River, having sirst stem at lowest Ebb. In this little passage we kill'd several wild Beeves which we broil'd, and catch'd several large Dabs. On

¹ The distance from the portage to the mouth of the Wisconsin is 145 miles. Its stage of water was in Lahontan's time doubtless much higher than now, although early canoeists speak of being embarrassed by its numerous shifting sand-bars. Until the depletion of the great pine forests in north-central Wisconsin, it was an important lumbering stream. From the time of the erection of Wisconsin Territory (1836) until about 1890 there was much popular agitation in favor of dredging both the Fox and Wisconsin, in order to connect Lake Michigan with Mississippi River - in other words, adapting what was, in the French regime, the most popular fur-trade route between the great lakes and the great river, to the requirements of modern steam navigation. Large sums of money have been spent by the federal government in surveys on the sprawling and sand-bar-ridden Wisconsin, and in a lockage system on the lower Fox; but it has at last come to be recognized by most engineers that the route is impracticable without an unwarranted expenditure of public funds. The Fox as far up as Lake Winnebago has a strong current, and its rapids are the basis of the present federal-built water powers; the upper Fox is sluggish, shallow, and frequently fringed with wild-rice swamps. There is to-day occasional navigation by flat-bottomed steamers as far as Berlin, but only small launches can proceed to the portage. On the Wisconsin, which in spring and autumn overflows to the width of a mile or more, steam craft are seldom seen; the passage of a small launch, perhaps once or twice a season, arousing general curiosity. Lahontan's description, although brief, is not inexact, and appears to be that of one who had seen the alternating cliffs and meadows which border the Wisconsin, one of the most beautiful of Western streams. See chapters on the Fox-Wisconsin waterway in Thwaites, Down Historic Waterways (Chicago, new ed., 1903). - ED.

the 3d we enter'd the Mouth of the Long River, which looks like a Lake full of Bull-rushes; we found in the middle of it a narrow Channel, upon which we steer'd till Night, and then lay by to fleep in our Canows. In the Morning I enquir'd of my ten Outagamis, if we had far to fail before we were clear of the Rushes, and receiv'd this answer, that they had never been in the Mouth of that River before, though at the same time they affur'd me, that about twenty Leagues higher, the Banks of it were clad with Woods and Meadows. But after all we did not fail so far, for about ten a Clock next Morning the River came pretty narrow, and the Shoar was cover'd with lofty Trees; and after continuing our course the rest of that day, we had a prospect of Meadows now and then. That same Night we landed at a point of Land, with a defign to drefs our broil'd Meat, for at that time we had none fresh. The next day we stop'd at the first Island we faw, in which we found neither Man nor Beaft; and the Evening drawing near, I was unwilling to venture far into it, fo we e'en contented our felves with the catching of some forry Fish. The 6th a gentle Gale fprung up, which wafted us to another Island about 12 Leagues higher, where we landed. Our paffage to this place was very quick, notwithstanding the great calm that always prevails upon this River, which I take to be the least rapid River in the World. But the quickness of the passage was not the only furprifal, for I was amaz'd that I faw no Harts, nor Bucks, nor Turkeys, having met with 'em all along in the other parts of my Discovery. The 7th the same Wind drove us [113] to a third Island, that lay ten or twelve Leagues off the former,

which we quitted in the Morning. In this third Island our Savages kill'd thirty or forty Pheasants, which I was not ill pleas'd with.

The 8th the Wind proving unferviceable to us, by reason that 'twas intercepted by Hills cover'd with Firs, we ply'd our Oars; and about two in the Afternoon, descry'd on the left Hand large Meadows, and some Hutts at the distance of a quarter of a League from the River. Upon this Discovery, our Savages and ten of the Soldiers jump'd upon the shoar, and directed their course to the Houses, where they found fifty or fixty Huntsmen prepar'd to receive 'em, with their Bows and Arrows. As foon as the Huntsmen heard the voice of the Outagamis, they threw down their Arms, and prefented the Company with some Deer that they had just kill'd, which they likewife help'd to carry to my Canows. The Benefactors were some of the Eokoros, who had left their Villages, and come thither to hunt. I presented 'em, more out of Policy, than Acknowledgment, with Tobacco, Knives and Needles, which they could not but admire. Upon this, they repair'd with expedition to their Villages, and gave their Affociates to understand, what a good fort of People they had met with; which had fo much influence, that the next day towards the Evening, there appear'd upon the River fide above two thousand Savages, who fell a dancing as foon as they descry'd us. Thereupon, our Outagamis went ashoar, and after a short Conference, some of the principal Savages imbarqu'd on board of our Canows, and fo we all fleer'd to the chief Village, which we did not reach till Midnight. I order'd our Hutts to be made

up on a point of Land near a little River, at the distance of a quarter of a League from the Village. Though the Savages press'd me extreamly to lodge in one of their Villages, yet none [114] went with 'em but the Outagamis, and the four Outaouas, who at the same time caution'd the Savages not to approach to our Camp in the Night-time. Next day I allow'd my Soldiers to refresh and rest themselves; and went my self to visit the Grandees of this Nation to whom I gave Presents of Knives, Ciffars, Needles, and Tobacco. They gave me to understand, that they were infinitely well pleas'd with our arrival in their Country, for that they had heard the Savages of other Nations speak very honourably of the French. I took leave of 'em on the 12th, and fet out with a Convoy of five or fix hundred Savages, who march'd upon the shoar, keeping pace with our Canows. We pass'd by another Village that lay to the right Hand, and stop'd at a third Village that was five Leagues distant from the first, but did not disimbarque: For all that I defign'd, was to make a Prefent to the leading Men of the Village, from whom I receiv'd more Indian Corn, and broil'd or dry'd Meat, than I had occasion for. In fine, I pass'd from Village to Village without stopping, unless it were to incamp all Night, or to present the Savages with some Trinkets; and so steer'd on to the last Village, with a defign to get some Intelligence. As soon as we arriv'd at the end of this Village, the Great Governour, who indeed was a venerable old Gentleman, sent out Hunters to bring us good Cheer. He inform'd me, that fixty Leagues higher I should meet with the Nation of the Essanapes, who wag'd War with him; that if

it had not been for their being at War, he would have given me a Convoy to their Country; that, however he mean'd to give up to me fix Slaves of that Country, which I might carry home, and make use of as I saw occasion; and that in sailing up the River, I had nothing to fear, but the being surpriz'd in the Night-time. In fine, after he had instructed me in several very useful Circumstances, I immediately [115] made every thing ready for my Departure.

The Commanders of this People acquainted me, that they had twelve Villages peopled by 20000 Warriours; that their number was much greater before the War, which they wag'd at one time with the Nadonessis, the Panimoba, and the Essanapes. The People are very civil, and so far from a wild Savage temper, that they have an Air of Humanity and Sweetness. Their Hutts are long, and round at the top, not unlike those of our Savages; but they are made of Reeds and Bulrushes, interlac'd and cemented with a fort of fat Earth. Both the Men and the Women go naked all over, excepting their Privities. The Women are not so handsom, as those who live upon the Lakes of Canada. There seems to be something of Government and Subordination among this People; and they have their Houses fortified with the branches of Trees, and Fascines strengthen'd with fat Earth.

The 21st we imbarqu'd at the break of day, and landed that Night in an Island cover'd with Stones and Gravel, having pass'd by another at which I would not put in, because I would not slight the opportunity of the Wind, which then stood very fair. Next day the Wind standing equally fair, we set out

and continued our course all that Day, and the following Night; for the fix Essanges inform'd us, that the River was clean, and free from Rocks and Beds of Sand. The 23 we landed early in the Morning on the right fide of the River, in order to careen one of our Boats that sprung a Leak. While that was a doing, we drest some Venison that had been prefented me by the Commander of the last Village of the Eokoros; and the adjacent Country being replenish'd with Woods, the Savages of our Company went a shooting in the Forests; but they saw nothing but small Fowls, that they did not think fit to shoot at. As soon as we reimbarqu'd, the Wind fell all of a fudden, and so [116] we were forc'd to ply the Oars; but most of the Crew having slept but little the Night before, they row'd but very faintly, which oblig'd me to put in at a great Island two Leagues higher; the fix Essanges Slaves having inform'd me, that this Island afforded great plenty of Hares, which I found to be true. These Animals had a lucky Instinct in taking shelter in this Island, for there the Woods are fo thick, that we were forc'd to fet fire to feveral places, before we could dislodge 'em.

Having made an end of our Game, my Soldiers fed heartily, and thereupon fell so sound asleep, that I could scarce get 'em wak'd upon a false Alarm, occasion'd by a Herd of Wolves that made a noise among the Thickets upon the Continent. We reimbarqued next day at ten a Clock in the Morning, and did not run above twelve Leagues in two days, by reason that the Savages of our Company would needs walk along the River side with their Guns, to shoot Geese and Ducks; in

which they had very good Success. After that we incampt just by the Mouth of a little River on the right Hand, and the Essanges Slaves gave me notice, that the first of their Villages was not above fixteen or eighteen Leagues off. Upon this Information, I sent, by the advice of the Savages of our Company, two of the Slaves to give notice of our arrival. The 26th we row'd briskly, in hopes to reach the first Village that day; but being retarded by the huge quantities of floating Wood, that we met in several places, we were forc'd to continue all Night in our Canows. The 27th about ten or eleven a Clock we approach'd to the Village, and after putting up the great Calumet of Peace upon the Prow of our Canows, lay upon our Oars.

Upon our first appearance, three or four hundred Essanapes came running to the shoar, and, after dancing just over against us, invited us ashoar. As soon [117] as we came near the shoar, they began to jump into our Canows; but I gave 'em to know by the four Essanapes Slaves, that I desir'd they should retire, which they did immediately. Then I landed, being accompany'd with the Savages of our Company, namely, the Outagamis, and the Outaouas, and with twenty Soldiers. At the same time I gave orders to my Sergeants, to land and post Centries. As we stood upon the shoar, all the Essanapes prostrated themselves three or four times before us, with their Hands upon their Foreheads; after which we were convoy'd to the Village with such Acclamations of Joy, as perfectly stun'd us. Upon our arrival at the Gate, our Conductors stop'd us, till the Governour, a Man of sifty years of Age,

march'd out with five or fix hundred Men arm'd with Bows and Arrows. The Outagamis of my Company perceiving this, charg'd 'em with Insolence in receiving Strangers with their Arms about 'em, and call'd out in the Eokoros Language, that they ought to lay down their Arms. But the Essanapes Slaves that I had fent in the day before, came up to me, and gave me to understand, that 'twas their custom to stand to their Arms on fuch occasions, and that there was no danger in the case. However, the obstinate Outagamis oblig'd us to retire immediately to our Canows: Upon which the Leading Officer, and the whole Battalion, flung their Bows and Arrows afide all on a fudden. Then I return'd, and our whole Company enter'd the Village with their Fusees in their Hands, which the Savages admir'd mightily. The Leader of the Savages conducted us to a great Hutt, which look'd as if no body had liv'd in it before. When I and my twenty Soldiers had enter'd the place, they stop'd the Outagamis, affirming, that they did not deserve the priviledge of entring within the Cottage of Peace, fince they had endeavour'd to create a difference, and occasion [118] a War between us and the Essanapes. In the mean time I order'd my Men to open the Door, and to call out to the Outagamis, that they should offer no manner of Injury: But the Outagamis in stead of coming in, press'd me to return with all expedition to the Canows, which accordingly I did, without loss of time, and carry'd with me the four Essanapes Slaves, in order to leave 'em at the first Village we came to. We had no fooner imbarqued, than the two other Slaves came to acquaint me that the Governor would stop me in his River; but the Outagamis made answer, that he could not do that, without throwing a Mountain into it. In fine, we did not stand to dispute the matter; and tho' 'twas then late, we row'd straight to the next Village, which lay about three Leagues off. During the time of this passage, I us'd the precaution of taking from my fix Slaves an exact information of the Constitution of their Country, and particularly of the principal Village. They having assur'd me, that the Capital Canton was seated upon a fort of a Lake, I took up a Resolution of not stopping at the other Villages, where I should only lose time, and lavish my Tobacco, and steering directly to the Metropolitan in order to complain to their Generalissimo.

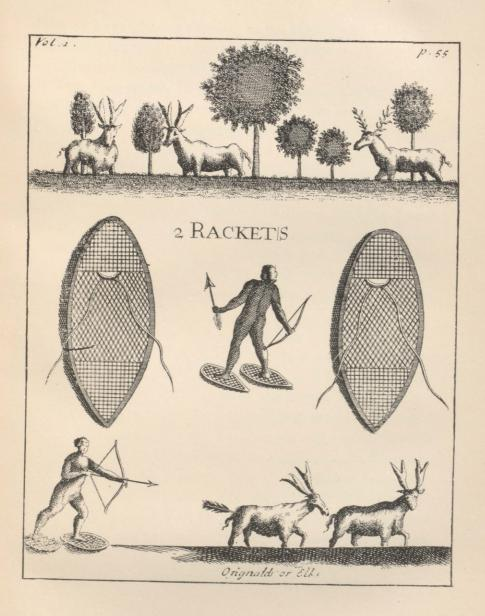
We arriv'd at the Capital Canton on the 3d of November, and there met with a very honourable Reception. The Outagamis of our Company complain'd of the affront they had receiv'd; but the Head General being already inform'd of the matter, made answer, that they ought to have carry'd off the Governour or Leading Officer, and brought him along with them. In passing from the first Village to this we run fifty Leagues, and were follow'd by a Procession of People, that were much more sociable than the Governour that offer'd us that Affront. After our Men had sitted up our Hutts at [119] the distance of a Cannon shot from the Village; we went in a joynt body with the Outagamis and the Outaouas, to the Cacick of that Nation; and in the mean time the Essanapes Slaves were brought before him by ten of my Soldiers.


¹ According to Lahontan's own chronology this should be December, not November. — ED.

I was actually in the presence of this petty King, when these Slaves spent half an hour in prostrating themselves several times before him. I made him a Present of Tobacco, Knives, Needles, Ciffars, two Firelocks with Flints, fome Hooks, and a very pretty Cutlas. He was better fatisfied with these trifling things, which he had never feen before, than I could have been with a plentiful Fortune. He testified his Acknowledgment of the Gift, by a Counter-present that was more solid, though not much more valuable, as confifting of Peafe, Beans, Harts, Roe-bucks, Geefe and Ducks, of which he fent great plenty to our Camp: And indeed, we were extreamly well fatisfied with fuch a feafonable Prefent. He gave me to know, That, fince I defign'd to visit the Gnacsitares, he would give me a Convoy of two or three hundred Men: That the Gnachtares were a very honest fort of People; and that both they and his People were link'd by a common interest in guarding off the Mozeemlek, which were a turbulent and warlike Nation. He added, that the Nation last mention'd were very numerous; that they never took the Field without twenty thousand Men at least: That to repref the Incursions and Insults of that dangerous Enemy, the Gnacstares and his Nation had maintain'd a Confederacy for fix and twenty years; and that his Allies (the Gnacsitares) were forc'd to take up their Habitation in Islands, where the Enemy cannot reach 'em. I was glad to accept of his Convoy, and return'd him many thanks. I ask'd four Pirogues of him, which he granted very frankly, allowing me to pick and choose that number out of fifty. Having thus concerted my Measures, I [120] was resolv'd

to lose no time; and with that view order'd my Carpenters to plane the Pirogues; by which they were thinner and lighter by one half. The poor innocent People of this Country, could not conceive how we work'd with an Axe; every stroke we gave they cry'd out, as if they had seen some new Prodigy; nay, the firing of Pistols could not divert 'em from that Amazement, though they were equally strangers both to the Pistol and the Axe. As soon as my Pirogues were got ready, I left my Canows with the Governour or Prince, and beg'd of him that they might remain untouch'd by any body; in which point he was very faithful to me.

I cannot but acquaint you in this place, that the higher I went up the River, I met with more discretion from the Savages. But in the mean time I must not take leave of the last Village, without giving some account of it. 'Tis bigger than all the rest, and is the Residence of the Great Commander or Generalissimo, whose Apartment is built by it self towards the fide of the Lake, and furrounded with fifty other Apartments, in which all his Relations are lodg'd. When he walks, his way is strow'd with the leaves of Trees: But commonly he is carry'd by fix Slaves. His Royal Robes are of the same Magnificence with those of the Commander of the Okoros: For he is naked all over, excepting his lower parts, which are cover'd with a large Scarf made of the barks of Trees. The large extent of this Village might justly intitle it to the name of a City. The Houses are built almost like Ovens, but they are large and high; and most of 'em are of Reeds cemented with fat Earth. The day before I left this place, as I was walking about, I faw





thirty or forty Women running at full speed; and being surpris'd with the spectacle, spoke to the Outagamis to order my four Slaves to see what the matter was; for these Slaves were my only Interpreters in [121] this unknown Country. Accordingly they brought me word, that 'twas some new married Women, who were running to receive the Soul of an old Fellow that lay a dying. From thence I concluded, that the People were Pythagoreans; and upon that Apprehension, ask'd 'em how they came to eat Animals, into which their Souls might be transfus'd: But they made answer, that the Transmigration of Souls is always consin'd to the respective Species, so that the Soul of a Man cannot enter into a Fowl, as that of a Fowl cannot be lodg'd in a quadruped, and so on. The Okoros, of both Sexes, are fully as handsom and as clever, as this People.

December the 4th, I took leave of this Village, having ten Soldiers on board of my Pirogue, befides the ten Oumamis, the four Outaouas, and the four Essanges Slaves, that I have mention'd so often. Here ended the Credit and Authority of the Calumet of Peace, for the Gnacstares are not acquainted with that Symbol of Concord. The first day we had enough to do to run six or seven Leagues, by reason of the Bulrushes with which the Lake is incumber'd. The two following days we fail'd twenty Leagues. The 4th day a West-North-West wind surpris'd us with such a boisterous violence, that we were forc'd to put ashoar, and lay two days upon a fandy Ground,

¹ This must be a misprint for Outagamis, as no previous mention has been made of Oumanis (Miamis) accompanying him. — Ed.

where we were in danger of starving for Hunger and Cold; for the Country was fo barren, that we could not find a chip of Wood wherewith to warm our felves, or to drefs our Victuals; and as far as our Eye could reach, there was nothing to be feen but Fens cover'd with Reeds and Clay, and naked Fields. Having indur'd this Hardship we set out again, and row'd to a little Island, upon which we incamp'd, but found nothing there but green Fields; however, to make some amends we fish'd up great numbers of little Trouts, upon which we fed very heartily. At last, after [122] failing fix days more, we arriv'd at the Point or Lands-end of that Island which you fee mark'd in my Map with a Flower-de-luce. 'Twas then the 19th day of December, and we had not yet felt all the rigorous Hardships of the Cold. As soon as I had landed and fitted up my Tents or Hutts, I detach'd my Essanapes Slaves to the first of the three Villages that lay before us; for I had avoided stopping at some Villages in an Island upon which we coasted in the Night-time. The Slaves return'd in a great Alarm, occasion'd by the unfavourable Answer they receiv'd from the Gnachtares, who took us for Spaniards, and were angry with them for conducting us to their Country. I shall not be minute in every Particular that happen'd, for fear of tyring your Patience. 'Tis sufficient to acquaint you, that upon the Report of my Slaves I immediately embark'd, and posted my self in another Island that lay in the middle between the great Island and the Continent; but I did not suffer the Essanapes to be in my Camp. In the mean time the Gnacstares fent expeditious Couriers to the People that live eighty

Leagues to the Southward of them, to defire they would fend some of their number to examine us; for that People were suppos'd to be well acquainted with the Spaniards of New Mexico. The length of the Journey did not discourage 'em, for they came as chearfully as if it had been upon a National Concern: and after taking a view of our Cloaths, our Swords, our Fusees, our Air, Complexion, and manner of Speech, were forc'd to own that we were not true Spaniards? These Confiderations, join'd to the Account I gave 'em of the Reasons upon which I undertook the Voyage, of the War we were ingag'd in against Spain, and of the Country to the Eastward that we posses'd; these, I say, had so much influence, as to undeceive 'em. Then they invited me to encamp in their Island, and brought me a fort of [123] Grain not unlike our Lentils, that grows plentifully in that Country. I thank'd 'em for their Invitation, and told 'em that I would not be oblig'd to distrust them, nor give them any occasion to distrust me. However, I cross'd with my Savages and ten Soldiers well arm'd; and after breaking the Ice in certain places (for it had freez'd hard for ten or twelve days) I landed within two Leagues of one of their Villages, to which I walk'd up by Land. 'Tis needless to mention the Particulars of the Ceremony with which I was receiv'd, it being the fame with what I describ'd upon other occasions; I shall only take occasion to acquaint you, that my Presents made a wonderful Impression upon the Minds of these People, whom I shall call a rascally Rabble, tho' at the same time they are the politest Nation I have yet feen in this Country. Their Governour bears the

Figure of a King more than any of the other Commanders of the Savages. He has an absolute Dominion over all the Villages which are describ'd in my Map. In this and the other Islands I saw large Parks, or Inclosures, stock'd with wild Beeves for the use of the People. I had an Interview for two hours together with the Governour, or the Cacick; and almost our whole Conference related to the Spaniards of New Mexico, who, as he affured me, were not distant from his Country above eighty Tazous, each of which is three Leagues. I must own indeed, I was as curious upon this Head as he was; and I wanted an Account of the Spaniards from him, as much as he did from me: In fine, we reciprocally inform'd one another of a great many Particulars relating to that Head. requested me to accept of a great House that was prepar'd for me; and his first piece of Civility confisted in calling in a great many Girls, and pressing me and my Retinue to serve our felves. Had this Temptation been thrown in our way at a more feafonable time, it had prov'd irrefiftible; but 'twas not an agreeable Mess [124] for Passengers that were infeebled by Labour and Want. Sine Cerere & Baccho friget Venus. After he made us fuch a civil Proffer, the Savages, upon my instance, represented to him, that my Detachment expected me at a certain hour, and that if I stay'd longer, they would be in pain for me. This Adventure happen'd on the 7th of January.

Two days after, the Cacick came to fee me, and brought with him four hundred of his own Subjects, and four Mozeem-lek Savages, whom I took for Spaniards. My Mistake was

occasion'd by the great difference between these two American Nations; for, the Mozeemlek Savages were cloath'd, they had a thick bushy Beard, and their Hair hung down under their Ears; their Complexion was fwarthy, their Address was civil and fubmissive, their Meen grave, and their Carriage engaging. Upon these Considerations I could not imagine that they were Savages, tho' after all I found my felf mistaken. These four Slaves gave me a Description of their Country, which the Gnachtares represented by way of a Map upon a Deer's Skin; as you fee it drawn in this Map. Their Villages stand upon a River that springs out of a ridge of Mountains, from which the Long River likewife derives its Source, there being a great many Brooks there which by a joint Confluence form the River. When the Gnachtares have a mind to hunt wild Beeves, they fet out in Pirogues, which they make use of till they come to the Cross mark'd thus (+) in the Map, at the Confluence of two little Rivers. The Hunting of the wild Bulls, with which all the Valleys are cover'd in Summer, is fometimes the occasion of a cruel War: For the other Cross (+) which you see in the Map is one of the Boundaries or Limits of Mozeemlek; and if either of these two Nations advances but a little beyond their Limits, it gives Rife to a bloody Engagement. The Mountains I spoke of but now, are fix Leagues broad, and fo high [125] that one must cast an infinity of Windings and Turnings before he can cross 'em. Bears and wild Beafts are their only Inhabitants.

The Mozeemleck Nation is numerous and puissant. four Slaves of that Country inform'd me, that at the distance of 150 Leagues from the Place where I then was, their principal River empties it felf into a Salt Lake of three hundred Leagues in Circumference, the mouth of which is about two Leagues broad: That the lower part of that River is adorn'd with fix noble Cities, furrounded with Stone cemented with fat Earth: That the Houses of these Cities have no Roofs, but are open above like a Platform, as you fee 'em drawn in the Map: That besides the abovemention'd Cities, there were above an hundred Towns, great and fmall, round that fort of Sea, upon which they navigate with fuch Boats as you fee drawn in the Map: That the People of that Country made Stuffs, Copper Axes, and feveral other Manufactures, which the Outagamis and my other Interpreters could not give me to understand, as being altogether unacquainted with such things: That their Government was Despotick, and lodg'd in the hands of one great Head, to whom the rest paid a trembling Submission: That the People upon that Lake call themselves Tabuglauk, and are as numerous as the Leaves of Trees, (fuch is the Expression that the Savages use for an Hyperbole:) That the Mozeemlek People supply the Cities or Towns of the Tabuglauk with great numbers of little Calves, which they take upon the abovemention'd Mountains: and, That the Tabuglauk make use of these Calves for several ends; for, they not only eat their Flesh, but bring 'em up to Labour, and make Cloaths, Boots, &c. of their Skins. They added, That 'twas their Misfortune to be took Prisoners by the Gnachtares in the War which had lasted for eighteen Years; but, that they hoped a Peace would be speedily concluded,

[126] upon which the Prisoners would be exchang'd, pursuant to the usual Custom. They glory'd in the possession of a greater measure of Reason than the Gnachtares could pretend to, to whom they allow no more than the Figure of a Man; for they look upon 'em as Beafts otherwife. To my mind, their Notion upon this Head is not fo very extravagant; for I observ'd so much Honour and Politeness in the Conversation of these four Slaves, that I thought I had to do with Europeans: But, after all, I must confess, that the Gnachtares are the most tractable Nation I met with among all the Savages. One of the four Mozeemlek Slaves had a reddish fort of a Copper Medal hanging upon his Neck, the Figure of which is represented in the Map. I had it melted by Mr. de Tonti's Gun-smith, who understood something of Mettals; but it became thereupon heavier, and deeper colour'd, and withal fomewhat tractable. I defir'd the Slaves to give me a circumftantial Account of these Medals; and accordingly they gave me to understand, that they are made by the Tahuglauk, who are excellent Artizans, and put a great value upon fuch Medals. I could pump nothing farther out of 'em, with relation to the Country, Commerce and Customs of that remote Nation. All they could fay was, that the great River of that Nation runs all along Westward, and that the salt Lake into which it falls is three hundred Leagues in Circumference, and thirty in breadth, its Mouth stretching a great way to the Southward. I would fain have fatisfied my Curiofity in being an eye-witness of the Manners and Customs of the Tabuglauk; but that being impracticable, I was forc'd to be instructed at

fecond hand by these Mozeemlek Slaves; who affur'd me, upon the Faith of a Savage, that the Tabuglauk wear their Beards two Fingers breadth long; that their Garments reach down to their Knees; that they cover their Heads with a sharppointed Cap; that they [127] always wear a long Stick or Cane in their hands, which is tipp'd, not unlike what we use in Europe; that they wear a fort of Boots upon their Legs which reach up to the Knee; that their Women never shew themselves, which perhaps proceeds from the same Principle that prevails in Italy and Spain; and, in fine, that this People are always at War with the puissant Nations that are feated in the Neighbourhood of the Lake; but withal, that they never disquiet the strowling Nations that fall in their way, by reason of their Weakness: An admirable Lesson for some Princes in the World, who are fo much intent upon the making use of the strongest hand.

This was all I could gather upon that Subject. My Curiofity prompted me to defire a more particular Account; but unluckily I wanted a good Interpreter: and having to do with feveral Perfons that did not well understand themselves, I could make nothing of their incoherent Fustian. I presented the poor miserable Slaves with something in proportion to the Custom of that Country, and endeavour'd to perswade 'em to go with me to Canada, by making 'em such Offers as in their esteem would appear like Mountains of Gold: but the love they had for their Country stifled all Perswasion; so true it is, that Nature reduc'd to its just Limits cares but little for Riches.

In the mean time it began to thaw, and the Wind chop'd about to the South-west; upon which I gave notice to the great Cacique of the Gnachtares, that I had a mind to return to Canada. Upon that occasion I repeated my Presents; in compensation of which, my Pirogues were stow'd with Beef as full as they could hold. This done, I embark'd, and cross'd over from the little Island to the Continent, where I fix'd a great long Pole, with the Arms of France done upon a Plate of Lead. I fet out the 26th of January, and arriv'd safe on the 5th of February in the Country [128] of the Essanapes. We had much more pleasure in failing down the River, than we had in going up; for we had the agreeable diversion of seeing feveral Huntsmen shooting the Water-Fowl, that are plentiful upon that River. You must know, that the Stream of the Long River is all along very flack and easie, abating for about three Leagues between the fourteenth and fifteenth Village; for there indeed its Current may be call'd rapid. The Channel is fo straight, that it scarce winds at all from the Head to the Lake. 'Tis true 'tis not very pleasant; for most of its Banks have a difmal Prospect, and the Water it self has an ugly Taste: but then its Usefulness attones for such Inconveniencies; for, 'tis navigable with the greatest ease, and will bear Barques of fifty Tun, till you come to that place which is mark'd with a Flower-de-luce in the Map, and where I put up the Post that my Soldiers christen'd la Hontau's Limit. March 2. I arriv'd in the Miffifipi, which was then much deeper and more rapid than before, by reason of the Rains and Land-floods. To fave the Labour of Rowing, we then

left our Boats to the Current, and arriv'd on the 10th in the Island of Rencontres, which took its Name from the Defeat of 400 Iroquese, accomplish'd there by 300 Nadouessis. The Story of the Encounter is briefly this: A Party of 400 Iroquese having a mind to surprise a certain People in the Neighbourhood of the Otentas (of whom more anon) march'd to the Country of the Illinese, where they built Canows, and were furnish'd with Provisions. After that they embark'd upon the River Missipi, and were discover'd by another little Fleet that was failing down the other fide of the fame River. The Iroquese cross'd over immediately to that Island, which is fince call'd Aux Rencontres. The Nadouessis, i. e. the other little Fleet, being suspicious of some ill Design, without knowing what People they were, (for they had no knowledge of the [129] Iroquese but by Hear-say; upon this suspicion, I say, they tugg'd hard to come up with 'em. The two Armies posted themselves upon the point of the Island, where the two Crosses are put down in the Map; and as foon as the Nadouessis came in fight, the Iroquese cry'd out in the Illinese Language, Who are ye? To which the Nadouessis answer'd, Some body: And putting the like Question to the Iroquese, receiv'd the same Anfwer. Then the Iroquese put this Question to 'em, Where are you a going? To hunt Beeves, reply'd the Nadouessis. But pray, fays the Nadouestis, what's your business? To bunt Men, reply'd the Iroquese. 'Tis well, says the Nadouessis, we are men, and so you need go no farther. Upon this Challenge the two Parties difembark'd, and the Leader of the Nadouessis cut his Canows

to pieces; and after representing to his Warriours that they behov'd either to Conquer or Die, march'd up to the Iroquese; who receiv'd 'em at first Onset with a Cloud of Arrows: But the Nadouessis having stood their first Discharge, which kill'd 'em eighty Men, fell in upon 'em with their Clubs in their hands, before the others could charge again; and fo routed 'em entirely. This Engagement lasted for two hours, and was fo hot, that two hundred and fixty Iroquese fell upon the spot, and the rest were all taken Prisoners. Some of the Iroquese indeed attempted to make their Escape after the Action was over; but the victorious General fent ten or twelve of his Men to purfue 'em in one of the Canows that he had taken: and accordingly they were all overtaken and drown'd. The Nadouessis having obtain'd this Victory, cut off the Noses and Ears of two of the cliverest Prisoners; and fupplying 'em with Fusees, Powder, and Ball, gave 'em the liberty of returning to their own Country, in order to give their Country-men to understand, that they ought not to employ Women to hunt after Men any longer.1

[130] The 12th we arriv'd at the Village of the Otentas, where we took in a plentiful Provision of Turkey Corn, of which these People have great store. They inform'd us, that their River was pretty rapid, and took its Rise from the neighbouring Mountains; and that the upper part of it was adorn'd with several Villages inhabited by the People call'd Panimaba,

¹ This tale appears to have been an invention of Lahontan; none of his contemporaries describes any such encounter between the Sioux and the Iroquois.—ED.

Paneassa, and Panetonka.¹ But considering that I was straitned for time, and that I saw no probability of learning what I wanted to know with reference to the Spaniards, I took leave of 'em the next day, which was the 13th, and in four days time, by the help of the Current and our Oars, made the River of the Missouris.² This done, we run up against the Stream of that River, which was at least as rapid as the Missipi was at that time; and arriv'd on the 18th at the first Village of the Missouris, where I only stop'd to make the People some Presents that procur'd me a hundred Turkeys, with which that People are wonderfully well stock'd.³ After that, we row'd hard against the Stream, and landed next night near the second Village. As soon as I arriv'd, I detach'd a Sergeant with ten Soldiers to convoy the Outagamis to the Village, while the rest of my Crew were busied in sitting up our

¹River Otentas is an early name for the Des Moines, so called from the tribe encountered near its mouth. Marquette's map shows the Otontantas, whom Shea, Early Voyages on the Mississippi (Albany, 1861), identifies with the Oto, evidently the same as the Authoutantas of LeClercq and Hennepin. The Oto were a Siouan tribe who by the beginning of the nineteenth century had migrated west of the Missouri, and were settled on Platte River with the remnant of the Missouri tribe. The Panimaha, Paneassa, and Panitonka were divisions of the Pawnees, of Caddoan stock. The Panimaha were later called Pawnee Loups. By the close of the eighteenth century they were all west of the Missouri.—ED.

² Missouri River was first seen at its mouth by Jolliet and Marquette, who called it Pekitanoui, meaning Muddy Stream. Marquette surmised that its upper waters might mingle with a stream flowing into the Vermillion Sea (Pacific Ocean).—ED.

³ The Missouri were a Siouan tribe first encountered near the mouth of their great river. It would be fruitless to attempt to locate the villages described by Lahontan; but later, the Missouri dwelt for many years near the mouth of Grand River. From this site they were driven late in the eighteenth century, and amalgamated with the Kansa and Oto. On the movements of all these tribes see Dorsey, "Migrations of Siouan Tribes," in Amer. Naturalist, xx, pp. 211-218.—ED.

Hutts and unloading our Canows. It happen'd unluckily that neither the Soldiers nor the Outagamis could make the Savages understand 'em; and the latter were just ready to fall upon 'em, when an old Fellow cry'd out, that the Strangers were not without more company, for that he had discover'd our Huts and Canows. Upon this, the Soldiers and the Outagamis retir'd in a great Consternation, and advis'd me to keep a strong Guard all night. About two a clock in the Morning two Men approach'd to our little Camp, and call'd in Illinese, that they wanted an Interview; upon which the Outagamis, being extreamly well fatisfied that there was some body among 'em who could understand what they said, reply'd [131] in Illinese, that they should be very welcome as soon as the Sun appear'd in the Horizon. Nevertheless, the Outagamis refented the former Affront so much, that they importun'd me all night long to fet fire to the Village, and put all the fcoundrel Inhabitants to the Sword. I made answer to 'em, that 'twas our business to be wifer than they, and to bend our Thoughts, not upon a fruitless Revenge, but upon the Discovery that we were then in quest of. At the break of Day the two Adventurers of the Night came up to us, and after putting Interrogatories to us for the space of two hours, invited us to come up to their Village. The Outagamis reply'd, that the Head or Governour of their Nation ought to have faluted us sooner: and this oblig'd 'em to go back to give him notice. After that we faw no body for three hours: but at last, when our Impatience was just beginning to boil, we perceiv'd the Governour, who accosted us in a trembling Posture. He was

accompany'd with some of his own Men, who were loaded with broil'd or dry'd Meat, Sacks of Turkey or Indian Corn, dry'd Raifins, and some speckled or particolour'd Buck-skins. In confideration of this Present, I made 'em another of less consequence. Then I brought on a Conference between the Outagamis of my Company and the two Night Messengers, in order to make some discovery of the Nature of the Country; but they still stop'd our Mouths with this Answer, that they knew nothing of the Matter, but that the other Nations that liv'd higher up were able to inform us. Had I been of the fame mind with the Outagamis, we had done noble Exploits in this Place: but I confider'd that 'twas my bufiness to purchase the Knowledge of several things, which I could not obtain by burning the Village. To be short, we re-embark'd that fame day, about two a clock in the Afternoon, and row'd about four Leagues up the River, where we made the River of [132] the Ofages, and encamp'd by its Mouth.1 That Night we had feveral false Alarms from the wild Beeves, upon which we made fufficient Reprifals afterwards; for the next day we kill'd many of 'em notwithstanding that it rain'd so heavily that we could scarce stir out of our Hutts. Towards the Evening, when the Rain was over, and while we were tranfporting two or three of these Beeves to our little Camp, we fpy'd an Army of the Savages upon a full March towards us.

¹ The Missouri was in early nomenclature frequently called "River of the Ozages"; but Lahontan seems here to refer to that now known as Osage River. The Osage Indians were of Siouan origin, closely akin to the Missouri and Kansa. Nearly 2,000 still live (1902) upon their reservation in Oklahoma. — ED.

Upon that, my Men began to entrench themselves, and to unload their Pieces with Worms, in order to charge 'em afresh; but one of the Pieces happening to go off, the whole Body of the Enemy disappear'd, some straggling one way, and some another: for these People were upon the same foot with the Nations that live upon the Long River, forafmuch as neither of them had ever feen or handled Fire-Arms. However, this Adventure mov'd the Outagamis fo much, that to fatisfie them, I was oblig'd to re-embark that very night, and return the same way that I came. Towards Midnight we came before a Village, and kept a profound Silence till Daybreak, at which time we row'd up to their Fort; and upon our entring there, and discharging our Pieces in the Air, the Women, Children, and superannuated Men, were put into such a Consternation, that they run from place to place calling out for Mercy. You must know, all their Warriours were abroad, and 'twas a Body of them that offer'd to attack us the day before. The Outagamis perceiving the Consternation of the Women and Children, call'd out, that they behov'd to depart the Village, and that the Women should have time to take up their Children. Upon that the whole Crew turn'd out, and we fet fire to the Village on all fides. This done, we purfu'd our Course down that rapid River, and enter'd the River Missipi on the 25th, early in the Morning: the 26th, about three a clock in the [133] Afternoon, we defcry'd three or four hundred Savages employ'd in the Hunting of Beeves, which swarmed in all the Meads to the Westward. As soon as the Hunters spy'd us, they made a fign that we should make

towards 'em. Being ignorant who, or how numerous they were, we made a halt at first; but at last we put in about a Musket-shot above 'em, calling out to 'em that they should not approach to us in a Body. Upon that, four of their number came up to us with a fmiling Countenance, and gave us to know, in the Ilinese Language, that they were Akansas. We could not but credit their Report, for they had Knives and Sciffars hanging upon their Necks, and little Axes about 'em, which the Ilinese present 'em with when they meet. In fine, being affur'd that they were of that Nation, which Mr. de la Salle and several other French-men were intimately acquainted with, we landed at the same place; and they entertain'd us first with Dancing and Singing, and then with all forts of Meat.1 The next day they shew'd us a Crocodile that they had knock'd in the head two days before, by a Stratagem that you'll find describ'd in another place: After that they gave us the diversion of a Hunting Match; for 'tis customary with them, when they mean to divert themselves, to catch the Beeves by the different Methods laid down in this Cut. I put some Questions to 'em relating to the Spaniards, but they could not refolve 'em. All that I learn'd from 'em was, that the Missouris and the Ofages are numerous and mischievous

¹The Akansas (Arkansas) was the name by which the French designated the great Siouan tribe of Quapaw. Dorsey (see p. 200, note 3, ante) thinks it was an Illinois term for all that stock who lived on the banks of the Ohio, whence the Quapaw moved southward (before 1540) to the region of the river now known as Arkansas. In the beginning of the nineteenth century numerous bands of Arkansas lived along the river of that name. About three hundred yet survive in Oklahoma. For La Salle's adventures among the Arkansas, see Membre's account in Shea, Discovery and Exploration of Mississippi Valley (New York, 1853), pp. 169-172.—ED.

Nations, equally void both of Courage and Honesty; that their Countries were water'd with very great Rivers; and, in a word, were too good for them.

After we had spent two days with them, we pursued our Voyage to the River Ouabach, taking care to watch the Crocodiles very narrowly, of which they had told us incredible Stories. The next day we enter'd the Mouth of that River, and sounded it, [134] to try the truth of what the Savages reported of its depth. In effect, we found there three Fathom and a half Water; but the Savages of our Company alledg'd, that 'twas more swell'd than usually.¹ They all agreed, that 'twas Navigable an hundred Leagues up, and I wish'd heartily, that my time had allow'd me to run up to its Source; but that being unseasonable, I sail'd up against the Stream, till we came to the River of the Illinese, which we made on the 9th of April with some difficulty, for the Wind was against us the first two days, and the Currents was very rapid.²

All I can fay of the River Missipi, now that I am to take leave of it, is, that its narrowest part is half a League over, and the shallowest is a Fathom and a half deep; and that

¹ The Ohio River was usually designated as the Wabash (Ouabache) below the mouth of the present river of that name. Marquette gave it the title Ouabouskiguo, which the French soon corrupted into Ouabache. The upper reaches of the Ohio were early known by the name it now bears. — ED.

² Jolliet and Marquette named the Illinois River St. Louis. Several names were later given it; Seignelay (by Hennepin), Rivière Divine, etc. For an explanation of these titles see Parkman, La Salle, p. 154 note. This river, about three hundred and fifty miles in length, is entirely in the state of the same name. Its easy navigation made it of much value as a connecting link between the great lakes and the Mississippi.—ED.

according to the information of the Savages, its stream is pretty gentle for seven or eight Months of the year. As for Shelves or Banks of Sand, I met with none in it. 'Tis full of Isles which look like Groves, by reason of the great plenty of Trees, and in the verdant season of the year afford a very agreeable prospect. Its Banks are Woods, Meadows and Hills. I cannot be positive, whether it winds much in other places; but as far as I could see, its course is very different from that of our Rivers in France; for I must tell you by the way, that all the Rivers of America run pretty straight.

The River of the Illinese is intitled to Riches, by vertue of the benign Climate, and of the great quantities of Deer, Roe-Bucks, and Turkeys that feed upon its brinks: Not to mention feveral other Beafts and Fowls, a description of which would require an intire Volume. If you faw but my Journal, you would be fick of the tedious particulars of our daily Adventures both in Hunting and Fishing divers species of Animals, and in Rencounters with the Savages. In short, the last thing I shall mention of this [135] River, is, that the Banks are replenish'd with an infinity of Fruit-Trees, which we faw in a difmal condition, as being strip'd of their verdure; and that among these Fruit-Trees, there are many Vines, which bear most beautiful Clusters of very large Grapes. I ate some of these Grapes dry'd in the Sun, which had a most delicious Taste. The Beavers are as unfrequent in this, as in the long River, where I faw nothing but Otters, of which the People make Furs for the Winter.

I set out from the Illinese River on the 10th of April, and

by the help of a West-South-West Wind, arriv'd in fix days at the Fort of Crevecoeur, where I met with Mr. de Tonti, who receiv'd me with all imaginable Civility, and is justly respected and honour'd by the Iroquefe. I stay'd three days in this Fort, where there were thirty Coureurs de Bois that traded with the Illinese. The 20th I arriv'd at the Village of the Illinese; and to lessen the drudgery of a great Land-carriage of twelve great Leagues, ingag'd four hundred Men to transport our Baggage, which they did in the space of four days, being incourag'd by a Bribe of a great Roll of Brafil Tobacco, an hundred pound weight of Powder, two hundred weight of Ball, and fome Arms, which I gave to the most considerable Men of their number. The 24th I arriv'd at Chekakou, where my Outagamis took leave of me in order to return to their own Country, being very well fatisfied with a Prefent I made 'em of some Fusees, and some Pistols.2 The 25th I reimbarqued, and by rowing hard in a Calm, made the River of the Oumamis on the 28th. There I met four hundred Warriours, upon the

¹ If Lahontan had really been at Tonty's fort on the Illinois, he would have known better than to call it Fort Crêvecœur. The latter was the fort built near the site of Peoria, Ill., on La Salle's first journey to Illinois, and destroyed by mutineering soldiers two months later (Jan.—March, 1680). Tonty was at this time in command at Fort St. Louis, built (1682) on "La Rocher" farther up the river near the present Utica. For its later history see p. 133, note 1, ante. Lahontan probably intended to say that Tonty was respected and honored by the Illinois, not the Iroquois, against whom he waged frequent wars.—ED.

² The portage at Chicago was first made known to the French by the voyage of Jolliet and Marquette, who returned to Mackinac by this route (1672). They reported it as very convenient for settlement (Jes. Rel., Iviii, pp. 105, 107); but La Salle wrote less favorably of the site, and that a canal would be very expensive. The connection between Chicago River and the Illinois is now secured by the Chicago drainage canal, between that city and Joliet, Ill. — Ed.

very fame place where Mr. de la Salle had formerly built a Fort.¹ These Warriours were then imploy'd in burning three Iroquese, who, as they said, deserv'd the Punishment; and invited us to share in the pleasure of the Show; for the Savages take it very ill if one [136] refuses the diversion of such real Tragedies. The Tragical spectacle made me shrink, for the poor wretches were put to inconceiveable Torture; and upon that I resolv'd to reimbarque with all expedition; alledging for an Apology, that my Men had great store of Brandy with 'em, and would certainly make themselves drunk, in solemnising their Victory, upon which they would be apt to commit disorders, that I could not possibly prevent. Accordingly I went immediately on board, and after coasting along the Lake, cross'd the Bay de l'Ours, and landed at Missilmakinac the 22d.²

I am inform'd by the Sieur de S. Pierre de Repantigni, who travel'd from Quebec hither upon the Ice, that Mr. de Denonville has took up a resolution of making a Peace with the Iroquese, in

¹ The River of the Miamis was that now known as St. Joseph, which flows into Lake Michigan in Berrien County, Mich. La Salle built a fort at this place in November, 1679, which was destroyed the next spring by the deserters from Fort Crêvecœur. In the autumn of the same year it was rebuilt by La Salle's lieutenant La Forest, and there the great explorer spent the ensuing winter. The Jesuits founded a mission to the Miamis about sixty miles up the river, near the present Niles, Mich. The mission and the fort afterwards built were known as St. Joseph. — Ed.

² The Bay de l'Ours qui Dort (Bay of Sleeping Bears) was that now called Grand Traverse Bay, Mich. This name appears upon nearly all French maps until the English conquest (1760). The first English maps designate it as Grand Bay; later, it acquired its present appellation. The French name was doubtless given because of a fancied resemblance in the rocky headlands to sleeping bears.—ED.

which he means to comprehend the other Nations that are his Allies; and with that view had given notice to his Allies, that they should not infest the Iroquese. He acquaints me further, that Mr. de Denonville has sent orders to the Governour of this place, to perswade the Rat, (one of the Commanders of the Hurons) to go down to the Colony, with a design, to have him hang'd; and that the Savage General being aware of the design, has made a publick Declaration, that he will go thither on purpose to desie him. Accordingly he designs to set out to Morrow with a great body of Outaouas, and some Coureurs de Bois, under the command of Mr. Dulbut. As for the Soldiers of my Detachment, I have dispers'd 'em in several Canows among the Savages, and the Coureurs de Bois; but having some business to adjust in this place, I am oblig'd to tarry my self seven or eight days longer.

This, Sir, is the true account of my little Voyage. I have related nothing but the Effential Circumstances; choosing to overlook the rest, which are so trisling, as to be unworthy of your Curiosity. [137] As for the *Illinese* Lake, 'tis three hundred Leagues in Circumserence, as you may see by the Scale of Leagues upon the Map. 'Tis seated in an admirable Cli-

¹ Jean Paul le Gardeur, sieur de St. Pierre de Repentigny, was grandson of a Norman gentleman of good family, who early settled in Canada; and, on his mother's side, of Jean Nicolet, first explorer of Wisconsin. He had seen service in the Northwest, probably under Du Luth. He was in 1689 sent by Denonville with orders for the destruction of Fort Frontenac, and distinguished himself as an officer in both King William's (1689-97) and Queen Anne's (1702-13) wars. In 1718 he built the French post at Chequamegon Bay, on Lake Superior. His son Jacques, second sieur de St. Pierre, was the officer whom Washington encountered upon the Allegheny (1753).—ED.

mate; its Banks are cloath'd with fine and tall Trees, and have but few Meads. The River of the Oumamis is not worth your regard. The Bay de l'Ours qui dort, is of an indifferent large extent, and receives the River upon which the Outaouas are wont to hunt Beavers every third year. In short, it has neither Shelves, Rocks, nor Banks of Sand. The Land which bounds it on the South side, is replenish'd with Roe-bucks, Deer, and Turkeys. Farewel, Good Sir: And assure your self, that 'twill always be a sensible pleasure to me, to amuse you with an account of the greatest Curiosities I meet with.

But now, Sir, I hope you will not take it ill, that the Relation I here give you, is only an Abridgment of my Voyage: For, in earnest, to be minute upon every particular Curiosity, would require more time and leifure than I can spare. I have here fent you a view of the substantial part; and shall afterwards hope for an opportunity of recounting to you by word of Mouth, an infinity of Adventures, Rencounters, and Observations, which may call up the reflecting faculty of thinking Men. My own Thought is too Superficial to philosophise upon the Origin, the Belief, the Manners and Customs of so many Savages; or to make any advances with reference to the extent of this Continent to the Westward. I have contented my felf with offering some thoughts upon the causes of the bad fuccess of the Discoveries, that several experienc'd Men have attempted in America, both by Sea and Land: And I flatter my felf, that my thoughts upon that head are just. The fresh Instances of Mr. de la Salle, and several other unlucky Discoverers, may afford a sufficient and seasonable caution to

[138] those, who for the future shall undertake to discover all the unknown Countries of this New World. 'Tis not every one that's qualify'd for such an Enterprise, non licet omnibus adire Corinthum. 'Twere an easie matter to trace the utmost limits of the Country that lies to the West of Canada, provided it be gone about in a proper Method. In the first place, instead of Canows, I would have such Adventurers to make use of certain Sloops of a peculiar Structure, which might draw but little Water, and be portable, as being made of light Wood; and withall carry thirteen Men, with 35 or 40 hundred weight of Stowage, and be able to bear the shock of the Waves in the great Lakes. Courage, Health, and Vigilance, are not sufficient of themselves to qualifie a Man for fuch Adventures; he ought to be posses'd of other Talents, which are rarely met with in one and the fame Person. The Conduct of the three hundred Men that accompany'd me upon this Discovery, gave me a great deal of trouble. It requires a large flock of Industry and Patience, to keep such a Company up to their Duty. Sedition, Mutinies, Quarrels, and an infinity of diforders frequently take place among those, who being in remote and folitary Places, think they have a right of using force against their Superiours. One must dissemble, and even that his Eyes upon occasion, leaft the growing Evil should be inflam'd: The gentlest Methods are the surest, for him that commands in Chief; and if any Mutiny or Seditious Plot is in view, 'tis the business of the inferior Officers to stifle it, by perswading the Mutineers, that the discovery of such things to the Commanding Officer, would create a great deal

of uneafiness. So, the chief Officer must still make as if he were ignorant of what passes, unless it be, that the slame breaks out in his Presence; then indeed he lies under an indispensible Obligation, of inflicting speedy [139] and private punishment, without his prudence directs him to put off the Execution, upon an apprehension of some pernicious consequences that may infue thereupon. In fuch Voyages he must overlook a thousand things, which upon other occasions he has all reason to punish. He must counterfeit a downright ignorance of their Intrigues with the She-Savages, of their Quarrels among themselves, of their negligence in not mounting the Guard, and not observing the other points of Duty; in a word, he must pretend to know nothing of an Infinity of such Disorders, as have no direct tendency to a Revolt. He ought to use the precaution of fingling out a Spy in his little Army, and reward him handfomly for a dexterous Intelligence as to all that happens; to the end that he may remedy the growing diforders either directly or indirectly. This Spie may by good management, and due fecrecy find out the Ringleader of a Club or Cabal; and when the Commanding Officer has receiv'd fuch fatisfaction upon the matter, that there's no room left to doubt of the Criminal's Demerit; 'twill then be very convenient to make away with him, and that with fuch management, that no body should know what became of him.

Farther: He ought to give 'em Tobacco and Brandy now and then, to ask their advice upon some occasions, to fatigue 'em as little as possible, to call 'em up to dance and make

merry, and at the fame time to exhort 'em to live in a good understanding with one another. The best Topick he can make use of for inforcing their Duty, is Religion, and the Honour of their Country, and this he ought to descant upon himself: For though I have a great deal of Faith in the power of the Clergy; yet I know that fort of Men do's more harm than good, in Voyages of this nature; and for that reason I'd choose to be without their Company. The Person [140] who undertakes to go upon a Discovery, ought to be very nice and cautious in the choice of his Men; for every one is not fit for his business. His Men ought to be between 30 and 40 years of Age, of a dry Constitution, of a peaceable Temper, of an active and bold Spirit, and inur'd to the fatigues of Voyages. The whole Retinue must consist of three hundred Men; and of that number there must be some Ship-Carpenters, Gunfmiths, and Sawyers with all their Tools; befides Huntsmen, and Fishermen with their Tackling. You must likewise have Surgeons among 'em, but their Cheft ought to contain nothing but Razours, Lancets, External Medicines for Wounds, Orvietan and Senna. All the Men of the Detachment, ought to be provided with Buff-Coats and Boots to turn the Arrows; for, as I intimated above, the Savages of the unknown Countries are strangers to Fire-Arms. They must be arm'd with a double barrel'd Gun, a double barrel'd Piftol, and a good long Sword. The Commanding Officer must take care to provide a fufficient quantity of the Skins of Deer, Elks, and Beeves, in order to be few'd together, and hung round his Camps

upon certain Stakes fix'd at convenient distances from one another. I had as many as would go round a square of thirty Foot every way; for each Skin being five Foot deep, and almost four Foot broad, I made two pieces of eight Skins a piece, which were rais'd and extended in a Minute. Besides these, he ought to carry with him some Pot-Guns of eight Foot in length, and fix in breadth; with two Hand-Mills for grinding the Indian Corn, Nails of all fizes, Pickaxes, Spades, Hatchets, Hooks, Soap, and Cotton to make Candles of. Above all, he must not forget to take in good store of Powder, Brandy, Brafil Tobacco, and fuch things as he must prefent to the Savages whose Country he discovers. Add to this Cargo, an Astrolabe, a Semicircle, several [141] Sea-Compasses, fome Simple, and fome of Variation, a Load-stone, two large Watches of three Inches Diameter; Pencils, Colours, and Paper, for making Journals and Maps, for the defigning of Land-Creatures, Fowl, Fish, Trees, Plants, Grain, and in a word, whatever feems worthy of his Curiofity. I would likewife advise him to carry with him some Trumpeters and Fidlers, both for animating his Retinue, and raifing the admiration of the Savages. With this Equipage, Sir, a Man of Sense, Conduct, and Action, I mean, a Man that's Vigilant, Prudent, Cautious, and above all, Patient and Moderate, and qualify'd for contriving Expedients upon all occasions; a Man, I say, thus qualify'd, and thus fitted out, may boldly go to all the Countries that lye to the West of Canada, without any apprehension of danger. As for my own part, I seriously declare,

that if I were posses'd of all these qualities, I should esteem it my happiness to be imploy'd upon such an Enterprise, both for the Glory of his Majesty, and my own Satisfaction: For the continu'd diversity of Objects, did so charm me in my Voyages, that I had scarce time to reslect upon the satigue and trouble that I underwent. I am,

SIR, Yours, &c.

[142] LETTER XVII.

Dated at Quebec September 28. 1689.

The Author sets out from Missilimakinac to the Colony, and describes the Country, Rivers, and Passes that he saw by the way. The Iroquese make a fatal incursion into the Island of Monreal: Fort Frontenac is abandon'd. Count Frontenac is sent to Canada, and the Marquis of Denonville is recall'd.

SIR,

left that place June the 8th, and set out for Monreal, accompany'd with twelve Outaouas, who were divided into two Canows, and row'd very hard. The 23d, I overtook the Coureurs de Bois in the River Creuse, who had got the start of me for some days. Mr. Dulbut us'd his utmost efforts to disswade me from going further with so weak a Retinue. He would have had me to go down along with him; and remonstrated to me, that if my twelve Conducters perceiv'd either in the Land-carriage or upon the Rivers, any thing that might call up an apprehension of falling into the hands of the Iroquese, they would desert me and the Canows, and sy to the

¹The Rivière Creuse—called by the English Deep River—is not a separate stream, but the long, deep, still part of the Ottawa River, extending for many miles above the Allumettes Rapids and Islands. Lahontan apparently gives that name to all of the Upper Ottawa or to the Mattawan.—ED.

Woods to avoid the Enemy. I rejected his Advice, though I had like to have repented of my resolution not long after; for according to his Prediction, my Canow-Men threaten'd to run away to the Forrests, at the Fall call'd Long Saut1: And indeed if they had done it, I had follow'd 'em, upon the reflection, that of two Evils a Man ought [143] to choose the least; but this Storm blew over. In the great River of the Outaouas, not far from the River of Lievre,2 I met Mr. de St. Helene at the Head of a Party of the Coureurs de Bois, who was bound for Hudson's Bay, in order to retake some Forts that the English had feiz'd upon.3 He acquainted me with the Prince of Orange's Expedition for England; and gave me to understand, that upon his arrival King James retir'd to France, and that the Prince was proclaim'd King, which feem'd to prefage a bloody and sharp War in Europe. I affure you, Sir, this piece of News furpriz'd me extreamly; and notwithstanding that I

¹This was the Long Sault of the Ottawa, not that of the St. Lawrence, for which see p. 68, note 1, ante. The former, about three miles in length, is on the Ottawa above the Lake of Two Mountains, and is now avoided by the Grenville Canal. It was at the lower end of these rapids that occurred the heroic defense of Canada by Dollard and his companions (1661). See Parkman, Old Régime in Canada, chap. 3.—ED.

² Rivière au Lièvre descends from the north and enters the Ottawa about three miles above the upper end of the Long Sault. — ED.

³ For Jacques le Moyne, Sieur de St. Hélène, see p. 118, note 1, ante. He was carrying supplies and despatches to his brother Iberville, who was in command of the forts which the French had captured (1686) in Hudson Bay. Two English ships had been sent to recover these; during St. Hélène's absence, Iberville succeeded in capturing both of these vessels, with their officers and crews. Iberville had sent messengers to the governor of Canada, who left Fort Albany (Fr., St. Anne) Jan. 5, 1689, and came overland on snowshoes. See Charlevoix, History of New France (Shea's trans.), iv, pp. 37-40.—ED.

had it from the Mouth of a Man, whose word I rely very much upon, yet I had all the difficulty in the World to make my self believe, that a Revolution of such Importance could be accomplish'd in so short a time, without the effusion of Blood; especially considering what a strict Alliance there was between our Court, and the Court of England, and how much 'twas the interest of both these Monarchs to give mutual affistance to one another. July the 9th I arriv'd at Monreal, after venturing down several fearful Cataracts in the River of the Outaouas, and induring the hardships of sisteen or twenty Land-carriages, some of which are above a League in length.

The Navigation is prety fure from Mishimakinac to the River des François; for in coasting along the Lake of Hurons, we meet with an infinity of Islands, which serve for a shelter. But in going up that River, there's some difficulty, for it has sive Cataracts which oblige us to turn out and carry all overland for thirty, sifty, and a hundred Paces. Having pass'd that River, we enter'd the Lake of the Nepicerinis, from whence we are forc'd to transport our Canows and Baggage two Leagues over-land, to another River which has six or seven Water-salls that we commonly shoot.² From that River we

¹ The distance from Mackinac to the mouth of French River, in Georgian Bay, is nearly 200 miles, taking as direct a course as possible among the islands of the North Channel. French River (River des Français) was so called because it was the accustomed waterway of the French voyageurs, who on account of the hostility of the Iroquois, found the difficult route via the Ottawa, Lake Nipissing, and French River more practicable than the Great Lakes. — ED.

² French River is fifty-five miles long, and filled with rapids and falls. Lake Nipissing was named from the tribe of Algonquian Indians first encountered on its banks, some of whose descendants still live on a reservation on the north bank of the

have another [144] Land-carriage to the River Creuse, which falls with rapid Currents into the great River of the Outaouas, near a place call'd Mataouan.1 We continue our course upon this great River, till we come to the point of the Island of Monreal, where 'tis lost in the great River of St. Laurence. These two Rivers joyn one another with very gentle Streams, and quitting their fearful Channels form the little Lake of St. Louis. I thought to have loft my Life at the fall, call'd the fall of St. Louis, about three Leagues from Monreal, for our Canow having overfet in the Eddy, I was carry'd by the Current to the foot of that Cataract, from whence the Chevalier de Vaudreuil drag'd me out by a great chance.2 The Canows and the Skins belonging to the fix Savages were loft; and one of the Savages was drown'd. This is the only time I was in danger, through the whole course of my Voyages. As soon as I landed here, I repair'd with diligence to a Tavern to refresh my felf, and to make up the loffes I had fustain'd by a necessary Abstinence. The next day I waited upon Mr. de Denonville,

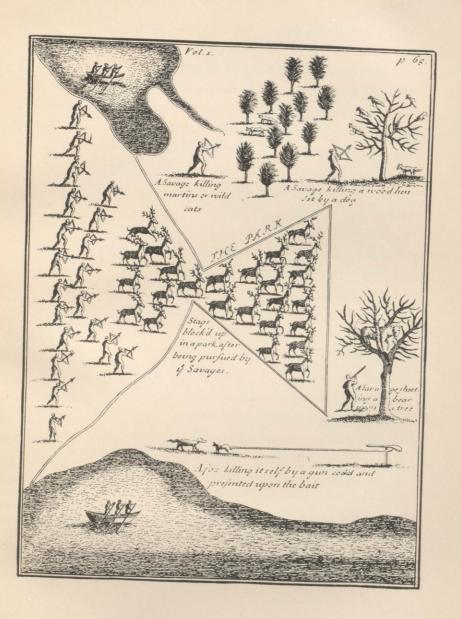
lake. From the eastern end of this lake, the route lay for a mile and a half along Rivière de Vase (Muddy River), whence the Portage au Vase, of about four miles, led over the watershed to Trout Lake, the source of River Mattawan. This river flows east into the Ottawa, is about thirty-four miles long, and has in it fourteen rapids, some of which are very difficult. For details of this route, see Alexander Henry, Travels and Adventures (Bain ed.), pp. 28-37; Mackenzie, Voyages through the Continent of North America (London, 1801), pp. xxix-xxxvii. — ED.


¹ Mattawan is now a town at the junction of River Mattawan with the Ottawa; it is three hundred miles from Montreal. Champlain utilized this route in his voyage to the Hurons (1615).—ED.

² For Lake St. Louis and the fall of the same name, see p. 66, note 1, ante. Lachine Rapids were frequently dangerous to the returning voyageur, who had escaped all the perils of the upper country. Jolliet here lost his papers on his return from the famous exploration of 1673.—Ed.

and Mr. de Champigni, to whom I gave an account of my Voyages, and withal, gave in the News that a great company of the Coureurs de Bois and Savages would arrive very speedily; which they did accordingly after fifteen days. The Rat I mention'd above came down hither, and return'd home notwithstanding the threats that were levell'd against him. By this Adventure, he shew'd that he laugh'd at their Intrigues. But now that I have mention'd his name, I cannot forbear mentioning a malicious Stratagem that this cunning Savage made use of last year, to prevent the conclusion of a Peace between Mr. de Denonville and the Iroquese.

This Savage is the general and chief Counfellour of the Hurons; he is a Man of forty years of Age, and brave in his way. When he found himself [145] press'd and importun'd by Mr. de Denonville, to enter into the Alliance concluded in the year 1687, that I took notice of before; he at last comply'd with his defire, with this referve, that the War should not be put to an end till the Iroquese were totally routed. This clause the Governour promis'd to make good, and gave him affurances to that purpose on the 3d of September, in the same year, which happen'd about two days before I fet out from Niagara, upon my Voyage to the great Lakes. This Savage-General relying upon Mr. de Denonville's promise, march'd from Missilimakinac at the Head of an hundred Warriours as I infinuated in my 14th Letter, in order to invade the Iroquese Country, and atchieve fome glorious feats among 'em. In the mean time, to carry on his defign the more cautiously, he thought it proper to pass by the way of Fort Frontenac, where





he might receive some intelligence. Upon his arrival at this Fort, the Governour told him that Mr. de Denonville was negotiating a Peace with the five Iroquese Nations, whose Embaffadors and Hostages he expected in a short time, in order to conclude and ratifie the Peace, he having orders to conduct 'em to Monreal: And that upon that Confideration, 'twas most proper for him and his Warriours to return home, and to pass no further. The Savage General was mightily surpris'd with this unexpected piece of News; especially confidering that by the means of that Peace, he and his Nation would be given up as a Sacrifice for the Wellfare of the French. When the Governor had made an end of his Remonstrance, the Rat acknowledg'd, that what he offer'd was very reasonable, but withal, that instead of following his Advice, he would go and tarry for the Iroquese Embassadours and Hostages at the Cataracts, by which they were oblig'd to país. He had not tarry'd there above five or fix days, before the unhappy Deputies [146] arriv'd with a Train of forty young Men, who were all either kill'd or taken as they difembarqued. The Prisoners were no sooner fetter'd, than this crafty General of the Hurons represented to 'em, that the French Governour had fent him notice to take up that Post, in order to lie in wait for a Party of fifty Warriours, that were to pass that way at a certain set time. The Iroquese being much furpris'd with the apprehension of the perfidiousness that he charg'd upon Mr. de Denonville, acquainted the Rat with the defign upon which they came. Upon that the Rat counterfeited a fort of Rage and Fury; and to play his Cards

the better, flew out in invectives against Mr. de Denonville, declaring, that fome time or other he would be reveng'd upon that Governour, for making him the Instrument of the most barbarous Treachery that ever was acted. Then he fix'd his Eyes upon all the Prisoners, among whom was the chief Embassadour call'd Theganesorens,1 and spoke to this purpose; Go my Brethren, though I am at War with you, yet I release you, and allow you to go home. 'Tis the Governour of the French that put me upon this black Action, which I shall never be able to digest, unless your five Nations revenge themselves, and make their just Reprifals. This was fufficient to convince the Iroquese of the fincerity of his words; and they affur'd him upon the spot, that if he had a mind to make a separate Peace, the five Nations would agree to it: However, the Rat having loft one Man in this Adventure, kept an Iroquese Slave to supply the place of the Man he had loft: And after furnishing the Prisoners with Guns, Powder, and Ball, in order to their return homeward, march'd to Mishlimakinac, where he prefented the French Governour with the Slave that he brought off. The poor wretch was no fooner deliver'd, than he was condemn'd to be shot; for at that time the French Garrison did not know that [147] Mr. de Denonville defign'd to clap up a Peace with the Iroquese. The condemn'd Prisoner gave an

¹Teganissoren (Dekanissore) was a famous Onondaga chief who for many years took a prominent part in the councils of the Iroquois, and in the French and English wars. Being much attached to Frontenac, during his rule he was regarded by the English as a French spy. Later, he became attached to the English; but in 1711 notified Vaudreuil of an intended British attack. For his negotiations with the two powers, see N. Y. Colon. Docs., index. — Ed.

account of his Adventure, and that of the Ambassadours; but the French thought that the fear of Death made the fellow talk idly, and were confirm'd in that thought, by hearing the Rat and his Men fay that he was Light-headed: Infomuch, that the poor Fellow was put to death, notwithstanding all the reasons he could offer. The same day that he was shot, the Rat call'd an old Iroquese Slave that had serv'd him a long while, and told him he had refolv'd to allow him the liberty of returning to his own Country, and spending the rest of his days among his Friends and Country-men. At the fame time he gave him to know, that fince he had been an Eye-witness of the barbarous usage that his Countrymen had met with from the French, notwithstanding what he offer'd in his own defence, it behov'd him to acquaint his Countrymen with the blackness of that Action. The manumitted Slave obey'd his orders fo punctually, that foon after the Iroquese made an Incursion, at a time when the Governour did not dream of any fuch thing, for he had us'd the Precaution of giving the Iroquese to understand, that he disallow'd of the Rat's Treachery; insomuch, that he had a mind to have him hang'd; and upon this profpect, expected hourly ten or twelve Deputies to conclude the Peace he so much desir'd.1

In effect the Deputies did come, but neither their Number nor their Defign was fuitable to what the Governour had

¹ Parkman, after careful comparison with other original documents bearing on this story of the Rat's treachery, accepts the account of Lahontan as substantially correct. He thinks the weight of evidence, however, would place the site of the ambuscade at La Famine, rather than the Cascades of the St. Lawrence. See Frontenac, p. 176, note.—ED.

promifed to himfelf. Twelve hundred Warriours landed at the Lands-end of the Island of Monreal, and burnt and fack'd all the Plantations in that Quarter: They maffacred Men, Women, and Children; and Madam de Denonville, who was then at Monreal with her Husband, did not think her felf fafe in that place. A general Consternation was spread all about; for the Barbarians were not above [148] three Leagues from Monreal. They burnt all the adjacent Settlements, and block'd up two Forts.1 Mr. de Denonville sent out a Detachment of a hundred Soldiers and fifty Savages to oppose 'em, being unwilling to spare a greater number out of the City: but all the Men of the Detachment were either taken or cut in pieces, excepting twelve Savages, one Soldier, and Mr. de Longueil who commanded the Party, and was carried off by the twelve Savages after his Thigh was broke: The other Officers, namely, the Sieurs de la Raberre, Denis, la Plante, and Villedenè, were all taken Prisoners.2 In a word, the Barbarians laid almost the

¹ Lahontan must have been in Montreal at the time of this massacre at Lachine, which occurred August 5, 1689, and was the most appalling in the history of New France. There are several other reports of eye-witnesses, which correspond in the main to this account. The two forts were block-houses known as Forts Rolland and Rémy. For a detailed account, with full list of the victims, see Girouard, Lake St. Louis, pp. 117-139.—ED.

² Charles Le Moyne, first baron de Longueuil, later governor of New France (1725-26), was eldest son of Charles, seigneur de Longueuil, for whom see p. 74, note 1, ante. Longueuil distinguished himself in the Iroquois wars, was for many years governor of Montreal, and one of the most distinguished Canadians. He died in 1729.

Of the other officers, all were finally rescued from the Iroquois, except Lieutenant de la Rabeyre, who was burned at the stake. La Plante did not return to the colony until 1692. After his release, Etienne de Villedonné led troops against the Mohawk (1692-93), and distinguished himself in Acadia (1705). He died in 1726.—ED.

whole Island waste, and lost only three Men, who having drank to excess of the Wine they found in the Plantations, were decoy'd into a Fort by a Canadese Cow-keeper, that had been their Slave for fome Years. As foon as the three unfortunate Iroquese arriv'd in the Fort, they were thrown into a Cellar to fleep themselves sober; and, questionless, as soon as they wak'd they repented of their excessive drinking. When they wak'd, they fell immediately a finging; and when the Garrison offer'd to fetter 'em, and carry 'em to Monreal, they flew to some Clubs that lay in the Cellar, and made fuch a vigorous and brave defence, that the Garrison was forc'd to shoot 'em upon the spot. The Cow-keeper being brought before Mr. de Denonville, he told him, That the Breach made by the Rat's Contrivance was irreparable; that the five Iroquese Nations refented that Adventure with fo much warmth, that 'twas impossible to dispose 'em to a Peace in a short time; that they were fo far from being angry with that Huron for what he did, that they were willing to enter into a Treaty with him, owning that he and his Party had done nothing but what became a brave Man and a good Ally. Doubtless this fatal Incursion was a great Surprisal to Mr. de Denonville, and afforded him a copious Field for Reflection. 'Twas already impossible [149] to continue the Possession of Fort Frontenac, where they began to want Provisions, and which could not be relieved without exposing a great many Men to the danger of the Passes or Cataracts, which I have mention'd so often. There was a downright necessity of calling out the Garrison,

and blowing up the Fort; but the difficulty lay in finding a Man to carry Orders for that effect to the Governour, for no body durst undertake it, till the Sieur Peter d'Arpentigni offer'd to go all alone through the Forests; and accordingly he went, and did his Bufiness successfully. The Orders were extream welcome to Mr. de Valrenes, the Governour of the Fort for the time; who, upon the receiving of 'em, run a Mine under the four Bastions, which, with the Powder he put in, was reckon'd fufficient to blow it up.1 This done, he embark'd, and came down the River through the Cataracts to Monreal, where he found Mr. de Denonville, and accompany'd him hither. That Officer did not only abdicate the Fort of Frontenac, but fet fire to three great Barques that they us'd to ply with upon the Lake, both to awe the Iroquese in time of War, and to convey Commodities to 'em in time of Peace. Mr. de Denonville acted a prudent part in relinquishing both this Fort and that of Niagara; for, in earnest these two Posts are indefensible, by reason of the inaccessible Cataracts, upon which an Ambuscado of ten Iroquese may repulse a thousand Frenchmen by the throwing of Stones. But after all I must own, that the Welfare and Preservation of our Colonies had an absolute dependance upon these two Forts, which seem'd to insure the utter Destruction of the Iroquese; for they could not stir out

¹Philippe Clément Duvault, sieur de Valrennes, was already a veteran officer when he arrived in Canada in 1685. In that year, he led one division of La Barre's forces, and performed prodigies of valor in the relief of La Prairie de la Madeleine (1691), for which he received high praise from Frontenac. See N. Y. Colon. Docs., ix, pp. 522, 523.—ED.

of their Villages to Hunt, or to Fish, without running the risque of having their Throats cut by the Savages in Alliance with us, who being then assur'd of a safe Retreat, would have made continual Incursions into the Country of those Barbarians: [150] And by this means the Iroquese being unprovided with Beaver-skins to be given in exchange for Guns, Powder, Ball, and Nets, would be starv'd to death, or at least be oblig'd to depart their Country.

In the end of September Mr. de Bonaventure, Captain and Owner of a Merchant Ship, arriv'd in this Port, and brought the News of Mr. de Frontenac's Reinstallment in the place of Governour-General of Canada, and of the Re-calling of Mr. de Denonville, whom the Duke de Beauvilliers has recommended to the King, for the place of Sub-Governour to the Princes his Grandsons. Some People are uneasse at the re-calling of this Governour; and 'tis said, that the Reverend Fathers the Jesuits, fall under the number of the Malecontents: For if we may credit the reports of the Country, they contributed in a great measure, to the re-calling of Mr. de Frontenac seven or eight years agoe, by acting in concert

¹ Claude Denis, sieur de Bonaventure, belonged to one of the oldest Canadian families, and afterwards rose to the rank of admiral in the navy. In 1691 he cooperated in driving the English from Acadia, and was aid to Iberville in the latter's expeditions.—ED.

² Paul, Duke de Beauvilliers, was one of the noted figures of the court of Louis XIV, and famous for his probity and piety. For many years he had served as first gentleman of the bedchamber and chief of the council of finance, and in 1670 was chosen governor of the royal princes. He died in 1714, on which occasion St. Simon drew the remarkable portrait of him which appears in his *Memoirs*. — ED.

with the Intendant of Chefneau, and the supreme Council, and drawing up Accufations against him which had the defired effect; though now the King shews that he is undeceiv'd, by reinstating that Gentleman once more in this Government. In the mean time the Statesmen of the Country that are most guilty, know not how to dress this kettle of Fish; for they make no question but the New Governour will retain a just refentment of what's past. But the Gentlemen, Merchants, and other Inhabitants, are making preparations for folemnifing his Arrival, which they expect with as much impatience, as the Jews do the Meshas. The very Savages that live in the skirts of the Colony, shew an uncommon Joy upon the hopes of his return: And indeed, we need not think it strange, for that Governour drew Esteem and Veneration, not only from the French, but from all the Nations of this vaft Continent, who look'd upon him as their Guardian Angel. Mr. de Denonville begins to pack up his Baggage, and that in effect, [151] is all I can fay of him. 'Tis none of my bufiness to meddle with an infinity of Affairs, that relate to the Gentleman's private Interest. As to the question, whether he has manag'd well or ill, during the course of his Government, or whether he was lov'd or hated, I know nothing of the matter.

¹ Jacques Duchesneau, sieur de la Doussinière, was chosen (1675) successor of Talon in the Canadian intendancy. Almost from the first he maligned Count Frontenac, and supported the Jesuit party in opposition. The king, losing patience at their complaints, recalled both Frontenac and Duchesneau May 10, 1682. In the crisis of affairs in New France, Frontenac was sent back (1689) as the one man capable of meeting the difficulties. — ED.

I am at a loss to know whether he kept a good or a forry Table, for indeed I was never at it. Adieu.

I make account to fet out for Rochel, when the Vessel that brings our new Governour, returns for France. I am,

SIR,

Yours, &c.

LETTER XVIII.

Dated at Quebec November 15. 1689.

Giving an Account of Mr. de Frontenac's Arrival, his Reception, his Voyage to Monreal, and the repairing of Fort Frontenac.

SIR,

Lands of Labontan, would have drove me to despair; if you had not assured me at the same time, that I might recover it after a Century of years, (if I had the missfortune to live so long) upon the condition of reimbursing to the Possessour, the Sum that he pay'd for it, and of proving that I was actually in the Kings Service in the remote parts of the World, when that Estate was sold. To speak to the purpose, Mr. de Frontenac has [152] countermanded the leave I had to go for France, and has offer'd me a free access to his Pocket and his Table. All the Arguments I offer'd, have no Instuence upon him, and so I am bound to obey.

This new Governour arriv'd at Quebec the 15th of Ottober. He came on shoar at eight a Clock at Night, and was receiv'd by the Supreme Council, and all the Inhabitants in Arms, with Flambeau's both in the City, and upon the Harbour, with a triple Discharge of the great and small Guns, and Illuminations in all the Windows of the City. That same

Night he was complimented by all the Companies of the Town, and above all, by the Jesuits, who upon that occasion made a very pathetick Speech, though the Heart had less hand in it, than the Mouth. The next day he was visited by all the Ladies, whose inward joy appear'd in their Countenances, as much as in their Words. Several Persons made Fireworks, while the Governour and his Retinue fung Te Deum in the great Church. These solemn Demonstrations of Joy, increas'd from day to day, till the new Governour fet out for Monreal; and the Conduct of the People upon this Head, afforded fignal proofs of the fatisfaction they had in his return, and of their resting assur'd, that his wife Conduct, and noble Spirit, would preserve the Repose and Tranquility that he always kept up, during his first ten years Government. All the World ador'd him, and styl'd him Redemptor Patriæ; to which Title he had a just claim, for all the Inhabitants of these Colonies agree, that when he came first to Canada, he found all things in Confusion and Distress. At that time the Iroquese had burnt all the Plantations, and cut the Throats of some thousands of the French; the Farmer was knock'd on the Head in his Field; the Traveller was murder'd upon the Road, and the Merchant ruin'd for want of Commerce: All the Planters were pinch'd with Famine, [153] the War render'd the Country desolate; and in a word, New-France had infallibly perish'd, if this Governour had not made that Peace with the Barbarians, that I spoke of in my fifth Letter. The bringing of that Peace to bear, was an action of greater Importance, than you can well imagine; for these Barbarians

grounded all their Wars upon a personal Enmity, whereas the European Ruptures depend more upon Interest than upon pure Revenge.

Mr. de St. Valiers the Bishop of Quebec, arriv'd likewise on the 15th at the same Port. He had imbarqu'd in the preceding Spring, on board of a Bark that he had hir'd to transport him to Acadia, to Newfound-land, and to the other Countries of his Diocese. Mr. de Frontenac our Governour, set out for Monreal in a Canow, four or five days after his Arrival; and I had the honour to accompany him. All Indeavours were us'd to diffwade him from undertaking that Voyage, when the feafon was fo cold, and fo far advanc'd: For, as I inform'd you before, the Ice is thicker and stronger here in Octob. than 'tis at Paris in January; which, is very strange. Notwithstanding all the Remonstrances drawn from the Hardships and Inconveniences of the Voyage, he slighted the Fatigues of the Water, and threw himself into a Canow in the fixty eighth year of his Age. Nay, he took the abdication of Fort Frontenac so much to Heart, that he had gone straight thither, if the Nobility, the Priests, and the Inhabitants of Monreal, had not intreated him with joynt Supplications, not to expose his Person to the danger of the Falls and Cataracts that lie in that Passage. In the mean time some Gentlemen of Canada, follow'd by a hundred Coureurs de Bois, under the command of Mr. Mantet, ventur'd upon the Voyage, with intent to learn the State of the Fort. I acquainted you in my last Letter, that Mr. de Valrenes had blown up the Walls of the Fort, when [154] he made his Retreat; but by good luck, the damage was not so great as 'twas took to be; for the Party commanded by Mr. Mantet, have already rear'd up the ruinous Wall to the height of some Fathoms, and will continue to work upon the repair of the Fort all this Winter. This News Mr. de Frontenac receiv'd last Night, which was the fixth after his return to this City.

I had forgot to tell you that he brought with him out of France, some of those Iroquese that Mr. de Denonville had sent to the Galleys, as I intimated in my thirteenth Letter; the rest having perish'd in their Chains. Of all these unfortunate Barbarians that he has brought back, the most considerable is one that goes by the name of Oreonabè. He was not us'd as a Galley Slave, in regard that he was the Leader of the Goyoguans, and the Governour has lodg'd him in the Castle, in consideration of the esteem he shews both for Mr. de Frontenac, and for the French Nation. Some slatter themselves with the hopes, that some Accommodation with the sive Iroquese Nations may be effected by his Mediation; and for that end proposals of Peace are now in agitation: But I have three good reasons for predicting, that such a Design will prove abortive. I have already laid these Reasons before Mr.

¹ Nicholas d'Ailleboust, sieur de Mantet (Mantz, Manteht), belonged to a prominent Canadian family, being grandson of one of the founders of Montreal. Like other promising young men he took to wood-ranging; becoming an associate of DuLuth, he acquired much influence with the Indians of the Northwest. Frontenac employed him upon raiding parties, and he was first to enter Schenectady (1690). His latter years were spent in trading in the upper country, where he is last mentioned in 1709.—ED.

² Oureahé (Ourehaoué) was a Çayuga war chief, who had been sent to France through Denonville's treachery. Frontenac had won his good will on the return

de Frontenac, who gave me to know, that after the departure of the Ships, he would discourse me upon that Head. I shall not offer at the particulars of his Interview, with Monsieur and Madam de Denonville; till such time as you and I have an opportunity of talking under the Rose. Some Officers accompany Mr. Denonville and his Lady to France, in hopes of being preser'd. In all probability the Ships will set sail to Morrow, for we have now a fair and gentle Westerly Gale; besides, that the season for quitting this Port, is almost spent. I am,

SIR, Yours, &c.

voyage, and employed him in negotiations with the Iroquois. On the ill-success of these first efforts see Parkman, Frontenac, pp., 194-207. The chief, however, continued to serve the French, and was rewarded with the pay of a captain until his death in the early eighteenth century.—ED.

[155] LETTER XIX.

Dated at Monreal October 2. 1690.

Relating the Attempts upon New-England and New-York; a fatal Embassy sent by the French to the Iroquese; and an ill-concerted Interprise of the English and the Iroquese, in marching by Land to Attack the French Colony.

SIR,

A BOUT fifteen days fince a Ship of Rochel laden with Wine and Brandy, arriv'd in this Harbour; and the Captain took care to convey a Letter from you to my Hands. As to your defire of having a circumftantial Account of the Trade of Canada, I cannot fatisfie it at prefent, for I am not as yet fo thoroughly acquainted with all its Branches. But I affure you, that some time or other I shall send you such Memoirs, as will give you satisfaction upon that Head. In the mean time, I hope you'll be contented with an account of what pass'd in this Country since the date of my last.

As foon as Mr. Denonville fet out from Quebec, upon his return to France, Mr. de Frontenac took possession of the Fort, which is the common Residence of our Governour-General; and order'd one of our best Architects to make preparations for rebuilding it as soon as he could.

In the beginning of this year, Mr. d'Iberville attempted to

pillage a small Village in New-York, call'd by the Iroquese Corlar; which name they likewise give to all the Governours of that English Colony. [156] This Gentleman, who is a Canadese, was attended by five hundred Coureurs de Bois, and the like number of Savages; and the whole Party made the Expedition over Snow and Ice, notwithstanding they had three hundred Leagues to march backward and forward, and that the Roads were very rugged and troublesome. Mr. d'Iberville met with wonderful Success, for after he had pillag'd, burnt, and fack'd that little Village, with the adjacent Cantons, he fell in with a Party of an hundred Iroquese, and defeated 'em intirely.1 Much about the same time Mr. de Portneuf, another Canada Gentleman, march'd out at the Head of three hundred Men, one half Savages, and the other half Coureurs de Bois, with intent to possess himself of a Fort belonging to the English, call'd Kenebeki, which stands upon the Sea-Coast of New-England, towards the Frontiers of Acadia. The Garrison of this Fort made a brave defence: But there being great quantities of Granado's and other Fire-works thrown in upon 'em,

¹ St. Hélène and Mantet were the leaders of this expedition, which numbered only about two hundred men, not a thousand. Iberville was one of the officers. See N. Y. Colon. Docs., ix, pp. 466-469. The Iroquois party who pursued the victors were not routed, but defeated the rear of the French forces.

Pierre Le Moyne, sieur d'Iberville, was one of the most remarkable of early Canadians, and has been called "The Cid of Canada." Born in 1661, the third son of Charles le Moyne, sieur de Longueuil (see p. 74, note 1, ante), he early joined the French navy. His first exploits were in Hudson Bay, where he captured the English forts and vessels. In 1692 he served against the English in Acadia and Newfoundland. After the Peace of Ryswick (1697) he turned his attention to the Mississippi, and led the expedition which founded Louisiana (1699). He attacked the English fleet in the West Indies (1706), dying in July of the same year at Havana.—ED.

while the Savages (contrary to their Custom) scal'd the Palisfadoes on all hands, the Governour was oblig'd to surrender upon Discretion. 'Tis said, that in this Action the Coureurs de Bois did their duty very bravely, but the Enterprise had prov'd successless without the affistance of the Savages.1

As foon as the Rivers were navigable, Mr. de Frontenac offer'd to fend me with Propofals of Peace to the Iroquefe. But I made answer, that fince his Pocket and his Table had been free to me during the Winter, I could not imagine that he had a mind to be rid of me so soon. Being oblig'd by this reply to unfold my meaning, I remonstrated to him, That, the King of England having lost his Crown, and War being proclaim'd, the Governours of New-England and New-York, would infallibly use their utmost Efforts to excite these Bandito's to redouble their Incursions; that for that end they would furnish [157] 'em with Ammunition gratis, and even joyn 'em in order to attack our Towns; and above all, that the Intrigue of the Rat had so provok'd 'em, that in my opinion, 'twas impossible to appease 'em. Upon these Considerations, I humbly beseech'd him to have some other Person in his view, in case he

¹ The French version of this attack upon Fort Loyal, on the present site of Portland, Maine, is found in N. Y. Colon. Docs., ix, pp. 472, 473. Lahontan has, as usual, exaggerated the number of the attacking party. For the narrative of the British captain, Sylvanus Davis, see Mass. Hist. Colls., 3d series, i, pp. 101-112.

Jacques Robineau, sieur de Portneuf, belonged to the early Canadian noblesse, and was employed as an officer in the Indian and English wars. In 1687 he acted as lieutenant under Denonville. After this attack on Fort Loyal, he served in Acadia, where his brother Villebon was governor, and for several years led raiding parties against the Maine settlements. He died at Quebec in 1715. The flag captured at Fort Loyal hung for many years in the basilica at Quebec.—ED.

perfifted in his defign of making a Trial of that Nature.1 The Chevalier Do was fingled out for this fatal Embaffy, being attended by one Colin, as Interpreter of the Iroquese Language, and two young Canadans. They fet out in a Canow, and when they came in fight of the Village of the Onnontagues, were receiv'd with the honourable Salvo of feveral good blows, and conducted with the fame Ceremony to the Village. Such a Retinue could not but be difagreeable to the Gentleman that came to make offers of a Peace. The ancient Men being quickly affembled, thought it most proper to fend 'em back with a favourable Answer, and in the mean time to ingage some of the Agnies and Onnoyotes, to lye in wait for 'em at the Cataracts of the River, and there kill two, fending the third back to Quebec, and carrying the fourth to their Village, where there would be found fome English that would shoot 'em, that is, that would give 'em the same usage as the Rat did to their Ambassadours: So true it is, that that Action sticks in their stomachs. This Project had actually been put in execution, if it had not been for fome of the Planters of New-York, who were then among the Barbarians, having come thither on purpose to animate 'em against us. These Planters knew fo well how to influence the Barbarians that were already bent upon Revenge; that a Company of young Barbarians burnt 'em all alive, excepting the Chevalier Do, whom they tied Hand and Foot, and fent him bound to Boston, with a defign to pump out of him, a view of the condition of our

¹ The French version indicates that Lahontan had been ill, and used his weakness as a plea to be excused from this hazardous embassy. — ED.

Colonies and Forces.¹ This piece of News [158] we receiv'd two Months after, by fome Slaves that made their escape from the *Iroquese*; and Mr. de Frontenac, when surpris'd with such dismal News, declar'd, that out of twenty Captains that offer'd to execute that Commission, and would have taken the Imployment for an Honour, I was the only one that had been capable of foreseeing its bad Success.

June the 24th, I imbarqu'd for this place in a sluggish Brigantine, that the Captain of the Governour's Guards had caus'd to be built the foregoing Winter. This venerable Vessel had the honour to lodge the Intendant and his Lady; and all of us being in no haste, spent ten or twelve days by the way, and feasted like Kings every Night. Mr. de Frontenac mark'd out a Fort in his passage to the City of Trois Rivieres, which I spoke of before. Fifteen days after our arrival in this place, a certain Savage whose name was Plake, came and gave us notice, that he had discover'd a Body of a thousand English, and sive hundred Iroquese that march'd up to attack us.² Upon this Intelligence, all our Troops cross'd over to

¹ This account of the embassy of Chevalier Pierre d'Aux (Do), sieur de Jolliet, is substantially correct. He was a prisoner both in Boston and New York until August, 1692, when having escaped he made his way to Canada in time to furnish Count Frontenac with useful information relative to the English plans. The governor thereupon sent him to France to give an account of the situation of Boston and New York, "and how easily they may be taken." He returned to New France the following year, and then disappears from history.—ED.

² La Plaque, nephew of the Great Mohawk (called by the Dutch, Kryn), chief of the praying Indians of Sault St. Louis mission, was useful to the French during Frontenac's War (1689-97). After having given notice of this intended invasion, he set out the following year (1691) to capture prisoners and secure information, which undertaking proved so successful that he was sent to France to report. After

the Meadow of Madelaine, opposite to this City, and there incamp'd, in conjunction with three or four hundred Savages that were our Allies, in order to give the Enemy a warm Reception.1 Our Camp was no sooner form'd, than Mr. de Frontenac detach'd two or three small Parties of the Savages to observe the Enemy. These Parties came soon back, after having furpris'd fome stragling Iroquese at hunting on the Confines of Champlaine Lake: The Prisoners inform'd us, that the English being unable to encounter the fatigues of the march, and unprovided with a fufficient stock of Provisions, both they and the Iroquese were return'd to their own Country.2 This account being confirm'd by other Savages, our Troops decamp'd, and march'd back to this place, from whence I was detach'd [159] fome days after to command a Party that was to cover the Reapers of Fort Roland, which lies in this Island.3 When the Harvest was over I return'd to

his return he continued to serve the French, on two occasions (1692, 1693) leading war parties nearly to the gates of Albany. —ED.

¹ La Prairie de la Madeleine is six miles above Montreal, on the opposite side of the river. This was supposed to be the point at which the expedition would emerge, coming by way of Lake Champlain and Richelieu River. A small division did attack this point after Frontenac's return to Quebec, carrying off several prisoners.—ED.

² This was part of the expedition fitted out by the British colonies for the capture of Canada. The troops of New York and Connecticut rendezvoused at Wood Creek, on Lake Champlain, under command of General Winthrop of Connecticut; but illness, lack of provisions, and the lukewarm attitude of their Iroquois allies, made it necessary to abandon the attack. See Winthrop's "Journal," in N. Y. Colon. Docs., iv, pp. 193-197.—ED.

³ Fort Rolland was built (1670) on the site of the present Lachine, to protect the trading houses of François le Noir, dit Rolland, who carried on a large traffic with the Western Indians. During Frontenac's War, it was regularly garrisoned by detachments of soldiers. For full details, see Girouard, Lake St. Louis, pp. 70-75.—ED.

this place, along with the Hurons and the Outaouas, who had come down from their own Country, in purfuit of their usual Trade in Skins, an account of which you had in my eight Letter. These Traders continued here fifteen days, and then march'd home.¹

This, Sir, is a Summary of all our Occurrences of Moment fince the last year. About fifteen days hence, I think to set out for Quebec, in Mr. de Frontenac's Brigantin. I conclude with my usual Complement,

SIR,

Yours, &c.

¹ The descent of the Northwest Indians for trade this year (1690) was an encouraging circumstance for New France. See N. Y. Colon. Docs., ix, pp. 478-490; Parkman, Frontenac, pp. 252-255.—ED.

LETTER XX.

Dated at Rochel January 12. 1691.

Being a Relation of a second and very important Expedition of the English by Sea; in which is contain'd a Letter written by the English Admiral to the Count of Frontenac, with this Governour's Verbal Answer. As also an account of the Authour's departure for France.

SIR,

AM arriv'd at last at Rochel, from whence I now transmit you a Relation of all that pass'd in Canada, since the date of my last Letter. In the space of a few days after that date, Mr. de Frontenac receiv'd advice that a strong Fleet of English [160] Ships, amounting to thirty four Sail, was seen near Tadoussac.¹ Immediately he got on board of his Brigantine, and order'd all the Troops to imbarque in Canows and Boots, and to row Night and Day to prevent the Enemy; all which was happily put in execution. At the same time he gave orders to Mr. de Callieres, to bring down as many of the Inhabitants as possibly he could. We row'd with such expedition, and diligence, that we arriv'd the 3d day at Quebec. As

¹ The first report of the approach of the English Fleet reached Frontenac through an Abenaki Indian, who had travelled overland with the tidings. The governor gave this news scant credence until fishing vessels announced the progress of the fleet as far up as Tadoussac. For a brief but succinct account, see Jes. Rel., lxiv, pp. 41-53.—ED.

foon as Mr. de Frontenac debarqued, he view'd the weakest Posts, and order'd 'em to be fortified without loss of time: He rais'd Batteries in feveral places, and though in that capital City we had but twelve great Guns, and but little Ammunition, yet he feem'd to be resolutely bent upon an obstinate Refistance to the efforts of the Enemy's Fleet, which in the mean time stood catching of Flies, at the distance of two Leagues from Quebec. We took the advantage of their flow approaches, and work'd inceffantly to put our felves in a posture of defence. Our Troops, our Militia, and our confederate Savages, came up to us on all hands. 'Tis certain, that if the English Admiral had made his Descent before our arrival at Quebec, or even two days after, he had carry'd the place without striking a blow; for at that time there was not two hundred French in the City, which lay open, and expos'd on all hands.1 But instead of doing that, he cast Anchor towards the point of the Island of Orleans, and lost three days in confulting with the Captains of the Ships, before they came to a Resolution. He took the Sieur Joliet with his Lady and his Mother-in-Laws in a Bark in the River of St. Laurence.2 Three Merchant-men from France, and one laden with Beaver-

All authorities apparently agree with Lahontan's judgment, that the capital fault of the English commander was his waste of time. — Ed.

² Lahontan is the only contemporary authority who includes Jolliet himself in the list of prisoners. Probably it was only his wife and mother-in-law, who were captured on their way to their seigniory of Anticosti, with M. de Grandville. Louis Jolliet, the famous explorer, was born in Quebec in 1645. Losing his father at an early age, he was reared by the Jesuits. In 1667 he visited France, and the following year organized his first trading and exploring expedition to the Great Lakes, whither he again went, 1670–71. His success brought him a commission to discover the

Skins from Hudson Bay, enter'd the River of Saguenay, by the way of Tadoussac, where they sculk'd, and after hauling their Guns ashoar, rais'd very good Batteries. [161] To be short, the Officers of the Enemy's Fleet came to a Resolution after the loss of three or four days in useless Consultations, during which time we were joyn'd on all hands by great numbers of Inhabitants and Soldiers. Pursuant to the resolution of the Councils of War, the English Admiral, namely, Sir William Phips, sent out his Sloop with a French Flag upon its Prow, which made up to the City with sound of Trumpet. Upon

Mississippi, which he accomplished in company with the Jesuit missionary Marquette (1673). Upon his return in July, 1674, Jolliet lost all of his papers by having his canoe swamped in the descent of Lachine Rapids. The following year he married Claire Françoise Bissot, who brought him property on the Gulf of St. Lawrence, where in 1679, he acquired Isles Mingan, and Anticosti a year later. In the former year, he visited Hudson Bay, via the Saguenay and Lake St. John, and was cordially received by the English. Labrador was explored by him in 1694, his death occurring six years later. For the latest research concerning Jolliet, see Gagnon, "Louis Jolliet," in La Revue Canadienne, 1900–1902.

Jolliet's mother-in-law was Marie Couillard, who after the death (1675) of Bissot, her first husband, married Jacques de Lalande. She was a woman of much force and ability, and according to other authorities suggested to Phips the exchange of prisoners, and to effect it went in person to Frontenac. She was a sister-in-law of Jean Nicolet, the explorer, and one of her sons was Sieur de Vincennes, an officer of

note in the Western country. - ED.

¹Sir William Phips was born in Pemaquid (Bristol), Maine, in 1651. He was the son of a poor colonist, and tended sheep until he was eighteen years of age, then learned the trade of a ship carpenter. Going to Boston, he there married a wealthy widow, who taught him to read and write. On a visit to England, he secured a commission to search for wrecked Spanish treasure-ships in the West Indies. After one unsuccessful attempt (1684), he raised in 1687 silver and plate amounting to £300,000. For this service knighthood was conferred upon him, and he returned to Massachusetts to lead an expedition which captured Port Royal (May, 1690). After the failure of the Quebec investment, Phips was somewhat discredited, but in 1692 he was appointed governor of Massachusetts, which office he held until his death in London, in 1695.—ED.

this, Mr. de Frontenac fent out another with a French Officer to meet it, who found an English Major in the Sloop, who gave him to understand, that he had the charge of a Letter from his General, to the Governour of Canada, and hop'd he might be allow'd to deliver it himself. Upon that the French Officer took him into his Sloop, and having blindfolded him, conducted him to the Governour's Chamber; where his Face being uncover'd, he deliver'd him a Letter, the substance of which was this.

'I Sir William Phips, General of the Forces of New-'England, by Sea and Land, to Count Frontenac, Governour 'General of Quebec, by Orders from, and in the name of 'William III and Mary King and Queen of England; am come 'to make my felf Master of this Country. But in regard that 'I have nothing fo much in view, as the preventing of the 'effusion of Blood, I require you to surrender at discretion. 'your Cities, Castles, Forts, Towns, as well as your Persons; 'affuring you at the fame time, that you shall meet with all 'manner of good Usage, Civility and Humanity. If you do 'not accept of this Propofal without any Restriction, I will 'indeavour, by the affiftance of Heaven, on which I rely, and 'the force of my Arms, to make a Conquest of 'em. I expect 'a positive answer in writing in the space of an Hour, and in 'the mean time give you notice, that after [162] the com-'mencement of Hostilities, I shall not entertain any thoughts of Accommodation.

Sign'd, William Phips.

After the Interpreter had translated the Letter to Mr. de Frontenac, who was then furrounded with Officers; he order'd the Captain of his Guards to make a Gibbet before the Fort, in order to hang the poor Major, who in all appearance understood French; for upon the pronouncing of this fatal Sentence, he was like to fwoon away. And indeed I must fay, the Major had some reason to be affected, for he had certainly been hang'd, if the Bishop and the Intendant, who to his good luck were then present, had not interceded on his behalf. Mr. de Frontenac pretended, that they were a Fleet of Pyrates, or of Persons without Commission, for that the King of England was then in France. But at last the Governour being appeas'd, order'd the Major to repair forthwith on board of his Admiral, against whom he could defend himself the better, for not being attack'd. At the same time he declar'd, that he knew no other King of Great Britain, than James II, that his rebellious Subjects were Pyrates, and that he dreaded neither their Force nor their Threats. This faid, he threw Admiral Phips's Letter in the Major's face, and then turn'd his Back upon him. Upon that the poor Ambassadour took fresh courage, and looking upon his Watch, took the liberty to ask Mr. de Frontenac, if he could not have his Answer in Writing before the hour elaps'd. But the Governour made answer with all the haughtiness and disdain imaginable, that his Admiral deferv'd no other answer, than what flew from the Mouth of Cannons and Muskets. These words were no sooner pronounc'd than the Major was forc'd to take his Letter again, and being blind-folded, was reconducted to his Sloop, in which he row'd towards the Fleet with all expedition.

[163] The next day about two in the Afternoon, fixty Sloops were fent ashoar with ten or twelve hundred Men, who flood upon the Sand in very good order. After that the Sloops went back to the Ships, and brought ashoar the like Compliment of Men, which was afterwards joyn'd by a third Complement of the fame number. As foon as these Troops were landed, they began to march towards the City with Drums beating, and Colours flying. This Descent was made over against the Isle of Orleans, about a League and a half below Quebec; but 'twas not so expeditious, but that our Confederate Savages, with two hundred Coureurs de Bois, and fifty Officers, had time to post themselves in a Copse of thick Brambles, which lay half a League off the place of Landing. It being impossible for so small a Party to come to an open Battle with a numerous Enemy, they were forc'd to fight after the manner of the Savages, that is, to lay Ambuscadoes from place to place in the Copfe, which was a quarter of a League broad. This way of waging War prov'd wonderfully fuccessful to us, for our Men being posted in the middle of the Copfe, we fuffer'd the English to enter, and then fir'd upon 'em, lying flat upon the ground till they fir'd their pieces; after which we fprung up, and drawing into knots here and there, repeated our fire with fuch fuccess, that the English Militia perceiving our Savages fell into confusion and disorder, and their Battalions were broke; infomuch, that

they betook themselves to flight, crying out, *Indians*, *Indians*, and gave our Savages the opportunity of making a bloody slaughter among 'em, for we found three hundred Men left upon the spot, without any other loss on our side, than that of ten *Coureurs de Bois*, four Officers, and two Savages.

The next day the English landed four pieces of brass Cannon mounted like Field-pieces, and fought [164] very bravely, though they were very ill disciplin'd. 'Tis certain there was no want of Courage on their fide, and their want of Success must be imputed to their unacqaintedness with Military Discipline, to their being infeebled by the fatigues of the Sea, and to the ill conduct of Sir William Phips, who upon this Enterprise could not have done more than he did, if he had been ingag'd by us to stand still with his hands in his Pockets. This day pass'd over more peaceably than the next: For then the English made a fresh attempt to force their paffage through the Copfe, by the help of their Artillery; but they loft three or four hundred more in the attempt, and were forc'd to retire with all diligence to the Landing-place: On our side we lost Mr. de St. Helene, who dy'd of a wound in his Leg, and about forty French-men and Savages. This Victory animated us fo much, that we purfued the English to their Camp, and lay all Night flat upon the ground just by it, with a defign to attack it by the break of day: But they fav'd us the labour, for they imbarqued about Midnight with fuch confusion, that we kill'd fifty more of 'em, rather by chance, than by dexterity, while they were getting into their Boats. When day came, we transported to Quebec their Tents and their Cannon, which they had left behind 'em; the Savages being in the mean time imploy'd in stripping the dead in the Wood.

The same day that the Descent was made, Sir William Phips weigh'd and came to an Anchor with sour great Ships, at the distance of a Musket-shot from the lower City, where we had only one Battery of six or eight Pounders. There he Cannonadoed for twenty four hours so handsomly, that the fire of the great Guns equal'd that of the small Arms. The dammage they did to the roofs of the Houses, amounted to sive or six Pistoles; for as I inform'd you in my first Letter, the Walls of the Houses are so hard, that a Ball cannot pierce 'em.

[165] When Sir William Phips had made an end of these glorious Exploits, he sent to demand of Mr. de Frontenac some English Prisoners in exchange for the Sieur Joliet, with his Wise and his Mother, and some Seamen; which was forthwith put in execution. This done, the Fleet weigh'd Anchor and steer'd homeward. As soon as the three Merchantmen that lay sculking in the River of Saguenay, saw the Fleet running below Tadoussac with full Sail before a Westerly Gale, they put their Guns aboard, and pursuing their Voyage with great satisfaction, arriv'd at Quebec on the 12th of November. They had scarce put their Cargoe on shoar, when the bitter cold cover'd the River with Ice, which dammag'd their Ships so much, that

¹ There exist many contemporaneous accounts of Phips's expedition. Myrand, Sir William Phips devant Quebec (Quebec, 1893), has collected nineteen from archives, with all the details of participants. He accuses Lahontan of exaggerating the numbers of English taking part and wounded in the land battles, op. cit., pp. 267-276. For the rest, however, Lahontan's account is substantially correct.—ED.

they were forc'd to run 'em ashoar. This troublesom Frost was as uneasie to me, as to Mr. de Frontenac; for I then saw that I was oblig'd to pass another Winter in Canada, and Mr. de Frontenac was at a loss, to contrive a way of fending the King advice of this Enterprise. But by good luck, there came all of a fudden a downfal of Rain, which was follow'd by a Thaw, and was equally acceptable to us both. Immediately the Governour order'd an unrigg'd Frigat to be rigg'd and fitted out; which was done accordingly with fuch dispatch, that the Ballaft, Sails, Ropes, and Mafts, were all in order almost as foon as the Orders were given out. When the Frigat was ready to fail, the Governour told me, that the making of France as foon as ever I could, would be a piece of important Service; and that I ought rather to perish, than to suffer my felf to be taken by the Enemy, or to put in at any Port whatfoever by the way. At the fame time he gave me a particular Letter to Mr. de Seignelay, the purport of which was much to my advantage.

I put to Sea the 20th of November, the like of which was never feen in that place before. At the Isle of Coudres we 'scap'd luckily, for there the [166] North-East Wind blew so hard upon us, that after we had drop'd Anchor, we thought to have been split in pieces in the Night-time. The rest of our passage was good enough, for we encounter'd but one Storm till we arriv'd at this place. Indeed we met with contrary Winds, about 150 Leagues off the coast of France, which oblig'd us to traverse, and lye by for a long time, and 'twas for this reason that our passage was so long.

I hear you are now in *Provence*, and that Mr. de Seignelai is gone upon a Voyage to the other World, which is of a quite different nature from that I have just perform'd. In earnest, Sir, his Death is the last misfortune to the Navy of France, to the Colonies of the two America's, and to me in particular, since Mr. de Frontenac's Recommendatory Letter is thereby render'd useless to me. I am,

SIR, Yours, &c.

LETTER XXI.

Dated at Rochel July 26. 1691.

Containing a Description of the Courts or Offices of the Ministers of State, and a view of some Services that are ill rewarded at Court.

SIR,

HE Letter you writ to me two Months agoe came to my Hands at Paris; but I could not give you an answer there, because I had not then done my business. Now that I am return'd to Rochel, I have leifure time enough to inform you of all that befell me fince my return to France. As foon as I arriv'd at Versailles, I waited upon Mr. de Pontchartrain, [167] who succeeded Mr. de Seignelai. I represented to him, that Mr. de Frontenac had given me a Letter to his Predecessour, in which he took notice of the Services I had done. I remonstrated to him, that my Estate being seiz'd upon, and there being feveral Law-fuits to be adjusted, where my presence was neceffary, I hop'd his Majesty would give me leave to quit his Service. He made answer, that he had been inform'd of the state of my Affairs, and that I was allow'd to purfue the management of 'em, till the departure of the last Ships that are bound this year for Quebec, to which place he mean'd I should return. Having receiv'd this answer, I went from Versailles to

Paris, where my Relations drew me into a confultation of feveral Counsellors, who declar'd that my Affairs were so perplex'd, that in their opinion, I could not have 'em adjusted in fo short a time. In the mean time, the Crowns I was forc'd to lug out for this Consultation, turn'd my Stomach against the going to Law with Persons that had so much interest in the Parliament of Paris; infomuch, that I was almost in the mind of losing my Right, rather than to enter upon the Lawfuit. However, I did not fail to put in for a provision upon my confiscated Estate, by vertue of my being actually in the Service. But the folliciting of that, cost me fo much trouble and charges, that though my powerful Adversaries had not been able to prevent the obtaining of my request, yet the Sum adjudg'd thereupon, would not be sufficient to answer the charges I was at. Messeurs de Bragelone1 are very honourable Gentlemen, as you know very well. 'Tis true, they love Piftoles better than their Relations, and upon that Principle contented themselves in doing me the honour of their good Advice, for their Generofity do's not go much further; and if I had no other refuge than theirs, I should be but in a forry condition. The Abbot of Ecouttes,2 who is more liberal, [168] tho' not fo rich as they, made me a Present of a hundred Louis d'ors, which I applied to the payment of the Fees, for being receiv'd into the Order of St. Lazarus. The Ceremony

¹ Lahontan belonged to the Gascon family of Bragelonne, one member of which had been of the Company of One Hundred Associates, that founded the colony of New France.—ED.

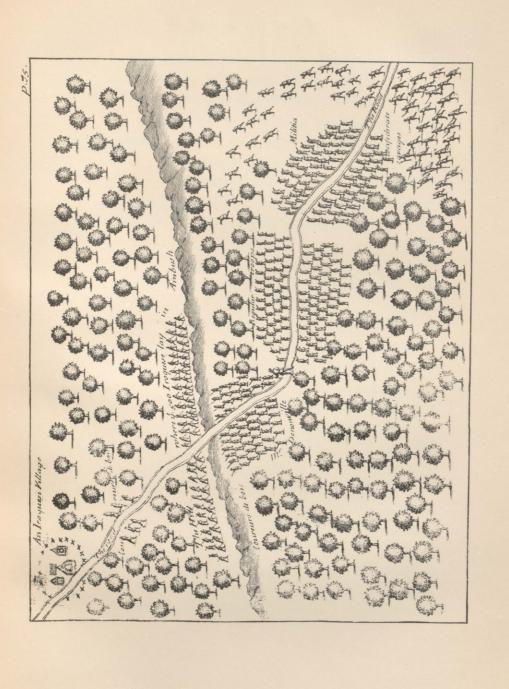
² The Abbé de Couttes, who was an uncle of Lahontan, being a brother of his mother, was an ecclesiastic well known at the court of Louis XIV.— Ep.


of that Installment was perform'd in Mr. de Louvois his Chamber, and did not last so long as the telling of the Money. I was in hopes that this generous Abbot would have bestow'd upon me some simple Benefice that he might have thrown in my way, without injuring himself: But it seems, a scruple of Conscience stood my Enemy. Upon the whole, Sir, I was e'en forc'd at last to go to Versailles to sollicit for a Place, which is the most cutting and vexatious Office in the World. Do but consider, Sir, that in those Royal Apartments Crowns sly, and no body knows where they go. One must patiently attend five or six hours a day in Mr. de Pontchartrain's Apartments, only to shew himself every time that that Minister goes out or comes in.

He no sooner appears, than every one crowds in to present Memorials clogg'd with fifty Reasons, which commonly fly off as light as the Wind. As soon as he receives these Petitions, he gives 'em to some Secretary or other that follows him; and this Secretary carries 'em to Messieurs de la Touche, de Begon, and de Saluberri; whose Footmen receive Pistoles from most of the Officers, who without that Expedient, would be in danger of catching cold at the Door of the Office of these Deputies. 'Tis from that expedient alone, that their good or bad destiny must flow. Pray undeceive your self, as to your

¹ St. Lazare was one of the military orders founded in the eleventh century, during the Crusades. It was rich and powerful, and had large property in Paris. In the seventeenth century it was amalgamated with the order of Mont Carmel, and Lahontan is sometimes known as chevalier of Notre Dame du Mont Carmel.

François Michel le Tellier, marquis de Louvois, was the great war minister of the reign of Louis XIV. Among other honors, he received in 1673 the office of vicar general of the orders of St. Lazare and Mont Carmel. — Ed.





notion of the protection of great Lords: The time is gone in which the Ministers granted whatever they ask'd for their Bastards, their Footmen, and their Vassals. There is but two or three Princes or Dukes, who being great Favourites, will meddle in protecting those that have no immediate dependance upon 'em: And if these do it, 'tis very [169] seldom; for you know that the Gentry of France is in no great Circumstances, and these great Lords have oftentimes poor Friends of their own, for whom they are oblig'd to ask places, in order to their Subfiftence. As the World goes now, the Ministers are upon fuch a foot, that they'll refuse any thing to Persons of the highest Dignity about Court, by replying, the King will have it fo, or the King will have it otherwise. And as for the Topick of Merit; that's fuch a frightful Monster, that it can have no Reception in the Ministers Offices, nay, most of the Ministers are struck with horrour when they think of it. 'Tis the Ministers, in effect, that dispose of all places, though it appears as if 'twere the King. They do what they please, without being accountable to him, for he puts all upon the affection and zeal they ought to have for his Service. They carry Extracts to him, in which the merit of the Officers they mean to prefer, is either suppos'd or extoll'd. But the Memorials of those they do not like, are far from appearing.

I'm forry I should be oblig'd to lay this truth before you; however, I mention no particular Minister, for they are not all of that kidney. I know some of 'em that would scorn to do the least injustice to any Man whatsoever; and would not suffer their Suisses, or their Lackeys, or even their Deputies

or Clerks, to intrigue for the preferment of fuch and fuch Persons by the means of Pistoles. These dexterous Intriguers, do by indirect means make more Officers, than you have hairs on your Head; and 'tis for that reason they are saluted a League off, and dignify'd as feriously with the Title of Monfieur, as their Masters are with that of Monseigneur or Grandeur. These last Titles have been acquir'd by our Ministers and Secretaries of State, with as much glory, as by our Bishops. We must not think it strange therefore, that even our General Officers [170] have the words Monseigneur and Grandeur so frequently in their Mouths, provided it be accompany'd with that of your Excellency. I fwear, Sir, I could find matter for a Book of three hundred Pages in Folio, if I had a mind to be particular upon the intrigues of the Officers and Ministers of State; upon the means by which the Sollicitors compass their ends, the notorious Knavery of a certain fort of People, and the patience with which the Officers must be fortified; upon the contempt that those meet with, who have no other Recommendation than Merit, and in a word, upon all the instances of Injustice, that are practis'd without the King's knowledge.

Let it be as it will, I must acquaint you that after a fruitless Sollicitation for what I thought I had some Title to, in consideration of my Services, I receiv'd this Answer, that the King would order Mr. de Frontenac to provide for me as handsomly as he could, when an occasion offer'd: So that I was forc'd to rest satisfi'd with my Answer, and resolve to continue a

Captain for ever; for I know very well that the Governour of Ganada can not prefer me to a higher Post.¹

Having left Versailles, I came hither with all expedition, and then went to receive the commands of the Intendant of Rochefort. He acquainted me that the Ship call'd Honore was fitting up, and that I might sail as soon as 'twas ready. He recommended to me the Chevalier de Meaupou, Madam Ponchartrain's Nephew, who is to go along with me.² This Gentleman having the curiosity to see Canada, is come hither from Paris, with a handsom Retinue. 'Tis in vain to set forth to him the tediousness of the Passage, the inconveniencies of the Sea, and the disagreeableness of the Country; for all these Arguments serve only to inslame his Curiosity. The Count d' Aunay is to convoy us to the Latitude of Cape Finisterre, at which place [171] he is to take leave of us, and return to Rochefort. We only stay for a fair Wind to put to Sea. I am,

SIR,

Yours, &c.

¹The king, in addition to the bestowal of a military order, had already promoted Lahontan to a captaincy. See *Collection de Manuscrits de la Nouvelle France*, ii, p. 62. The governor of New France had no higher appointment in his power. Roy suggests that most young officers of that time would, at the age of twenty-five, have been content with such honors.—ED.

² Probably the Sieur de Maupeau, who was later president of inquests in the Parliament of Paris and whose son was chancellor, 1763-68.—ED.

LETTER XXII.

Dated at Quebec Nov. 10. 1691.

Which contains an Account of the Authors departure from Rochel to Quebec, of his Voyage to the Mouth of the River St. Laurence, of a Ren-counter he had with an English Ship which he fought; of the stranding of his Ship; of his failing through the River St. Laurence; of the News he receiv'd, that a Party of the English and Iroquese had defeated a Body of the French Troops.

SIR,

bour of Rochel, upon our great Voyage to Canada. On the 5th of August we perceiv'd a great Ship, which the Count of Aunay gave chase to, who having a better Sailer, came up with her in three hours time, whereupon she on a sudden put up Genoese Colours. Some Guns were fir'd upon the Prow, to oblige her to strike; but the Captain was so obstinate, that Mr. d'Aunay was forc'd to give her a Broadside, which kill'd four or five of the Seamen, whereupon the rest were oblig'd to put out their Long-boat, and carry to his Ship their Passports and Bills of Lading. On the 10th, after [172] they had taken the Latitude, the Pilots thinking that they were even with Cape Finister, Mr. d'Aunay sent out his Long-boat, to

acquaint me that he was then upon his return home, upon which I wrote him a Letter of thanks. Father Bechefer a Jefuit, who had been many years Superior of the College of Quebec, whither he was now going in the fame Capacity, was forc'd to throw himself into this Long-boat, in order to his return into France, having found himself continually indispos'd, from the first day we put to Sea. On the 23d of August we had a great Storm of Wind from the North-West, which lasted about twenty four hours, being then a hundred Leagues off the Bank of Newsound-Land. This Bank takes its Name from the Island of Newsound-Land, a Map of which is here annex'd.

When the Storm was over, there fucceeded a Wind from the North-East, which drove us in ten or twelve hours, to the Mouth of the River of St. Laurence. On the 6th of September we discover'd a Ship sailing from the Coast of Gaspè, which bore down upon us with a full sail. We thought at first that they were French coming from Quebec, but their way of working the Ship discover'd to us within an hour after, that they were Enemies. After we knew them, we prepar'd to fight them, and they being about a League to the Windward of us, came quickly down upon us with full Sail, within Musket-shot. Presently they put up English Colours, and gave us a Broadside; and we put up our own Colours, and paid them home in their own Coyn. The Fight lasted two hours, and both

¹Thierry Beschefer, Jesuit missionary, came to Canada in 1665, and was for several years stationed among the Iroquois. He had been superior of the Canadian missions since 1680, and in 1688 was prefect of the College of Quebec. After this mention by Lahontan, he disappears from Canadian history, but is thought to have died at Rheims in 1711.—Ed.

fides fir'd continually one upon another, but the Sea being tempestuous, we were oblig'd to shear off as Night came on. without fuffering any other lofs, than the wounding of two Seamen, and the receiving of twenty eight or thirty shot in our Masts, Sails, and Rigging. Two days after we met Mr. Duta, Captain of the Hazardous, who was homeward bound for [173] France, being a Convoy to ten or twelve Merchant Ships. He gave me some Refreshments, and told me some news of Canada, which were very acceptable. We purfu'd our course in spight of the South-East Wind, which oblig'd us to tack about feveral ways, till we came to Portneuf, near to Tadoussac. In this place we were stranded by the fault of the Coasting-Pilot, who being obstinate for casting Anchor near the Land, was like to have been the cause of a Shipwrack. At Midnight the Ship was fo dash'd against the Sand, that I thought she was split in pieces, but the Tide ebbing by degrees, she was left lying upon the Coast, without any apparent Damage. I prefently caus'd a Kedger to be dropt in the deep Water belag'd with feveral Ropes call'd Grelins Episses (see the Explication Table,)2 and the next Morning the Tide returning fet the Ship afloat, and then we haul'd it in with the Capestan. On the 13th we cast anchor near the Red

¹ The seigniory of Portneuf lay a league and a half along the St. Lawrence River northeast of Tadoussac, in the present County of Chicoutimi, where is now Portneuf River. The fief was founded in 1636, in favor of the family of Le Neuf de la Poterie; in 1671 it passed by marriage to the Robineau family, who remained barons de Portneuf until the conquest (1760).—ED.

² In the French edition of 1728, this term is explained as follows: Grelins episses, cables made fast end to end, interlaced and joined, one to the end of the other by means of iron bolts which are called "cornets d'episse" (spiked horns).—ED.

Island, and the next day being the 14th, we pass'd that Channel without danger, by the favour of a fresh Gale from the North-East.

On the 15th we cast Anchor at the Isle of Hares 1: On the 16th we pass'd the Isle of Coudres: On the 17th we weather'd the Cape of Tourmente, and the next day we anchor'd in this Port. From the Mouth of the River to this place, we had the finest Sunshine days that ever were seen: During which time, I had both leifure and opportunity to view the Coasts on the right Hand and the left, while we tack'd about and about as the wind ferv'd. When I faw a great many Rivers on the South fide, I ask'd the Pilots why the Ships us'd to fteer their course on the North side, where there is no Anchorage to be found, but at Papinachefe, the feven Isles, and Portneuf.2 They answer'd me, that the ordinary Breezes of the rough North-West Wind, which blows upon this River for three quarters of a year, were [174] the true cause why they durst not go far from the North side; and that no body could ensure a Ship that should steer on the South side, except it were in the Months of June, July, and August. If it were not for that, I believe it would be more pleafant, more easie, and less dangerous to fail on the South, than on the North fide,

¹ Hare Island (Isle au Lièvres) lies in the River St. Lawrence west of Tadoussac. It was so named by Cartier (1545), because many hares were there captured on his voyage of discovery.—ED.

² Seven Islands is a group lying near the northerly shore of the St. Lawrence, protecting a harbor now known as Seven Islands Bay. Papinachois is a small bay at the entrance of a river of that name, in Saguenay County, Quebec. It was named from a tribe of Montagnais Indians, and is said to signify, "I like to laugh a little,"—Ep.

because one might cast Anchor every Night at the entrance of those Rivers which discharge themselves all along that Coast, and would not be oblig'd to be veering about continually Night and Day, as he is forc'd to do, when he steers his course on the North side. This, Sir, is all I had to say at present about our failing in this River, which I shall have occasion to mention to you again. After our Ship cast Anchor before Quebec, I landed with the Chevalier Meaupon, whom I conducted to the House of Mr. Frontenac, who offer'd to him as well as to me, the use of his Table and House. I am inform'd that 300 English, and 200 Iroquese, approach'd about two Months agoe to the Isle of Monreal; That the Governour of that Isle transported 15 Companies from the other fide of the River, to watch their motions; That a Detachment of the Enemy having furpriz'd our Out-Guards, attack'd the whole Body of them, and our Camp at the fame time with fo much Vigour and Courage, that they kill'd upon the fpot more than three hundred Soldiers, befides two Captains, fix Lieutenants, and five Enfigns; and that after this fatal Expedition, Mr. Valrenes, a Captain of the Marines, set out for Monreal, with a Detachment of French and Savages, to go to Fort Chambli, (for fear the Iroquese should attack that Post) who having met in their paffage a party of English and Iroquese, attack'd them vigouroufly, and defeated them.1

¹This account refers to the raiding party sent out from Albany under Peter Schuyler in August, 1691. Schuyler's report is in N. Y. Colon. Docs., iii, pp. 800-805; that of the French ibid, ix, pp. 520-524. Parkman gives a good resumé in Frontenac, pp. 289-294. Lahontan has greatly exaggerated the numbers of the slain—in all, about a hundred French were killed and wounded.—ED.

All these different Adventures give me ground to conjecture, that it will be much more difficult [175] than 'tis imagin'd, to make a good Peace with the five Nations of the Iroquese. Mr. Frontenac has given the necessary Orders to all the neighbouring Habitations, that they should transport a great quantity of Stakes and Lime in the Winter time to the Neighbourhood of this City. Farewel Sir, the last Ships which are to depart hence for France, will sail in three or four days. I am,

SIR, Yours, &c.

LETTER XXIII.

Dated at Nants Octob. 25. 1692.

Containing an Account of the taking of some English Vessels, of defeating a Party of the Iroquese, of an Iroquese burnt alive at Quebec; of another Party of these Barbarians, who having surpriz'd some Coureurs de Bois, were afterwards surpriz'd themselves. Of the Project of an Enterprize propos'd by Mr. Frontenac to the Author. Of the Authors departure in a Frigat for France, and his stopping at Placentia, which was attack'd by an English Fleet that came to take that Post from us. How the English fail'd in their Design, and the Author pursu'd his Voyage.

SIR,

THIS Letter comes from Britany, and not from Canada, from whence I parted suddenly to return into France, about two Months after I receiv'd your Letter, which I could not then answer for want of an opportunity. You tell me, that you are satisfi'd with the Description I have sent you of [176] the River St. Laurence, and that you would be very glad to have as exact an account of the whole Country of Canada. I can scarce satisfie your desire at present, because I have not yet had time to sort all my Memoirs, and therefore you must not take it amis, that I pray you to suspend your curiosity

for some time. In the mean time, here follows the Relation of some things that happen'd in *Canada*, which may be acceptable to you.

Immediately after the Ships parted from Quebec the last year, Mr. Frontenac order'd a Plan to be drawn of a Wall to encompass the City, and having transported thither all the Materials necessary for building some Redoubts of Stone, he took care to fortifie it during the Summer. Some days agoe a Gentleman of New-England call'd Nelson, was brought prisoner to Quebec, who was taken in the River of Kenebeki, upon the Coast of Acadia, together with three Ships belonging to him, and because he was a very gallant Man, Mr. Frontenac gave him a Lodging at his own House, and treated him with all manner of Civility. About the beginning of this year,

¹The plans for fortifying Quebec were made by Levasseur and Beaucourt, two young engineers from France. The walls, which were the first permanent fortifications of Quebec, were about three-quarters of a mile in extent, stretching from Cape Diamond to St. Charles River.—ED

² John Nelson, a prominent Boston merchant, was great-nephew of Sir Thomas Temple from whom he had inherited rights to Nova Scotia grants. During the Andros revolution (1689), he headed the party that secured surrender of the fort in Boston harbor, and used all his influence against the tyrannical government. Being an Episcopalian and "of gay and free temper," he was accorded no place in the provisional government, but opposed Phips and his plans. In 1691, he was captured in St. John's River on his way to Port Royal. Frontenac treated him with marked courtesy, as a reward for his kindness to French prisoners in Boston. Having found means to send information to Boston of an expected attack on Pemaquid, Nelson was deported to France, where he was kept in solitary confinement for two years. Removed to the Bastille, he made propositions for an adjustment between the crowns, and was sent to England on parole (1696). Refusing to break his parole, though the king forbade his return to Paris, he went back and remained prisoner until the peace of Ryswick (1697). Upon his release, he had trouble with the English authorities because of his disobedience, but, after an absence of ten years, was finally allowed to return to Boston. In 1707, he supported the king's party in the colony. - ED.

this Governour gave the command of a Party confifting of 150 Soldiers, to Chevalier Beaucour, with whom fifty of the Savages that were our Friends were joyn'd, in order to march on the Ice towards Fort Frontenac. About thirty or forty Leagues from Monreal, they met a Company of fixty Iroquese, who were discover'd by the Foot-steps of some of their Hunters, that had stragled out of their Cottages, and the next day they were all furpriz'd, and either had their Throats cut, or were made Prisoners. The Sieur de la Plante who liv'd in Slavery with these Wretches, had the good fortune to be present in their Company when they were defeated, and he had certainly been kill'd with his Masters, if he had not cry'd out with all his Might, Spare me, I am a Frenchman: He was one of [177] the four Officers, who had the misfortune to be taken in that fatal Incursion, which these Tygers made into Monreal, as I told you in my 17th Letter.1 The Chevalier Beaucour return'd again to the Colony with his Party, and brought along with him twelve Prisoners of the Iroquese, who were immediately conducted to Quebec: After they arriv'd, Mr. Frontenac did very judiciously condemn two of the wickedest of the Company, to be burnt alive with a flow Fire. This Sentence extreamly terrified the Governour's Lady, and the Jesuits; the Lady us'd all manner of supplication to procure a moderation of the terrible Sentence, but the Judge was

¹ Josué Dubois de Berthelot, sieur de Beaucourt, a young engineer, was the second officer on this expedition, and took command when his superior became disabled. Later, he served the colony in many capacities, planning the Quebec fortifications of 1712; acting as army officer in Newfoundland in 1705; and as governor of Three Rivers in 1730. — ED.

inexorable, and the Jesuits employ'd all their Eloquence in vain upon this occasion. The Governour answered them, "That it was absolutely necessary to make some terrible ex-"amples of Severity to frighten the Iroquese; That fince these "Barbarians burnt almost all the French, who had the mis-"fortune to fall into their Hands, they must be treated after "the fame manner, because the Indulgence which had hitherto "been shown them, seem'd to authorize them to invade our "Plantations, and fo much the rather to do it, because they "run no other hazard, than that of being taken, and well kept "at their Master's Houses; but when they should understand "that the French caus'd them to be burnt, they would have "a care for the future, how they advanc'd with fo much "boldness to the very Gates of our Cities; and in fine, That "the Sentence of Death being past, these two wretches must "prepare to take a Journey into the other World. This obstinacy appear'd surprizing in Mr. Frontenac, who but a little before had favour'd the escape of three or four Persons liable to the Sentence of Death, upon the importunate prayer of Madam the Governess; but though she redoubled her earnest Supplications, she could not alter his firm Resolution as [178] to these two Wretches.1 The Jesuits were thereupon fent to Baptize them, and oblige them to acknowledge the Trinity, and the Incarnation, and to represent to them the

¹ The lady who plead for the Iroquois must have been the intendant's wife, Madame de Champigny, as the Countess de Frontenac never came to New France. The Jesuits later reported that the terrible example made of this Iroquois prisoner had a good effect, in causing that nation to cease or mitigate the tortures of the captured French.—ED.

Joys of Paradise, and the Torments of Hell, within the space of eight or ten hours. You will readily confess, Sir, that this was a very bold way of treating these great Mysteries, and that to endeavour to make the Iroquese understand them so quickly, was to expose them to their Laughter. Whether they took these Truths for Songs, I do not know; but this I can affure you, that from the Minute they were acquainted with this fatal News, they fent back these good Fathers without ever hearing them; and then they began to fing the fong of Death, according to the custom of the Savages. Some charitable Person having thrown a Knife to them in Prison, he who had the least Courage of the two, thrust it into his Breast, and died of the Wound immediately. Some young Hurons of Lorette, aged between fourteen and fifteen years, came to seize the other, and carry him away to the Diamant Cape, where notice was given to prepare a great pile of Wood. He ran to death with a greater unconcernedness, than Socrates would have done, if he had been in his case. During the time of Execution he fung continually; "That "he was a Warriour, brave and undaunted; that the most "cruel kind of Death could not shock his Courage, that "no Torments could extort from him any Cries, that his "Companion was a Coward for having kill'd himself through "the fear of Torment; and lastly, that if he was burnt, he "had this Comfort, that he had treated many French and "Hurons after the same manner. All that he said was very true, and chiefly as to his own courage and firmness of Soul;

for I can truly swear to you, that he neither shed Tears, nor was ever perceiv'd to Sigh; but on the contrary, during all the time that he suffer'd [179] the most horrible Torments that could be invented, and which lasted about the space of three hours, he never ceas'd one Minute from finging. The foles of his Feet were roafted before two great Stones red hot, for more than a quarter of an hour; the tops of his Fingers were fcorch'd in a Stove of lighted Pipes; during which Torture he did not draw back his Hand. After this the feveral joynts of his Body were cut off, one after another: The Nerves of his Limbs and Arms were distorted with a little Iron Wand, after such a manner, as cannot possibly be express'd. In fine, after many other Tortures, the hair of his Head was taken off after fuch a manner, that there remain'd nothing but the Skull, upon which these young Executioners were going to throw some burning Sand, when a certain Slave of the Hurons of Lorette, by the order of Madam the Governess, knock'd him on the head with a Club, which put an end to his Martyrdom. As to my felf, I vow and swear, that the Prologue of this Tragedy, created in me fo great a Horror, that I had not the curiofity to fee the end of it, nor to hear this poor Wretch fing to the last moment of his Life. I have feen fo many burnt against my Will, amongst those People where I sojourn'd, during the course of my Voyages, that I cannot think of it without trouble. 'Tis a fad Spectacle, at which every one is obliged to be present, when he happens to Sojourn among these Savage Nations, who inflict this cruel kind of Death upon their Prisoners of War; for as I have told you in one of my Letters, all the Savages practise this barbarous Cruelty. Nothing is more grating to a civil Man, than that he is oblig'd to be a Witness of the Torments which this kind of Martyrs suffer; for if any one should pretend to shun this Sight, or express any Compassion for them, he would be esteem'd by them a Man of no Courage.

[180] After the Navigation was open and free, the Sieur St. Michel a Canadan, set out from Monreal for the Beaver Lakes, at the Head of a Party of the Coreurs de Bois, with feveral Canows laden with fuch Goods as are proper for the Savages. In their passage from Long-Saut, to the River of the Outaouas, they met fixty Iroquese, who surpriz'd them, and cut all their Throats except four, that had the good fortune to escape, and carry the news to Monreal.1 As soon as this fatal accident was known, the Chevalier Vaudreuil, put himself in a Canow with a Detachment, and pursu'd this party of Iroquese, being follow'd by a hundred Canadans, and some confederate Savages. I know not by what chance he had the good fortune to overtake them, but so it was, he surpriz'd them, and attack'd them with Vigour, upon which they fought desperately, but at last they were defeated. This Victory cost us the lives of many of our Savages, and of three or four of our Officers.

¹ St. Michel, the leader, was carried captive to Onondaga, whence he escaped in 1693, just as he was to be burned at the stake. Nearly naked, without food or weapons, he made his way in twenty-four days to Quebec, where he gave warning of an approaching Iroquois raid. — Ed.

The Iroquese that were taken, were carried to the City of Monreal, near which place they were regal'd with a Salvo of Bastinadoes.¹

About the beginning of the Month of July, Mr. Frontenac having receiv'd some News from the Commander of the Lakes,² spoke to me of a certain Project, which I had formerly shown him to be of great Importance: But because he did not sufficiently consider all the advantages that might be reap'd from it, and on the contrary, apprehended a great many difficulties would attend the putting it in execution, he had altogether neglected this Affair, of which I shall give you the following account.

I observ'd to you in my 17th Letter, the great Importance and Advantage of the Forts of Frontenac and Niagara, and that in the conjuncture of Circumstances wherein Mr. Denonville then found them, it was impossible to preserve them. You have also [181] remarqu'd the advantages which the Savages have over the Europeans, by their way of fighting in the Forrests of this vast Continent. Since we cannot destroy the Iroquese with our own single Forces, we are necessarily oblig'd to have recourse to the Savages that are our Allies: And 'tis certain, as they themselves foresee, that if these Bar-

¹ For an account of Vaudreuil's pursuing party, see N. Y. Colon. Docs., ix, pp. 531, 536.—ED.

² This was Louis de la Porte, sieur de Louvigny, who was commandant at Mackinac 1690-94. He was an able officer, who saw much service in the colony; was major of Quebec in 1703; led several expeditions to the upper country, notably that of 1716 to Wisconsin; and was drowned in a shipwreck (1725). For fuller details see Wis. Hist. Colls., v, pp. 67-77, 108-110; xvi, index.—ED.

barians could compais the Destruction of our Colonies, they would be fubdued by them fooner or later, as it has happen'd to many other Nations, fo they know it to be their Interest to joyn with us to destroy these Banditi's. Now fince they are well affected to this defign, we must endeavour to faciliate to them the means of putting it in execution, for you may eafily believe that these People, as favage as they are, are not so void of Sense, as to travel two or three hundred Leagues from their own Country, to fight against their Enemies, without being fure of a place of retreat, where they may repose themfelves, and find Provisions. There is no question therefore, but we should build Forts upon the Lands of the Iroquese, and maintain them in spite of their Teeth. This, Sir, is what I propos'd above a year agoe to Mr. Frontenac, and it is what he would have me still to undertake. I project therefore, to build and maintain three Forts upon the course of the Lakes, with fome Veffels that shall go with Oars, which I will build according to my Fancy; but they being light, and of great carriage, may be manag'd either with Oars or a Sail, and will also be able to bear the shocks of the Waves. I demand fifty Seamen of the French Biscay, for they are known to be the most dexterous and able Mariners that are in the World. I must also have two hundred Soldiers, chosen out of the Troops of Canada. I will build three little Caftles in feveral places, one at the mouth of the Lake Errie, which you fee in my Map of Canada, under the name of Fort Suppose, besides two [182] others. The fecond I will build in the fame place where it was when I maintain'd it, in the years 1687, and 1688, whereof

I have wrote to you in my 14th and 15th Letter: and the third at the Mouth of the Bay of Toronto, upon the same Lake.1 Ninety Men will be fufficient to Garrison these three Redoubts, and perhaps a smaller number; for the Iroquese who never faw a Canon, but in a Picture, and to whom an ounce of Powder is more precious than a Lewis-D'or, can never be perswaded to attack any kind of Fortification. I defire of the King for putting this Project in execution, 15000 Crowns a year, for the Maintenance, Entertainment, Subfistance, and pay of these 250 Men. It will be very easie for me to transport with the abovemention'd Vessels 400 Savages, into the Country of the Iroquese, whenever I have a mind. I can carry Provisions for 2000, and transport as many Sacks of Indian Corn, as are necessary for maintaining these Forts both in Winter and Summer. 'Tis easie to have plenty of Hunting and Shooting in all the Isles, and to contrive ways for croffing the Lakes; and it will be fo much the more easie to pursue the Iroquese in their Canows, and fink them, that my Vessels are light, and my Men fight under a Cover. In fine, if you faw the Memorial which I am to present to Mr. Pontchartrain, you would find that this Enterprize is the finest and most useful that can be invented, to distress the Iroquese in time of War, and confine them within bounds in time of Peace. Mr.

¹ Toronto Lake was the early name of Lake Simcoe. Lahontan appears to apply it to the entire Georgian Bay, whence the Toronto portage led through the peninsula to Lake Ontario. His intended fort was to control this passage to Canada, as that on Lake Erie commanded the route by the Great Lakes. A contemporary document appears to be concerned with that part of Lahontan's project that related to the post at Detroit. See Roy, Labontan, pp. 94, 95.—ED.

Frontenac has joyn'd to it a private Letter to Mr. Pontchartrain, wherein he observes to him, that if this Project were well put in execution, these terrible Enemies would be oblig'd in two years time, to abandon their Country. After this he adds, that he judges me sufficiently qualified to go upon such an Interprise; and believes I will make my point good. Perhaps he might have light on others that know the Country and Customs of the Savages better than [183] I do: But by an accident which do's not tend much to my advantage, I have purchas'd the Esteem and Friendship of these Savages, which in my opinion was the only reason that mov'd Mr. de Frontenac to single out me for this Service.

July the 27th the Governour having given me his Packet for the Court, and the St. Ann Frigat being rigg'd and fitted out according to his Orders, I imbarqu'd in the Port of Quebec, and after five days failing, we met in the River of St. Laurence, over against Monts notre dame, twelve Merchantmen bound from France for Quebec, under the Convoy of Mr. d'Iberville, Captain of the Poli. August the 8th, we got clear of the Bay of St. Laurence, by the help of a Westerly Gale, and that in such fair and clear Weather, that we descry'd the Islands of Cape Breton and Newfound-Land, as distinctly, as if we had been within a Musket-shot of 'em. The nine or ten following days were so far of a different stamp, that we could scarce see from

¹ Iberville was to continue to the coast of Acadia and attack Fort Pemaquid. The plan proved abortive, because the English authorities were notified by the prisoner Nelson. The "Poli" was wrecked the following year off the coast of Newfoundland.—ED.

the Prow to the Poop of the Ship, for all of a fudden there fell the thickest and darkest Fog that ever I saw. At the end of these days the Horison clearing up, we stood in for Newfound-Land, descrying Cape St. Mary; and by making all the sail we could, arriv'd that very day in the Port of Placentia.

In that Port I found fifty Fishermen, most of which were of French Biscay, and thought to have set out for France along with them in a few days: But they were longer in getting ready than I thought for, and when we were just ready to break ground, we were inform'd by some Fishermen, that five large English Ships were come to an Anchor near Cape St. Mary. This Intelligence prov'd very true, for on the 15th of September they cast Anchor in fight of Placentia. The 16th they weigh'd, and came to an Anchor in the Road, out of the reach of our Guns. Upon this the Governour was not a little perplex'd, for he had but fifty Soldiers in his Fort, and a very [184] fmall moiety of Ammunition. Befides, the Fort was commanded by a Mountain, from whence he might be gall'd with Stones flung out of Slings; and 'twas to be fear'd, the English would possess themselves of that high Ground. I march'd with fixty of the Seamen belonging to the Fishermen, to prevent their Landing, in case they attempted to make a

¹ Placentia, the French post upon Newfoundland, possessed an excellent harbor. Together with a portion of the southern shore of the island, it had been sold (1662) by Charles II to Louis XIV, who immediately erected a fortification at this point. Before King William's War, the defences had fallen into ruin, and the place become the resort of privateers who sallied forth to attack English fishing and trading vessels. Since 1690 the French had been occupied in restoring the stronghold, and rebuilding the fort, named St. Louis.—ED.

Descent at a certain place call'd la Fontaine; and I compass'd my end without firing a Gun. In effect, fix or seven hundred English put in to the Land in twenty Sloops, with a defign to have landed at that place; upon which my vigorous Cantabrians being full of fire and forwardness, appear'd too soon upon the shoar, in spite of my Teeth, and by that means oblig'd the English to take another course, and row with all their might to the back of a little Cape, where they threw in a Barrel of Pitch and Tar that burnt two arpents of Thickets. The 18th about Noon, perceiving that a little Sloop put off from the Admiral with a white Flag on its Prow, and made towards the Fort, I run in thither immediately. The Governour had took care to fend out one of his own Sloops with the fame Flag, to meet the other, and was furpris'd when she return'd with two English Officers on board. These Officers gave the Governour to understand, that the Admiral desir'd he would send an Officer on board of him, which was done accordingly; for Mr. de Coste-belle 1 and I, went on board of the Admiral, who receiv'd us with all Respect and Civility, and regal'd us with Sweet-meats, and feveral forts of Wines, with which we drank the Healths of the Admirals of France, and England. He shew'd us his whole Ship, to the very Carriages of the Guns,

¹ Sieur Pastour de Costabelle was sent to Placentia in 1687 in command of a detachment of troops. Upon the retirement of the governor, he assumed control until superseded by De Brouillon (1690), under whom he became second in command, and with whom he was a confederate in enriching himself from the profit of the public service. In 1701 Costabelle succeeded De Brouillon as governor of Placentia—an office he held for about twelve years, when he was sent to take charge of Isle Royal (Cape Breton).—ED.

and then gave the Sieur de Costebelle to know, that 'twould be a great trouble to him to be oblig'd to take Placentia by the force of Arms, in regard that he forefaw, fuch an Enterprife would prove fatal to the Governour, to the Garrison, and all the [185] Inhabitants, upon the account that he would find a great deal of difficulty in preventing the Pillaging and other Disorders; That in order to avoid this Misfortune, 'twould be a prudential part in the Governour to come to a Composition. Our Officer being fully acquainted with the Governour's Mind, made answer in his name, that he was resolv'd upon a vigorous defence, and would rather spring the place in the Air, than furrender it to the Enemies of the King his Master. After a mutual exchange of Compliments, we took leave of him, and being ready to get into our Sloop, he told us with embraces, that he was infinitely forry he could not falute us with his Guns, in the room of which he order'd five or fix Huzza's, with a Long live the King. When we went into the Boat, we return'd him the fame number of shouts, to which he return'd a feventh that finish'd the Ceremony. Upon our return to the Fort, Mr. de Costebelle gave the Governour an account of the force of the Admiral's Ship. The St. Albans (fo the Ship was call'd) carried fixty fix Guns mounted, and fix hundred Men Complement, but the other Ships appear'd to be of less force.

The next day, which was the 19th, they advanc'd within Canon-shot of the Fort, where they lay bye, while a Sloop row'd up to the Batteries. The Governour sent out another

Sloop to know what the matter was, and was answer'd, that if he had a mind for a Parley in the time of the Ingagement, he should put up a red Flag for a Signal. I was then posted at la Fontaine, to oppose a Descent; for that was the only place that could be serviceable to the English, in order to master Placentia. The English ought to have consider'd, that their Cannon would do no service against an impenetrable Rampart, and that they would lose their labour in shooting against Flints and Earth. But it seems, they were oblig'd by express Orders from the Prince of Orange, to do [186] it, and at the same time to expose themselves to the danger of being sunk, which had certainly been effected, if we had had Powder and Ball enough for the Canonading lasted almost five hours.

The 20th a French Pilot who was Prisoner on board of the Admiral, made his escape by throwing himself into the Sea in the Night-time. He landed at the place where I lay in Ambuscade; and after he had given me an account of what pass'd in the Fleet, I sent him to the Governour's House. He inform'd me, that they had design'd a Descent with seven or eight hundred Men, but alter'd their Resolution, upon the apprehension, that there were fourteen or sisteen hundred Seamen ready to oppose them; that they were of the opinion, that my sixty Biscayans who discover'd themselves upon the shoar at la Fontaine, in spite of all I could do, had no other view but to draw 'em into an Ambuscade, by tempting 'em to come up. The 21st they set sail with a North-East Gale, after having burnt all the Houses at Pointe Verte, where the Governour had sent a Detachment by way of Precaution that

fame very day; but the ways were so impracticable, that the Detachment could not get there in time to oppose the Enemy. This one may justly say, that if it had not been for the Captains of the Biscay Ships that were then at Placentia, that place had undoubtedly fallen into the hands of the English: And this I can convince you of, when you and I meet. In this bloody Expedition, the English lost six Men; and on our side the Sieur Boat, Lieutenant of a Nantes Vessel, had his Arm shot off. In sine, the English did all that Men could do, so that nothing can be said against their Conduct.

October the 6th, I took shipping in pursuit of my Voyage to France, being accompany'd with several other Vessels. The Westerly Winds were so favourable to us in our passage, that we came to an Anchor [187] on the 23d at St. Nazere, which lies but eight or nine Leagues for this place.² I am to set out immediately for Versailles; in the mean time, I am,

SIR,

Yours, &c.

¹The English ships were commanded by Commodore Williams, whose management of the attack was later criticized. Comparison with the documentary reports of this expedition, proves that Lahontan was accurate in this account. Charlevoix drew from it largely in his *History*, iv, pp. 222–226. The governor represented to the court the services of Lahontan on this occasion. See Roy, *Lahontan*, p. 97.—ED.

² St. Nazaire is a harbor at the mouth of the Loire River. — ED.

LETTER XXIV.

Dated at Nantes May 10. 1693.

Containing an Account of Mr. Frontenac's Project, which was rejected at Court, and the reason why it was rejected. The King gives the Author the Lieutenancy of the Isle of Newfound Land, &c. together with a free Independent Company.

SIR,

T AM now once more at Nantes, from whence I wrote to you I in October last. I am now return'd from Court, where I presented to Mr. Pontchartrain Mr. Frontenac's Letters, and the Memorial I mention'd in my last. I was answer'd, that it would not be proper to execute the Project I propos'd because the forty Seamen which were necessary for my purpose, could not now be allow'd me, and befides the King had given Orders to Mr. Frontenac, to make Peace with the Iroquese upon any terms whatfoever. This Inconveniency also was found to attend the Project, that after the Forts which I intended to build upon the Lakes were intirely finish'd, the Savages that are our Friends and Confederates, would rather feek after Glory, by making [188] War upon the Iroquese, than take pleasure in Hunting the Beavers, which would be a confiderable damage to the Colonies of Canada, that fubfift only as one may fay, by the trade of Skins, as I shall shew you more

particularly in a proper place. The English will by no means take it ill, that we do not build these Forts, for besides that, they are too much concern'd for the preservation of the Iroquese, they will always be ready to furnish with Merchandize the Savage Nations, that are our Allies, as they have done hitherto. I must own my self mightily oblig'd to the English, who attack'd us at Placentia the last year; they declar'd publickly, though without any just ground, after they arriv'd in England, that they would infallibly have taken that place, if I had not oppos'd their Descent. I have already inform'd you, that I did not at all hinder them from Landing at the place where I was posted with fixty Biscayan Seamen: So that they attribute to me a glorious Action, in which I had no share, and by that means have done me fo much Honour, that his Majesty hath bestow'd upon me the Lieutenancy of the Isle of Newfound-Land and Acadia, which I never deferv'd upon that score. Thus you see, Sir, that many times such Persons are preferr'd, who have no other Patrons in the World, but pure Chance. However, I should have been better pleas'd, if I could have put the abovemention'd Project in execution, for a folitary Life is most grateful to me, and the manners of the Savages are perfectly agreeable to my Palate. The corruption of our Age is so great, that it seems the Europeans have made a Law, to tear one another in pieces by cruel Usage and Reproaches, and therefore you must not think it strange, if I have a kindness for the poor Americans, who have done me so many favours. I am to fet out the next day after to Morrow, from this [189] place, in order to embark at St. Nazere. The

Messieurs d'Angui, two Nantes Merchants, have taken upon them to maintain the Garrison of Placentia, upon condition of certain Grants made by the Court, who furnishes them with a Ship, wherein I am to have my Passage. Pray send me your News by some Ships of S. John de Luz, which are to sail from this place within two Months, in order to truck with the Inhabitants of Placentia.

I cannot conclude this Letter, without giving you some account of a Dispute I had very lately at my Inn, with a Portugueze Phyfician, who had made many Voyages to Angola, Brezil, and Goa. He maintain'd, that the People of the Continent of America, Afia, and Africa, were descended from three different Fathers, which he thus attempted to prove. The Americans differ from the Ahatics, for they have neither Hair nor Beard; the features of their Face, their colour and their customs are different; besides that, they know neither meum nor tuum, but have all things in common, without making any property of Goods, which is quite contrary to the Afiatic way of living. He added, that America was fo far diftant from the other parts of the World, that no body can imagine, how a Voyage should be made into this New Continent, before the use of the Compass was found out; That the Africans being black and flat Nos'd, had fuch monftrous thick Lips, fuch a flat Face, fuch foft woolly Hair on their Head, and were in their Constitution, Manners, and Temper, so different from the Americans, that he thought it impossible, that these two forts of People should derive their Original from Adam, whom this Physician would have to refemble a Turk or a Persian in his

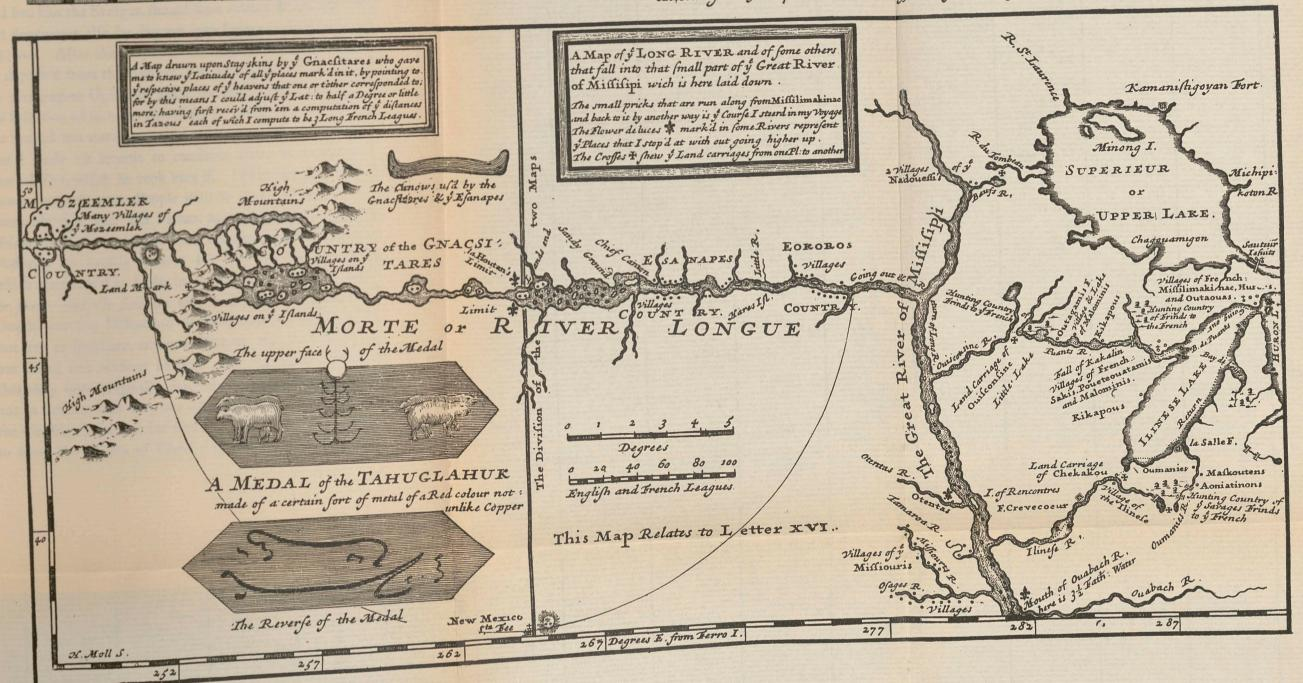
Air and Figure. I answer'd him presently, that supposing the Scripture did not give convincing evidence, that all Men in general are descended from one first Father, yet his reasoning would not be fufficient [190] to prove the contrary, fince the difference that is found between the People of America and Africa, proceeds from no other cause but the different qualities of the Air and Climat in these two Continents: That this appears plainly to be true, because a Negro Man and Woman, or a Savage Man and Woman, being transplanted into Europe, will produce such Children there, who in four or five Generations, will infallibly be as white, as the most ancient Europeans. The Physician deny'd this matter of Fact, and maintain'd, that the Children descended from this Negro Man or Woman, would be born there as black as they are in Guinea; but that afterwards the Rays of the Sun being more oblique and less scorching than in Africa, these Infants would not have that black shining Lustre, which is so easily distinguished upon the Skin of such Negroes as are brought up in their own Country. To confirm his Hypothesis, he affur'd me, that he had feen many Negroes at Lisbon, as black as in Africa, tho' their Great Grandfather's Grandfather had been transplanted into Portugal many years agoe. He added also, that those who were descended from the Portugueze, that dwelt at Angola, Cape Vert, &c. about a hundred years agoe, are fo little tawn'd, that 'tis impossible to distinguish them from the Natives of Portugal: He further confirm'd his way of reasoning, from an uncontestable matter of fact, for, fays he, if the Rays of the Sun were the cause of the blackness of the Negroes,

from hence it would follow, that the Brazilians being fituate in the same degree from the Equator with the Africans, should be as black as they are; but fo they are not, for 'tis certain their Skin appears to be as clear as that of the Portuguese. But this was not all, he maintain'd farther, that these who are descended from the first Savages of Brazil, that were transported into Portugal, above an Age agoe, have as little Hair and [191] Beard as their Ancestors, and on the contrary, those who are descended from the first Portugueze, who peopl'd the Colonies of Brazil, are as hairy, and have as great Beards, as if they had been born in Portugal. But after all, continued he, though all that I have faid is absolutely true, yet there are some People, who rashly maintain, that the Children of the Africans and Americans, will by degrees degenerate in Europe. This may happen to those whose Mothers receive the imbraces of Europeans, which is the reason why we see so many Mullatto's in the Isles of America, in Spain, and in Portugal: Whereas if these Women had been as closely kept up in Europe, as the Portugueze Women are in Africa and America, the Children of the Brafilians would no more degenerate than those of the Portugueze. Such Sir, was the reasoning of this Doctor, who hits the matter pretty justly towards the end of his Discourse; but his Principle is most false, and most absurd, for no Man can doubt, unless he be void of Faith, good Sense and Judgment, but that Adam was the only Father of all Mankind. 'Tis certain, that the Savages of Canada, and all the other People of America, have not naturally either Hair or Beard; that the features of their Face, and their colour apThe Dwelling Houses of the TAHUGL AUK, with are 80 paces in length according to the Draught that & Mozeemlek flaves gave me upon & Barks of Trees.



The Vessels us'd by the TAHUGLAUK in wich 200 men may row;
provided they are such as som of y Mozeemlek people drew to me upon Barks of Trees.

According to my computation such a Vessel must be 130 foot long from the prow to the stern.



proaching to an Olive, show a vast difference between them and the Europeans. What is the cause of these things I know not, and yet I cannot believe them to be the effect of their Air and Food. For at that rate, those who are descended from the French, that first setled in Canada near a hundred years agoe, and for the most part run up and down in the Woods, and live like the Savages, should have neither Beard nor Hair, but degenerate also by degrees into Savages, which yet never happens. After this Phyfician had alledg'd all these Reasons, he digress'd from this Subject, and having a mind to discover his extravagant Opinions, ask'd me what I [192] thought of the Salvation of fo many Americans, to whom in all probability the Gospel was never preach'd. You may very well believe, that I made no scruple to condemn them by wholesale to Eternal Fire, which he took very ill. 'How can you, faid he, 'condemn these poor People with so much affurance: 'Tis 'probable that their first Father, having never finn'd as our 'Adam did, had a good Soul, and an upright Heart, fince his 'Posterity do exactly observe the Law of natural Equity, 'which is express'd in Latine in these well known words, Alteri 'ne feceris quod tibi fieri non vis; and allow no property of 'Goods, nor any Distinction or Subordination among them, 'but live as Brethren, without Disputes, without Suits, with-'out Laws, and without Malice. But supposing, added he, 'that they were originally descended from Adam, we ought 'not to believe, that they are damn'd for their ignorance of 'the Christian Doctrine, for who can tell but God may impute 'to them the Merits of Christ's Blood, by ways secret and

'incomprehenfible to us; and befides, (supposing that Man 'has a Free Will) his Divine Majesty without doubt will have 'a greater regard to his moral Actions, than to his Worship 'and Belief. The want of Knowledge, continued he, is an 'Unhappiness, but not a Crime, and who can tell but God has 'a mind to be honour'd by infinite ways of paying him Hom-'age and Respect, as by Sacrifices, Dances, Songs, and the 'other Ceremonies of the Americans? He had scarce made an end of his Discourse, when I fell foul upon him with all my might, as to the preceding Points; but after I had given him to understand, that if among the multi vocati, i. e. those who profess the true Religion, who are but a handful of Men, there are found but Pauci electi, all the Americans must be in a very deplorable condition: He answer'd me impudently, that I was very rash [193] to determine who should be in the number of the Reprobate at the last Judgment, and to condemn them without giving any Quarter; for, fays he, this is to infult the Wisdom of God, and to make him deal as capriciously by his Creatures, as St. Paul's Potter did by his two Veffels. Neverthelefs, when he faw that I treated him like an impious, unbelieving Wretch, he to be even with me, reply'd in these foolish words, Fidem ego hic quæ adhibetur Mysteriis sacris interpello, sed fidem illam quæ bonæ mentis soror est, quæq; rectam rationem amat. From hence you may judge, Sir, whether this fine Physician was able to remove Mountains. I am,

SIR,

Yours, &c.

LETTER XXV.

Dated at Viana in Portugal January 31. 1694.

The Author's departure from France for Placentia. A Fleet of 30 English Ships came to seize upon that place; but is disappointed, and sheers off. The Reasons why the English have bad success in all their Enterprises beyond Sea. The Author's Adventure with the Governour of Placentia. His departure for Portugal. An Engagement with a Flushing Privateer.

SIR,

DO not at all doubt but you will be fensibly affected with my sad and fatal Misadventure, which I am now to give you an account of. And first [194] you must know, that after we had waited for a fair Wind sifteen or twenty days at St. Nazere, we set sail on the 12th of May last. Our Passage was neither long nor short, for we arriv'd at the Harbour of Placentia the 20th of June, having taken an English Ship laden with Tobacco, on the edges of the Bank of Newfound Land. After I landed, I went to salute Mr. Brouillon, Governor of Placentia, and declar'd to him how glad I was to obey the Orders of so wise a Commander. He answer'd, that he was much surpriz'd

¹ Jacques François de Brouillon belonged to a good family from Guienne, France, and had served as an infantry officer since 1670. Twenty years later he was honored with the appointment of governor of Placentia, where he arrived early in the spring of 1690. He was an officer of merit, but inclined to peculation, and both merchants

to find, that I had follicited to be employ'd there, without acquainting him with it the preceding year; and that he now plainly perceiv'd, that the Project about the Lakes of Canada, (which I had mention'd to him) was a mere sham pretence. I endeavour'd in vain to perswade him to the contrary; for it was not possible for me to undeceive him.1 Nevertheless, I landed my Goods, and hir'd a private House, till such time as I could build one for my felf, which I carried on with fo much diligence, that it was finish'd in September, by the assistance of the Ship-Carpenters, who were lent me gratis, by all the Biscay Captains. The Sieur Beray of St. John de Luz,2 arriv'd at Placentia on the 18th of July, with one of his Ships, and brought me a Letter, wherein you acquaint me, that in regard to your Nephew defires to vifit Canada the next year, you would be very glad to have a Dictionary of the Language of the Savages, together with the Memoirs which I promis'd you.

On the 16th of September we perceiv'd an English Fleet of twenty four Sail, which cast Anchor in the Road much about the time that it was discover'd. It was commanded by Sir Francis Wheeler, who had gone to Martinico with a design

and habitants made frequent complaints under his administration. He remained in Placentia until 1701, when he was transferred to Acadia, serving there as governor until his death in 1705. Indications are not lacking from official sources that Lahontan's accusations against De Brouillon had some justification. See Roy, Labontan, pp. 176-179.—ED.

¹ Roy shows from the letters of De Brouillon himself, that the arrival of Lahontan in the capacity of lieutenant of the king, not only deprived the governor of certain sources of profit, but also of hopes for placing his brother in that position.—ED.

² St. Jean de Luz is a small port at the southwestern extremity of France on the Bay of Biscay. It had considerable commerce with Placentia and its fisheries. — ED.

to feize that Isle, and in his return from thence had fail'd to New England, to take in some Forces and Ammunition there, in order to make himself Master [195] of Placentia; but when he discover'd a Redoubt of Stone lately built upon the top of the Mountain, which I mention'd to you in my last Letter but one, he thought it more advisable to return quietly into Europe, than to make a fruitless Attempt. We had planted four Canon upon this high Redoubt, which fo gaul'd the Ships of his Fleet, that they were forc'd to weigh Anchor, and hoist Sail sooner than they intended. The fault of the English upon this occasion, was, that they did not enter the Harbour the fame day that they appear'd before the place. I have observ'd it many times, that Attempts do commonly mifcarry, by delaying them for a little while; and of this I could give you at least fifteen or fixteen Instances within the compass of my own Knowledge. But now I return to the Quarrel the Governour had with me.

Fancying that I had follicited my Employments without taking notice of him, he treated me with all manner of Reproaches and Outrages, from the time of my Landing, to that of my Departure, and was not fatisfy'd with appropriat-

¹ Sir Francis Wheler, born in 1656, entered the navy when twenty-two years of age, and by 1680 was captain of a man of war. The following year he captured two Algerine corsairs, and was knighted by James II in the last year of his reign. After the Revolution (1688) Wheler was made rear-admiral and sent with a squadron to the West Indies. There he made an unsuccessful attack on Martinique (April, 1692), and arrived in Boston June 10, where he requested Phips to coöperate in a second attack upon Quebec. Finding that impracticable, he sailed for Placentia, with the results Lahontan details. The following year (1694) his flag ship foundered off the coast of Gibralter, and the admiral, with all on board, was lost. — ED.

ing to himself the Profits and Advantages of the free Company that was given me, but likewise stop'd without any scruple, the pay of the Soldiers that were employ'd in the Cod-sishing by the Inhabitants, and made the rest work without Wages. I shall take no notice of his publick Extortion; for tho' he has formally counteracted the ten Articles contain'd in the Orders of Lewis the 10th, yet he had so many Friends in all the Courts, that he could not be found guilty: There's some pleasure in making Presents in his way, for by them he has made 50000 Crowns per fas & nefas, in the space of three or four years. I should never have done, if I offer'd to give you a particular account of all the trouble and vexation he gave me. I shall only mention three Instances which crown'd all the rest.

Fishermen set sail, while I was entertaining at Supper some of the Inhabitants, he came Mask'd into my House, with his Servants, and broke the glass Windows, Bottles, and Drinking-Glasses, and threw down the Tables, Chairs, Chests of Drawers, and every thing that came to hand. Before I had time to get into my Chamber, and take my Pistols, this insolent Mob disappear'd very seasonably; for I would have loaded my Pistols and pursu'd them, if my Guests had not hindred me. Next Morning his Servants fell upon mine, who expected nothing less than to be thresh'd to death with Clubs. This second insult having provok'd my Patience to the last degree, I was meditating some Revenge upon these Assassins, when the Recollets came and remonstrated to me, that I must diffem-

ble my Resentment, to prevent any Innovation in the King's Affairs. Then I resolv'd to shut my self up, and apply my self to Study, to divert the vexatious Thoughts, of not being able to pull off my Mask. The third trick which he play'd me, at the end of three days, was this; he sent to arrest two Soldiers, whom I had imploy'd to cut down some Grass in the Meadows, about half a League from the Garrison: They were seiz'd while they were Mowing, bound and carried away Prisoners, under the pretence of being Deserters, because they had lain two Nights out of the Garrison, without his leave; and, which would have prov'd yet more fatal to these innocent Men, he had certainly caus'd 'em to be knock'd on the Head, on purpose to vex me, if the Recollets, and his own Misse, had not earnestly interceded on their behalf.

After this Accident, the Recollets advised me to go and see him, and to entreat him to put an end to all his Persecutions, assuring him at the same time, that I was entirely his Servant and Friend. Durus est bic sermo. Whatever reluctancy I had to yield to an advice so [197] contrary to nature, which, I must confess, struggled suriously within me, yet I offer'd so much violence to my self, that I submitted to it. I was at his House, went into his Chamber, and being with him all alone, I spoke to him for a quarter of an hour in the most submissive Terms, that any Slave could use. I am asham'd to make this Confession to you, for I blush to my self every time I think of so mean a submission. However, instead of his listening to my Reasons, and treating friendly with me, he fell into a most furious Passion, and loaded me with a torrent of most bitter

Reproaches. In this case, Sir, I preferr'd the Service of the King, before the Punctilio's of Honour, for I did nothing but retir'd to my own House, being well satisfy'd that I was not affaffinated by his Domesticks: But the disorder which this Affair produc'd, would require a long Discourse. It will be more to the purpose, to come to matter of Fact; I do affure you, that he would have laid me up, if the Inhabitants had appear'd to be in his Interest. He pretended that he had been infulted, and confequently that he was in the right in revenging himself, whatever it cost him. But the tragical end of a Governour, whose Throat was cut in this Country about thirty or forty years agoe, furnish'd him with abundant matter of Reflexion. He judg'd it therefore his fafest way to diffemble his Anger, being perswaded, that if I should have run him through with my Sword, the Soldiers and Inhabitants would have favour'd my escape to the English, in the neighbourhood of Placentia. In the mean time the Recollets, who had a mind to compose these growing Differences, found no great trouble in reconciling us, for they Remonstrated to him, of what confequence it would be for us to live in a good Correspondence, and to avoid the troubles that would enfue upon our quarrels. This propofal of an Accomodation, was in appearance [198] most agreeable to him, and fo much the rather, because he was glad to diffemble his Refentments by the external figns of Friendship. So we faw and embrac'd one another with mutual Protestations of forgetting all that had pass'd between us.

After this Reconciliation, I had reason to believe, that

his Heart would not give the lye to his Mouth, because I thought he was not so imprudent as to inform the Court of fome Trifles, wherein he would appear to have profituted his Honour; but I was deceiv'd, for he took the pains to add afterwards to the Verbal Process he had given in before our Accommodation, some falshoods which he ought to have conceal'd. 'Tis needless to acquaint you, how by chance his Papers fell into my Hands; that Indifcretion might prove a disadvantage to some Persons, whom Heaven bless. I shall only tell you, that after the Recollets had feen and read the Allegations contain'd in his Papers, they made no scruple to advise me to take care of my felf, and ingeneously declar'd to me, that they never intended to meddle any more in that Affair, because they perceiv'd that they had innocently contributed to do me a prejudice, by restoring peace between him and me.1 This wholfom advice made me perceive the danger to which I should be expos'd, if I continued any longer at Placentia, infomuch, that the fear I had of being fent to the Bastile, after the arrival of the Ships from France, made me resolve to abandon all hopes of making my fortune here, and to throw up my Places. After the Inhabitants were acquainted with this News, all of 'em except three or four, came running to my House, to assure me they were ready to sign my Verbal

¹ For copies of De Brouillon's accusations against his lieutenant, taken from the French archives, see Roy, *Labontan*, pp. 100, 101. It is amusing reading, as one recognizes the unpopularity of the governor with the inhabitants, and the mocking spirit of Lahontan who composed satiric songs concerning his superior, and sang them in the taverns of Placentia. — ED.

Process, in case I would change my Resolution: But instead of accepting their offer, I gave them to understand, having thank'd them first for their Good-will, that [199] they would bring Mischief upon themselves, and be look'd upon at Court as Seditious Persons, and Disturbers of the publick Peace; fince by a detestable principle of Politicks, an inferior Person is always judg'd to be in the wrong, whatever reason he may have on his fide. Indeed I would gladly have avoided this fatal necessity of throwing up my Places, which feem'd infensibly to lead me to some great Fortune; but at last the confinement in the Bastile, made such a deep impression upon my Mind, after I had feriously reflected upon the troublesom Circumstances of my Affairs, that I made no scruple to embark in a little Veffel, which was the only one, and the last that was to go to France. The Proposal I made to the Captain of prefenting him with a 1000 Crowns, was fo well receiv'd, that he engag'd to land me upon the Coast of Portugal for that Sum, upon condition that I should keep the Secret. The best of the matter was, that my Enemy had used the precaution of writing to the Governors of Belle Isle, of the Isle of Re, and of Rochelle, to seize me as soon as I should land.1 He reckon'd, and not without reason indeed, that this Vessel would put into one of these three Ports: But three hundred Pistoles, dexteroufly convey'd to the hands of some People that are not much

¹ Three well-known harbors on the west coast of France. Belle Isle lies off from Britanny opposite the bay of Quiberon; Isle de Ré is over against the harbor of La Rochelle in the Bay of Biscay. — ED.

accustom'd to finger Gold, have a wonderful effect; for that very Sum, which indeed I was loth to part with, sav'd me my Liberty, and perhaps my Life.

Pursuant to this Resolution, I imbarqu'd the 14th of the last Month, notwithstanding the risque that one runs by failing in the Winter time, through fuch a Sea as lies between Newfound-Land and France. 'Tis needless to inform you, that I left at Placentia a great deal of Houshold Furniture, which I could neither fell nor carry off. 'Twill be more edifying for you to hear the Journal of our Voyage. We incounter'd three terrible Storms in our Passage, [200] without any damage; and in the last of these, which lasted three days, the Wind at North-West, we run a hundred and fifty Leagues without any Sail. This last Storm was so violent, that the Seamen imbrac'd, and bid an eternal adieu to one another; for every Minute they expected to be funk without relief. As this Storm alarm'd us, fo the contrary Winds from the East and North-East, that fprung upon us a hundred Leagues to the Westward of Cape Finisterre, occasion'd an equal dread; for we were oblig'd to traverse the Sea for three or four and twenty days, after which we descry'd the Cape by vertue of our frequent tackings, and by a strange accident, were attack'd by a Flushing Privateer, which could not board us, because the Sea roll'd so high, but contented her felf with firing upon us, and that with fo little effect, that we did not lose one Man. Our Masts and Rigging indeed was fo dammag'd, that after we were parted from the Privateer, by the help of the Night and a great Fog, we could

fcarce make use of our Sails. However, we refitted with all possible diligence, and the Captain of the Ship having then a fair pretence to lust out of the direct course stood to the South-East in the Night-time. This seign'd course did not secure us from the Privateer, which might happen to steer the same course; so that in the Night-time we put our selves in a readiness to renew the sight in the Day-time. In effect, he did not pursue us, as we apprehended: But about Noon we escap'd yet more narrowly, for we were pursu'd by a Sallyman' in sight of the Coast for sour hours, and were within a hairs breadth of being taken, before we got under the Canon of the Fort of this City. Had we been catch'd, the Governour of Placentia would have had some ground for the joyful Exclamation, Incidit in Scillam, &c. But thank God we were only frighted.

[201] As foon as we came to an Anchor, I paid down my 1000 Crowns to the Captain, who has reason to look upon this Action, as one of the best he ever did in his Life-time. The Long-boat was no sooner in the Water, than I went ashoar with all my Baggage; and as soon as I came into this City, I procur'd Ammunition and Provisions for the Ship with that Expedition, that the Captain weigh'd Anchor the very next day, and so continu'd his course to France.

As for the Memoirs of the Country of Canada, which you have so often desir'd, I have address'd 'em to the Rochel Merchant, who convey'd your Letters to me all the while I was in

A Salleeman was a Moorish pirate ship, so called from the port of Sallee on the coast of Morocco. — ED.

Canada. To these I have tack'd a small Catalogue of the most necessary words of the Algonkin Language; which, as I have often told you, is the finest and the most universal Language in that Continent. If your Nephew continues his design of undertaking a Voyage to that Country, I would advise him to learn these words in the time of his Passage, that so he may be able to stay sive or six Months with the Algonkins, and understand what they say. I have likewise sent you an explication of the Sea-Terms, made use of in my Letters. The making of this little Table, was a diversion to me in my Voyage; for in perusing my Letters, I drew out some remarks which I design to impart to you, if I find that the insuing Memoirs give you satisfaction.

You will readily guess, that from the year 1683, to this very day, I have renounc'd all manner of ties to my Country. The curious Adventures that I have related to you in Writing fince that time, will undoubtedly afford an agreeable diversion to your Friends; provided they are not of the number of those unsufferable Devotees, who would rather be crucisi'd, than see an Ecclesiastick expos'd. Pray be so kind as to write to me to Lisbon, and inform [202] me of what you hear, in reference to my concern. You have such good Correspondents at Paris, that you cannot miss of knowing how things go. I doubt not but my Adversary feeds himself with the hopes, that his usual Presents would procure the apprehending of me in France, where he thinks I would be the fool to land: But now to be sure he'll fret his Heart out, for that he cannot gall

me to his Wishes. However, 'tis as much his interest to sollicit my Death, (pursuant to his unjust Charge against me) as 'tis my Glory to procure him a long Life. Upon this foot, Sir, the longer he lives, the more revenge I shall have; and consequently I shall have an opportunity of an easie solace for the loss of my Places, and the Disgrace I have met with from the King. I am,

SIR,

Yours, &c.

[203] MEMOIRS

OF

North-America;

Containing a Geographical Description of that vast Continent; the Customs and Commerce, of the Inhabitants, &c.

SIR,

In my former Letters, I presented you with a view of the English and French Colonies, the Commerce of Canada, the Navigation upon the Rivers and Lakes of that Country, the course of sailing from Europe to North-America, the several Attempts made by the English to master the French Colonies, the Incursions of the French upon New-England, and upon the Iroquese Country: In a word, Sir, I have reveal'd a great many things, that for reasons of State or Politicks, have been hitherto conceal'd; insomuch, that if you were capable of making me a Sacrifice to your Resentment, 'tis now in your power to ruine me at Court, by producing my Letters.

All that I writ in the foregoing Letters, and the whole fubstance of the Memoirs I now send you, is truth as plain as the Sun-shine. I flatter no Man, and I spare no body. I scorn to be partial; I bestow due praise upon those who are in no

capacity to ferve [204] me, and I cenfure the Conduct of others, that are capable of doing me an injury by indirect Methods. I am not influenc'd by that principle of Interest and Party-making, that is the rule of some folks words. I facrifice all to the love of Truth, and write with no other view, than to give you a just Representation of things as they are. 'Tis beneath me to mince or alter the matter of fact, contain'd either in the Letters I fent you some ten or twelve years agoe, or in these Memoirs. In the course of my Voyages and Travels, I took care to keep particular Journals of every thing; but a minute relation of all Particulars, would be irkfom to you, befides, that the trouble of taking a copy of the Tournals, before I have an opportunity of shewing you the Original, would require more time than I can well spare. In these Memoirs you'll find as much as will serve to form a perfect Idea of the vast Continent of North-America. In the course of our Correspondence from the year 1683, to this time, I fent you five and twenty Letters, of all which I have kept a double very carefully. My only view in writing of these Letters, was to inform you of the most essential things; for I was unwilling to perplex and confound your Thoughts, with an infinity of uncommon things, that have happen'd in that Country. If you'll confult my Maps, as you read the abovemention'd Letters, you'll find a just Representation of all the places I have spoke of. These Maps are very particular, and I dare affure you, they are the correctest yet extant. My Voyage upon the Long River, gave me an opportunity of making that little Map, which I fent you from Mishlimakinac in a bare Description of that River, and the River of the Missouris: But it requir'd more time than I could spare, to make it more compleat, by a knowledge of the adjacent Countries, which have [205] hitherto been unknown to all the World, as well as that great River, and which I would never have visited, if I had not been fully instructed in every thing that related to it, and convoy'd by a good Guard. I have plac'd the Map of Canada at the front of these Memoirs, and desire that savour of you, that you would not shew it to any body under my Name. To the latter part I have subjoyn'd an Explication of the Marine, and other difficult Terms, made use of in my Letters, as well as in these Memoirs; which you'll please to consult, when you meet with a word that you do not understand.

A short Description of Canada.

You'll think, Sir, that I advance a Paradox, when I acquaint you that New-France, commonly call'd Canada, comprehends a greater extent of Ground, than the half of Europe: But pray mind what proof I have for that Affertion. You know that Europe extends South and North, from the 35 to the 72 degree of Latitude, or if you will, from Cadiz to the North Cape on the confines of Lapland; and that it's Longitude reaches from the 9th to the 94th Degree, that is, from the River Oby, to the West Cape in Tslandia. But at the same time, if we take the greatest breadth of Europe, from East to West, from the imaginary Canal, (for Instance) between the Tanais and the Valga,

to Dinglebay in Ireland, it makes but 66 Degrees of Longitude, which contain more Leagues than the Degrees allotted to it towards the Polar Circle, though these are more numerous, by reason that the degrees of Longitude are unequal: And since we are wont to measure Provinces, Islands, and Kingdoms by the space of Ground, I am of the Opinion, that we ought to make use of the same Standard, with respect to the sour parts of the World. The Geographers who parcel [206] out the Earth in their Closets, according to their fancy; these Gentlemen, I say, might have been aware of this advance, if they had been more careful. But, to come to Canada;

All the World knows, that Canada reaches from the 39th to the 65th Deg. of Latitude, that is, from the South fide of the Lake Erriè, to the North fide of Hudson's Bay; and from the 284th, to the 336th Degree of Longitude, viz. from the River Missipi, to Cape Rase in the Island of New-Foundland. I affirm therefore, that Europe has but 11 Degrees of Latitude, and 33 of Longitude, more than Canada, in which I comprehend the Island of New-Foundland, Acadia, and all the other Countries that lye to the Northward of the River of St. Laurence, which is the pretended great boundary that severs the French Colonies from the English. Were I to reckon in all the Countries that lye to the North-West of Canada, I should

¹The claim for Canadian limits as far south as 39° of latitude would extend them nearly to the Ohio River. Longitude was reckoned at this time from west to east entirely around the globe, the prime meridian in most common use being that of the Canary Islands, supposed to be the "Fortunate Isles" of Ptolemy. The longitude of the Mississippi, therefore, at its eastern projection would be about 284°; that of Cape Race was usually estimated at about 330°.—ED.

find it larger than Europe: But I confine my felf to what is discover'd, known and own'd; I mean, to the Countries in which the French trade with the Natives for Beavers, and in which they have Forts, Magazines, Missionaries, and small Settlements.

'Tis above a Century and a half fince Canada was difcover'd. John Verasan was the first Discoverer, though he got nothing by it, for the Savages eat him up. James Cartier was the next that went thither, but after sailing with his Ship above Quebec, he return'd to France with a forry opinion of the Country. At last better Sailors were imploy'd in the Discovery, and trac'd the River of St. Laurence more narrowly: And about the beginning of the last Century, a Colony was sent thither from Rouan, which setled there after a great deal of opposition from the Natives. At this day the Colony is so

¹Giovanni da Verrazzano was a Florentine navigator, who, sailing under the French flag, explored the coast of North America (1524) from Carolina to Newfoundland. The authenticity of his narrative has been doubted, and for a long time there was a critical controversy concerning his *Relation*; but its genuineness is now generally accepted by historians. See *Old South Leaflets*, No. 17, and authorities therein cited; also Harrisse, *Discovery of North America* (London and Paris, 1892), pp. 218-228. One of his earliest biographers relates his death upon a later voyage at the hands of the Indians. — Ed.

² For an account of Cartier's explorations, and the recent investigations concerning them, see Pope, *Jacques Cartier* (Ottawa, 1889); Dionne, *Jacques Cartier* (Quebec, 1889). A version of his *Voyages* was published by Stevens (Montreal, 1890). Cartier made three (possibly four) voyages to North America (1534–42), discovered and explored the St. Lawrence as far as Lachine rapids, and made full reports of his adventures. His accounts are far from being as discouraging as Lahontan represents.—Ed.

³ Lahontan here refers to the first permanent settlement of New France, made by Champlain upon the site of Quebec (1608). The colony was fostered by a company of Rouen merchants—see Biggar, Early Trading Companies of New France (Toronto, 1901). The opposition of the aborigines is exaggerated by our author.—Ed.

populous, that 'tis computed to contain 180000 Souls.¹ I have already given you some account of that Country in [207] my Letters, and therefore shall now only point to the most noted places, and take notice of what may gratise your curiosity beyond what you have yet heard.

We are at a loss to find the Head of the River of St. Laurence, for tho' we have traced it seven or eight hundred Leagues up, yet we could never reach its fource; the remotest place that the Coureurs de Bois go to, being the Lake Lenemipigon, which difimbogues into the Upper Lake, as the Upper Lake do's into the Lake of Hurons, the Lake of Hurons into that of Erriè alias Conti, and that of Erriè, into the Lake of Frontenac,2 which forms this last great River, that runs for twenty Leagues with a pretty gentle Stream, and fweeps thro' thirty more with a very rapid Current, till it reaches the City of Monreal; from whence it continues its course with some moderation to the City of Quebec; and after that spreads out, and inlarges it felf by degrees to its Mouth, which lies a hundred Leagues further. If we may credit the North-Country Savages, this River takes its rife from the great Lake of the Assimpouals, which they give out to be larger than any of the Lakes I mention'd but now, being fituated at the

¹ This should be 18,000. Ferland, Cours d'Histoire du Canada (Quebec, 1865), ii, p. 390, gives the exact population in 1713 as 18,440, taken from the archives of the diocese of Quebec. — ED.

² Lake Lenemipigon was the present Nipigon, north of Lake Superior (Upper Lake). For the first exploration of this region see p. 136, note 1, ante; also Thwaites, Early Western Travels (Cleveland, 1904), ii, p. 87, note 45. Lake Ontario was frequently called "Frontenac" by the French.—ED.

distance of sifty or sixty Leagues from the Lake of Lenemipigon. The River of St. Laurence is 20 or 22 Leagues broad at its Mouth, in the middle of which there's an Island call'd Anticossi, which is twenty Leagues long. This Island belongs to the Sieur foliet a Canadan, who has built a little fortify'd Magazine upon it, to guard his Goods and his Family from the Incursions of the Eskimaux, of whom more anon. He deals with the other Savage Nations, namely, the Montagnois, and the Papipanachois in Arms and Ammunition, by way of exchange for the Skins of Sea-Wolves or Sea-Calves, and some other Furs.²

Over against this Island, to the Southward of it, we find the Isle call'd L'Isle Percèe, which is a great Rock with a passage bor'd through it, in which [208] the Sloops can only pass.³ In time of Peace the Biscayans of France, and the Normans, us'd to fish for Cod at this place: For here that Fish are very plentiful, and at the same time larger, and more proper for drying than those of New-Foundland. But there are two great Inconveniencies that attend the fishing

¹ The Assinipouals were the present Assiniboin Indians, a large Siouan tribe of the Northwest region. The lake here referred to was Winnipeg.—Ed.

² For Jolliet and the seignoiry of Anticosti, see pp. 243, 244, note 2, ante. The Indians mentioned are noticed on p. 261, note 2.—ED.

³ Isle Percé (now called Percé Rock) is a remarkable cliff of primitive rock separated from the mainland of Gaspé by the action of the waves and ice, which have also worn through it a great arch from which the islet takes its name. The village of Percé, near by, is one of the oldest and most interesting fishing stations on the continent. For an excellent and well-illustrated description, see Clarke, "Percé: a brief sketch of its geology," in *Report* of New York State Paleontologist, 1903.—ED.

upon this Island; one is, that the Ships ride in great danger, unless they have good Anchors and strong Cables; another Inconvenience is, that this place affords neither Gravel nor Flint-stones to stretch out the Fish upon before the Sun, and that the Fishermen are forc'd to make use of a sort of Hurdles.

There are other Fishing-places besides this, which lie some Leagues higher up upon the same side of the River. Such is that call'd Gaspè, where the Ships Crew sometimes trade in Skins with the Gaspesians, to the prejudice of the Proprietors of this River. The other places for Cod-sish lie toward Monts notre dame, in the little Bays or Rivers that empty themselves into the River of St. Laurence.

On the other fide of the River, there lies the wide extended Country of Labrador, or of the Eskimaux, who are such a wild barbarous People, that no means whatsoever, have hitherto been able to civilise 'em. One would think that good old Homer had this People in his view, when he speaks of the Cyclopes; for the Character of the one, suits the other admirably well, as it appears from these four Verses, in the ninth

¹ Gaspé is an Indian term signifying ''that which is separated,'' and originally applied only to Cape Forillon, a lonely detached rock at the extremity of the peninsula. It is now extended to the entire broad peninsula between the St. Lawrence and the Bay of Chaleurs, the coast of which is dotted with French-Canadian fishing villages. Monts Notre Dame was the early name for the Chicchack (Shickshock) range, which traverses the peninsula and forms the watershed. The interior of Gaspé is still a forested wilderness, and the home of big game. At several points wealthy Americans have of recent years bought large tracts for game preserves; on the other hand, the lumber industry, also largely capitalized by Americans, is rapidly making inroads into the forest.—ED.

Book of his Odyssea, which are so pretty, that I cannot forbear inserting them in this place.

Τοΐσιν δ' έτ' αλοραί βεληφόροι έτε θέμιδες. Αλλ' διλ' ύψηλων δρέων νάοισι κάηνα "Εν σπέωι γλαφυροΐσι θεμις έναι δε έκας ος Παίδων 'ηδ' αλόχων' έδ' άλλήλων άλέχοιπ,

[209] That is; this People do not perplex themselves with voluminous Laws, and vexatious Suits; they delight only in the tops of Mountains, and deep Caves, and every one confines his care to the management of his own Family, without troubling his Head about his Neighbour. The Danes were the first discoverers of this Country, which is full of Ports, Havens, and Bays, that the Quebec Barques refort to in the Summer, in order to truck with the Savages for the Skins of Sea-Calves.1 The Commerce I speak of, is carried on after this manner. As foon as the Quebec Barques come to an Anchor, these Devils come on board of them in their little Canows made of the Skins of Sea-Calves, in the form of a Weavers Shuttle, with a hole in the middle of it, refembling that of a Purse, in which they stow themselves with Ropes, fitting squat upon their Brech. Being set in this fashion they row with little Slices, fometimes to the Right, and fometimes to the Left, without bending their Body for fear of Over-

¹ It is not probable that Lahontan here refers to the early discovery of this country by the Norsemen. Gomara, in *Histoire Generalle des Indes Occidentalis et Terres neuves*, translated into French and published in 1569, declares that the Bretons and Danes made the first voyages to Baccaleos—a term used for both the Newfoundland and Labrador coasts. Lahontan is probably following this authority, or a similar one, for his historical remarks; the description of the trading is evidently the report of an eye witness.—ED.

fetting. As foon as they are near the Barque, they hold up their Skins upon the end of the Oar, and at the same time make a demand of fo many Knives, Powder, Ball, Fusees, Axes, Kettles, &c. In fine, every one shews what he has, and mentions what he expects in exchange: And fo when the Bargain is concluded, they deliver and receive their Goods upon the end of a Stick. As these pitiful Fellows use the precaution of not going on board of our Boats, fo we take care not to fuffer too great a number of Canows to furround us; for they have carry'd off oftner than once, some of our small Vessels, at a time when the Seamen were busied in hauling in the Skins, and delivering out the other Goods. Here, we are oblig'd to be very vigilant in the Night-time, for they know how to make great Sloops, that will hold thirty or forty Men, and run as fast as the Wind: And 'tis for this [210] reason that the Malouins, who fish for Cod at Petit Nord, and the Spaniards who follow the same Fishery at Portochoua, are oblig'd to fit out long Barques to scour the Coast and pursue 'em; for almost every year they surprise some of the Crew on shoar, and cut their Throats, and fometimes they carry off the Veffel. We are affur'd, that their number of Warriours, or Men that bear Arms, amounts to thirty thousand; but they are such cowardly fellows, that five hundred Cliffino's from Hudfons

¹ French fishers from St. Malo and other Breton towns were among the earliest explorers of the Newfoundland coast. They termed all of the great upper peninsula of the island, from White Bay northward, Petit Nord, and it was their favorite fishing ground. The Spanish Basque fishermen frequented the northwest coast, and their port was Portachua, now called Old Port au Choix.—Ep.

Bay, used to defeat five or fix thousand of them. They are possess'd of a very large Country, extending from over against the Isles of Mingan to Hudsons Streight. They cross over to the Island of Newsound-Land every day, at the Streight of Belle Isle, which is not above seven Leagues over; but they never came so far as Placentia, for fear of meeting with other Savages there.

Hudson's Bay adjoyns to this Terra of Labrador, and extends from the 52d Degree and thirty Minutes to the 63 of Latitude. The Original of its name was this. Captain Henry Hudson, an English Man by Birth, obtain'd a Ship from the Dutch, in order to trace a passage to China through an imaginary Streight to the Northward of North-America. He had first form'd a design of going by the way of Nova Zembla; but upon seeing the Memoirs of a Danish Pilot, who was a friend of his, he drop'd that thought. This Pilot, namely, Frederick Anschild, had set out from Norway or Islandia, some years before, with a design to find out a Passage to Japan by Davis's Streight, which is the Chimerical Streight I spoke of.

¹ The Cristinaux (Killistinoe, Clistino) Indians are a large branch of the Algonquian family, that roam the Hudson Bay country and far to the west. They are now known as the Cree, their present number being reckoned at twelve thousand. For further details of this tribe see Henry, *Travels and Adventures* (Bain, ed., Boston, 1901), p. 246.—ED.

² The standard authority for the voyages of Hudson is Asher, *Henry Hudson the Navigator* (London, 1860), printed for the Hakluyt Society, vol. xxvii. The editor in his introduction says that the story of the Danish pilot Anschild (Anskoeld) is a myth, growing out of the expedition of a Pole, Johannes Kolnus, whose voyage (1476) was cited by the geographers of the sixteenth century in distorted terms. See also Read, *Historical Inquiry concerning Henry Hudson* (Albany, 1866); De Costa, Sailing Directions of Henry Hudson (Albany, 1869).—ED.

The first Land he descry'd was Savage Bay, seated on the North fide of the Terra of Labrador; then sweeping along the Coast, he enter'd a Streight, which about twenty or thirty years afterwards, was christen'd Hudson's Streight. After that, fleering to the Westward, he came upon some [211] Coast that run North and South; upon which he flood to the North, flattering himself with the hopes of finding an open passage to cross the Sea of Jesso; but after failing to the Latitude of the Polar Circle, and running the rifque of perishing in the Ice, I do not know how often, without meeting with any passage or open Sea, he took up a resolution of turning back; but the Season was then so far advanc'd, and the Ice so cover'd up the furface of the Water, that he was forc'd to put in to Hudson's Bay, and winter there in a Harbour, where several Savages furnish'd his Crew with Provisions and excellent Skins. As foon as the Sea was open, he return'd to Denmark. Now, Captain Hudson being afterwards acquainted with this Dane, undertook upon his Journals to attempt a passage to Japan through the Streight of Davis; but the Enterprise fail'd, as well as that of one Button, and some others.1 However, Hudson put in to the Bay that now goes

¹From 1576 to 1632 there were sixteen English voyages of exploration for a Northwest Passage. That of John Davis, whose name is commemorated in Davis Strait, occurred in 1585. The same navigator made two later voyages to Arctic regions, and was finally murdered by Japanese pirates in the East Indies (1606). See Markham, "Voyages and Works of John Davis, Navigator" (London, 1880), Publications of Hakluyt Society, No. 59. Sir Thomas Button followed on the track of Henry Hudson, and explored the great bay bearing the latter's name (1612-13); he was knighted for his services. See Christy, Voyages of Captain Luke Foxe and Captain Thomas James (London, 1894), Hakluyt Society, No. 88.—ED.

by his name, where he receiv'd a great quantity of Skins from the Savages; after that, he discover'd New Holland, which is now call'd New-York,1 and some other Countries retaining to New-England: upon the whole, 'tis not fair to call this Streight and this Bay, by the name of Hudson; in regard that the abovemention'd Dane, Frederick Anschild, was the first discoverer of them; he being the first European that descry'd the Countries of North-America, and chalk'd out the way to the others. Upon this Hudson's Journals, the English made feveral attempts to fettle a Commerce with the Americans. The great quantity of Beaver-Skins and other Furs that he purchas'd of the Savages while he Winter'd in the Bay, put the notion into the heads of some English Merchants, who thereupon form'd a Company for the carrying on of this New Commerce. With this view, they fitted out some Ships under the command of Captain Nelson, who lost some of 'em in the Ice not far from the [212] Streight, having escap'd narrowly himself. However, he enter'd the Bay, and plac'd himself at the Mouth of a great River, which rifes towards the Lake of the Asimpouals, and falls into the Bay at a place where he built a Redoubt, and mounted some Cannon upon it.2 In the space

¹ Hudson did not discover the great bay of that name until his fourth voyage (1610-11), whence he never returned. His exploration of New Holland (preferably New Netherlands) occurred upon his third voyage (1609).—ED.

² This voyage of Nelson is hypothetical, apparently invented to account for the name Nelson River. The wintering place at its mouth was named Port Nelson by Button, in honor of his sailing master, who died and was buried there; thence the name extended to the river. In the confusion of Lahontan's account, it is uncertain whether he refers to the organization of the Hudson's Bay Company (1670), or to the

of three or four years after, the *English* made some other little Forts near that River, which prov'd a considerable baulk to the Commerce of the *French*, who found that the Savages who us'd to deal with 'em in Furs on the North side of the upper Lake, were not then to be seen.

It came to pass in process of time, but how I cannot tell, that one Ratisson, and one Grozelier, met in that great Lake some Clistino's, who promis'd to conduct 'em to the bottom of the Bay, where the English had not yet penetrated. In effect, the Clistino's were as good as their word; for they shew'd 'em the place they spoke of, besides several other Rivers upon which there was a fair prospect of making such Settlements, as would carry on a great trade in Skins with several Savage Nations. These two Frenchmen return'd to the Upper Lake, the same way that they went, and from thence made the best of their way to Quebec, where they offer'd to the chief Merchants of the place, to carry Ships to Hudson's Bay; but their

incorporation of "The Company of the Merchants of London, Discoverers of the North-West Passage," which latter received its charter in 1612 (Hakluyt Society, No. 89, pp. 642-664).—Ed.

¹ Pierre Esprit Radisson and Médard Chouart des Groseilliers were among the most interesting and daring adventurers of the early years of New France. It is not beyond probability that Lahontan had known them either in Canada or at the English court. Their alleged overland visit to Hudson Bay, on what is known as their "fourth voyage," is open to doubt. For the evidence see Campbell, "Radisson and Groseillers," in Parkman Club Papers (Milwaukee, 1896); Wis. Hist. Soc. Proceedings, 1895, pp. 88–116; Bryce, The Remarkable History of Hudson's Bay Company (Toronto, 1900), pp. 4–7. The latter author (pp. 39–46) has unearthed some new evidence concerning Radisson's later life and death in England (1710). Radisson's Voyages (Boston, 1885) are published by the Prince Society, No. 16; see also Wis. Hist. Colls., xi, pp. 64–96; Dionne, "Chouart et Radisson," in Can. Roy. Soc. Proceedings, 1893, 1894.—ED.

Project was rejected. In fine, having met with this repulse, they went to France, in hopes of a more favourable hearing at Court: But after the presenting of Memorial upon Memorial. and spending a great deal of Money, they were treated as whimfical Fellows. Upon that occasion the King of England's Ambaffadour did not lose the opportunity of perswading them to go to London, where they met with fuch a favourable Reception, that they got feveral Ships, which they carry'd to the Bay, not without difficulty, and built feveral Forts in different places, [213] that did great fervice in promoting the Commerce.1 Then the Court of France repented, though too late. that they did not give ear to their Memorials: and finding no other remedy, refolv'd to diflodge the English at any rate. In effect, they attack'd 'em vigorously by Sea and Land, and disposses'd 'em of all their Forts, excepting Fort Nelson, where they could not expect fuch an easie Conquest.2 Some years after, the English resolv'd to use their utmost efforts to retake these Posts; and their resolution was crown'd with Success. for they dislodg'd the French in their turn, and at this day the

¹The first permanent trading fort (or factory) in Hudson Bay was that erected by Groseilliers upon Rupert River in the autumn of 1668, and christened Fort Charles in honor of the king. The success of this trading venture led to the chartering (1670) of the Hudson's Bay Company.—ED.

² Radisson organized an expedition in the French interest in 1682, set out for the bay, captured a ship and the English governor, and built Fort Bourbon not far from Fort Nelson. Upon his return (1684), when France was on the point of dispatching another squadron under his guidance, he deserted to the English, returned to Fort Bourbon, and retook it and its furs in the interest of the Company. The authorities of New France resolved on retribution, and an overland expedition (1685–87), headed by De Troyes and d'Iberville captured all the forts except that upon Nelson River. See p. 217, note 3, ante. — Ed.

French are making preparations to repay 'em in their own Coin.1

That Country is so cold for seven or eight Months of the year, that the Sea freezes ten Foot deep, the Trees and the very Stones split, the Snow is ten or twelve Foot deep upon the Ground, for above six Months of the year, and during that season, no body can stir out of Doors, without running the risque of having their Nose, Ears and Feet mortised by the Cold. The passage from Europe to that Country is so difficult and dangerous, by reason of the Ice and the Currents, that one must be reduc'd to the last degree of misery, or be blind to a soolish heighth, that undertakes such a wretched Voyage.

'Tis now time to pass from Hudson's Bay, to the Superior or Upper Lake. 'Tis easier to make this Voyage upon Paper, than to go actually through it; for you must sail almost a hundred Leagues up the River of Machakandibi, which is so rapid and full of Cataracts, that a light Canow work'd by six Watermen, shall not sail 'em under thirty or thirty sive days. At the head of this River we meet with a little Lake of the same name, from whence we are oblig'd to a Land-carriage of seven Leagues, to get at the River of Michipikoton, which we run down in ten or twelve days, though at the same [214] time we

¹ After the first Canadian punitive expedition (see preceding note), each nation made frequent armed attempts to dislodge the other from the lucrative trading posts of Hudson Bay. See the brief summary in Bryce, Hudson's Bay Company, pp. 47-55. Lahontan probably refers to the preparations being made for d'Iberville's brilliant expedition of 1697. The French were not finally expelled from the forts on the lower, or James, Bay until after the treaty of Utrecht (1713).—ED.

have feveral Land-carriages upon it: For going down this River we pass several Cataracts, where we are oblig'd either to carry our Canows by Land, or to drag 'em back again.1 Thus we arrive at the Upper Lake, which is reckon'd to be five hundred Leagues in Circumference, including the windings of the Creeks, and little Gulfs. This little fresh-water Sea is calm enough from the beginning of May, to the end of The South fide is the fafest for the Canows, by September. reason of the many Bays, and little Rivers, where one may put in in case of a Storm. There is no settled Savage Nation upon the brinks of the Lake, that I know of. 'Tis true indeed, that in Summer feveral Northern Nations come to Hunt and Fish in these parts, and bring with 'em the Beaver-Skins they have got in the Winter, in order to truck with the Coureurs de Bois, who do not fail to meet 'em there every year. The places where the Interview happens, are Bagouasch, Lemipisaki, and Chagouamigon.2 'Tis fome years fince Mr. Dulbut built

¹ Probably Lahontan had conversed at Mackinac with natives or coureurs des bois who described the journey from Hudson Bay to Lake Superior. The "River of Machakandibi" is likely the present Moose River, whence the portage to the Michipiciton is not long.—Ed.

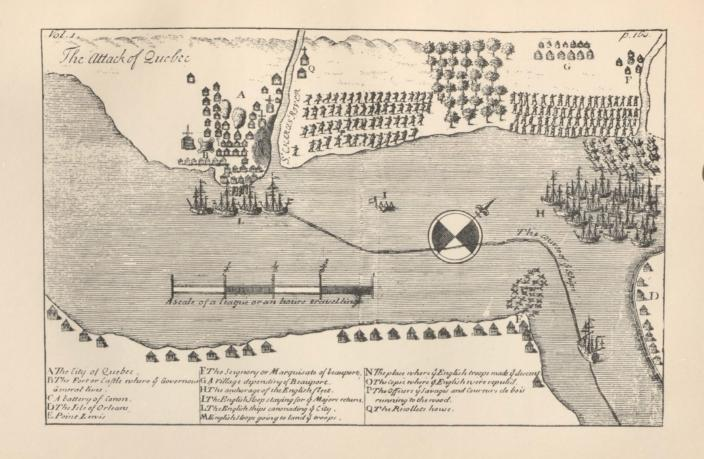
² It is probable that Lahontan had his information concerning Lake Superior from Duluth (see p. 73, note 1, ante), who roamed this region for a dozen years. Bagouasch is a river on the north side of the lake, east of Nipigon, where, according to an inscription upon a map of 1756, Duluth had had a fort. Neill, Minn. Hist. Colls., v, p. 417, identifies (but without giving reasons) Lemipisaki with Nipigon; but there is a greater probability that it was Nemitsakouat, at Bois Brulé River, which empties into Lake Superior to the west of Chequamegon Bay; Duluth had a rendezvous with the Indians, on the Bois Brulé. See Wis. Hist. Colls., xvi, p. 108. Chequamegon was a well-known post on the present bay of that name, where a fort was first built by Radisson and Groseilliers. See Thwaites, "Story of Chequamegon," in How George Rogers Clark Won the Northwest, etc. (Chicago, 1903).—ED.


a Fort of Pales or Stakes upon this Lake, where he had large Magazines of all forts of Goods. That Fort was call'd Camanistigoyan, and did considerable Disservice to the English Settlements in Hudson's Bay; by reason that it sav'd several Nations the trouble of transporting their Skins to that Bay. Upon that Lake we find Copper Mines, the Mettal of which is so fine and plentiful, that there is not a seventh part loss from the Oar. It has some pretty large Islands, which are replenish'd with Elks and wild Asse; but there's scarce any that goes to hunt upon 'em, by reason of the danger of crossing over. In fine, this Lake abounds with Sturgeons, Trouts, and white Fish. The Climate is unsufferably cold for fix Months of the year, and the Snow joyn'd to the Frost, commonly freezes the Water of the Lake for ten or twelve Leagues over.

[215] From the Superiour or Upper Lake, I steer to that of Hurons, to which I allot four hundred Leagues in Circumference. Now to make this Lake, you must fail down by the fall call'd Saut St. Mary, which I describ'd in my fifteenth Letter. This Lake is situated in a fine Climate, as you'll perceive from

¹Kamanistiquia (Camanistigoyan) was the site of Duluth's first western fort, erected in 1678. It was later abandoned until 1717, when the Canadian authorities sent Sieur de la Noué to restore it. This post was maintained throughout the French regime, and was the site of the famous Fort William, the North West Company's headquarters well into the nineteenth century. It was at the mouth of Three Rivers, and commanded the Grand Portage route to the interior, along what is now the boundary between Minnesota and Ontario. The locations on Lahontan's map are obviously incorrect. — ED.

² For early copper mines on the shores of Lake Superior, consult Wis. Hist. Colls., xvi, xvii. — Ed.





the Map. The North fide of it is best for the Navigation of Canows, by reason of the frequency of Isles which afford shelter in bad Weather. The South side is pleasanter, and more convenient for the Hunting of Deer, which are there very plentiful. The figure of this Lake comes near to an equilateral Triangle. Of all its Isles, that call'd Manitoualin, is the most confiderable, being above twenty Leagues long, and ten broad. In former times, the Outaquas of the Nations of Talon and Sable dwelt in it; but the dread they were under upon the account of the Iroquese, oblig'd both them and their Neighbours to retire to Missilimakinac. That part of the Continent that faces this Island, is inhabited by the Nockès and the Missitagues, in two different Villages, which are twenty Leagues diftant, the one from the other.1 Towards the East end of this Island, we fall in with the River des Francois, which I took notice of in my fixteenth Letter. 'Tis as broad as the Seine is at Paris, and runs not above forty Leagues in length from its fource in the Lake Nepicerini, to its Mouth. To the North-West of this River, there lies the Bay of Toranto, which is twenty, or five and twenty Leagues long, and fifteen broad at its Mouth. This Bay receives a River that springs from a little Lake of the same name, and forms several Cataracts that

¹ For Manitoulin Island and its inhabitants, see p. 153, note 2, ante. The Nocké (Noquets) were an Algonquian tribe that early merged with others of the same family—see Wis. Hist. Colls., xvi, pp. 117, 360; they left their name upon two bays in Upper Michigan. The Mississagua occupied the north shore of Lake Huron, and later built villages in the peninsula between Lakes Erie and Ontario. In 1901 they numbered about eight hundred, settled upon reservations in Ontario.—ED.

are equally impracticable both upon the ascent and descent.¹ Upon the side of this River you'll see a Man's Head mark'd in my Map, which signifies a large Village of the Hurons, that was destroy'd by the Iroquese. You may go from the source of this River to the [216] Lake Frontenac, by making a Landcarriage to the River of Tanaouate, that falls into that Lake.² Upon the South side of the Bay of Toronto, you see the Fort call'd Fort Suppose, which I mention'd in my 23d Letter, and about thirty Leagues to the Southward of that, you find the Country of Theonontate, which being formerly inhabited by the Hurons, was entirely depopulated by the Iroquese.³

From thence I pass directly to my Fort, without amusing you with the different Landskips I met with in the space of thirty Leagues. That Fort I have spoke so often of already, that without stopping there, I shall run directly to the Bay of Sakinac, reckoning it needless at the same time, to take any notice of the many Shelves and Rocks that lye hid under the Water for two Leagues off the Coast. This Bay is sixteen or seventeen Leagues long, and six broad at its Mouth: In the middle of which we meet with two little Islands, that are very serviceable to the Passengers; for if it were not for the con-

¹ Concerning the Bay of Toronto, see p. 273, note 1, ante. The text should read southwest, instead of northwest.—ED.

² Lake Toronto is the modern Simcoe, whence the entire region was often called Toronto; see Scadding, *Toronto of Old* (Toronto, 1893). The "River of Tanouate," which appears upon a map of 1746, is to be identified with the chain of lakes ending in Trent River, falling into Quinté Bay. Lahontan's reference may be to the present Humber River, as the Toronto portage was used upon both or either of these routes.— ED.

³ See p. 154, note 2, ante. - ED.

veniency of putting in there, they would be oblig'd for the most part, rather to march quite round the Bay, than to run the hazard of croffing directly over in a Canow.1 The River of Sakinac falls into the bottom of the Bay. This River runs fixty Leagues in length, with a gentle Current, having only three little Cataracts that one may shoot without danger. 'Tis as broad as the Seine is at Seve Bridge. Once in two years the Outaouas and the Hurons, are wont to hunt great quantities of Beavers upon the confines of the River of Sakinac. Between the River I now speak of, and Missilimakinac, we meet with no place that is worth our regard. As for Missilimakinac it felf, I have already imparted to you all that I can fay of that Post, which is of fo great importance to our Commerce, and at the fame time fent you a draught of it. I shall therefore pursue my course to the Lake Errie, remembring that I [217] describ'd the Ilinese Lake in my sixteenth Letter.

The Lake Erriè is justly dignified with the illustrious name of Conti; for assuredly 'tis the finest Lake upon Earth. You may judge of the goodness of the Climate, from the Latitudes of the Countries that surround it. Its Circumference extends to two hundred and thirty Leagues; but it affords every where such a charming Prospect, that its Banks are deck'd with Oak-Trees, Elms, Chesnut-Trees, Walnut-Trees, Apple-Trees, Plum-Trees, and Vines which bear their fine clusters up to the very top of the Trees, upon a fort of ground that lies as smooth as one's Hand. Such Ornaments as these, are suffi-

¹ See p. 143, ante. The islands were probably those now known as the Charity group. — ED.

cient to give rife to the most agreeable Idea of a Landskip in the World. I cannot express what vast quantities of Deer and Turkeys are to be found in these Woods, and in the vast Meads that lye upon the South fide of the Lake. At the bottom of the Lake, we find wild Beeves upon the Banks of two pleafant Rivers that difembogue into it, without Cataracts or rapid Currents. It abounds with Sturgeon and white Fish; but Trouts are very scarce in it, as well as the other Fish that we take in the Lakes of Hurons and Ilinese. 'Tis clear of Shelves, Rocks, and Banks of Sand; and has fourteen or fifteen fathom Water. The Savages affure us, that 'tis never difturb'd with high Winds, but in the Months of December, January, and February, and even then but feldom, which indeed I am very apt to believe, for we had but very few Storms, when I winter'd in my Fort in 1688, though the Fort lay open to the Lake of Hurons. The Banks of this Lake are commonly frequented by none but Warriours, whether the Iroquefe, the Ilinese, the Oumamis, &c. and 'tis very dangerous to stop there. By this means it comes to pass, that the Stags, Roe-Bucks and Turkeys, run in great Bodies up and down the shoar, all round the Lake. In former times the Errieronons, [218] and the Andastogueronons, liv'd upon the Confines of this Lake, but they were extirpated by the Iroquese, as well as the other Nations mark'd in the Map.1

¹The identity of the Erie nation is much in doubt—see Jesuit Relations, xxi, pp. 313-315; but their habitat was originally south of Lake Erie, named for them. Andastes was a generic term by which the French designated a congeries of tribes in Pennsylvania, among whom were those known to the Dutch as Minquas, and to the

Upon the North fide of the Lake we defery a point of Land, that shoots fifteen Leagues into the Main¹; and about thirty Leagues beyond that to the Eastward, we meet with a small River that takes its rise near the Bay of Ganaraske, in the Lake of Frontenac; and would afford a short passage from the one Lake to the other, if 'twere not incumber'd with Cataracts.² From thence to the Streight or Mouth of the Lake, you have thirty Leagues; the Streight being a League over, and fourteen Leagues long. Upon this Streight you see Fort Suppose mark'd in the Map, which is one of the Forts that I mention'd in my 23d Letter. From that imaginary Fort to the River of Condè, we have twenty Leagues.

The River of Condè runs fixty Leagues in length without Cataracts, if we may credit the Savages, who affur'd me, that one may go from its fource to another River that falls into the Sea, without any other Land-carriage than one of a League in length, between the [one] River and the other.³ I faw only the Mouth of the first River, where our Outaouas tried their Limbs, as I told you in my fifteenth Letter. The Islands that you see mark'd in the Map at the bottom of the Lake Errie,

English as Susquehannocks, or Conestogas. All these tribes were of Huron-Iroquois stock, but at war with the Five Nations. The suffix *ronons* (roanu) signified people, or tribe. — ED.

¹ For Long Point, Lake Erie, see p. 138, ante. — ED.

² The bay which Lahontan calls "Ganaraské," is usually designated upon maps of the period as Ganadoké, and is the present Hamilton Bay, or rather all the western end of Lake Ontario. It seems likely that the river must be the present Grand, which, as Lahontan indicates, was too rugged for a trade route.—ED.

³ For the River of Condé, see p. 155, note 1, ante. Lahontan has here a confused notion of the Ohio, probably taken from Indian descriptions. — ED.

are replenish'd with Roe-Bucks, and with Fruit-Trees, which nature has generously provided, in order to entertain the Turkeys, Feasants and Deer with their Fruit. In fine, if there were a clear and free passage for Vessels, from Quebec to this Lake, it might be made the finest, the richest, and the most fertile Kingdom in the World: For over and above all the beauties I have mention'd, there are excellent Silver Mines about twenty Leagues up the Country, upon a certain Hill, from whence the Savages brought [219] us great lumps, that have yielded that precious Metal with little waste.

From the Lake Erriè, I steer my course to that of Frontenac, which I could not forbear to speak of in my seventh and feventeenth Letters. This Lake (as I intimated above) is 180 Leagues in Circumference, its figure is Oval, and its depth runs between twenty and twenty five Fathom. On the South fide it receives feveral little Rivers, particularly those of the Tsonontouans, of the Onnontagues, and of the Famine1; on the North fide 'tis joyn'd by the Rivers of Ganaraske, and of Teonontatè. Its fides are deck'd with tall Trees, and the ground is indifferent even and level, for it has no steep Coasts. On the North fide we meet with feveral little Gulfs. You may go from this Lake to that of Hurons, by going up the River Tanaouate, from whence you have a Land-carriage of fix or eight Leagues to the River of Toronto, which falls into it. You may likewise have a passage from the Lake of Frontenac, to that of Errie, through the Bay of Ganaraske, by making a

¹The Genessee, Oswego, and Salmon Rivers, New York. See p. 72, note 1, ante. — Ep.

Land-carriage from thence to a little River that's full of Cataracts. The Villages of the Onnontagues, Tsonontouans, Goyogouans, and Onnoyoutes, are not far distant from the Lake of Frontenac. These Iroquese Nations are very advantageously feated. They have a pleasant and fertile Country; but they want Roe-Bucks and Turkeys, as well as Fish, of which their Rivers are altogether deflitute, infomuch that they are forc'd to fish in the Lake, and to broil or dry their Fish with a Fire, in order to keep 'em and transport 'em to their Villages. They are in like manner forc'd to range out of their own Territories, in quest of Beavers in the Winter time, either towards Ganaraske, or to the fides of the Lake of Toronto, or elfe towards the great River of the Outaouas; where 'twould be an easie matter to cut all their Throats, by pursuing the course I laid down in my [220] Letters. I have already touch'd upon the Forts of Frontenac and Niagara; as well as upon the River of St. Laurence, which here takes leave of the Lakes, and pursues a compacter course to Monreal and Quebec, where its waters mingling with those of the Sea, become fo brackish, that they are not drinkable.

It remains only to give you a Description of Acadia, and the Island of Newsound-Land, which are two Countries that differ widely from one another. The Coast of Acadia extends from Kenebeki, one of the Frontiers of New-England, to l'Isle Percèe, near the Mouth of the River of St. Laurence. This Sea-Coast runs almost three hundred Leagues in length, and

¹ For the names of the Iroquois tribes, see p. 58, ante. — ED.

has upon it two great Navigable Bays, namely, the Bay call'd Françoife, and the Bay des Chaleurs. 1 It has a great many little Rivers, the Mouths of which are deep, and clean enough for the greatest Ships. These Rivers would afford a plentiful Salmon-fishery, if there were any body to undertake it; and most of 'em as well as the Gulfs that lies before 'em, furnish fuch Cods as we take at the Isle Percee. For in the Summer time, that fort of Fish make in to the Coast in Shoals, especially about the Islands of Cape Breton, and of St. 70hn.2 'Tis true, the latter has no Harbours, and the former has none that receive any Veffel above the burthen of a Barque; but if these two Islands were peopled, the Inhabitants might fit out Sloops to manage the Fishery; and towards the latter end of August, when the Fish are cur'd and ready, the Ships might come to an Anchor near the Land, and so take 'em in. Two Gentlemen of the name of Amour of Quebec3, have a Settlement

¹ Bay Française was the early name for the Bay of Fundy, which was first adequately explored by Champlain (1604–08). The tercentenary of Champlain's landfall on the shores of the Bay of Fundy was appropriately celebrated in June, 1904: at Annapolis Royal (old Port Royal), the 21st and 22d, by the Nova Scotia Historical Society; at St. John, the 23d and 24th, by the New Brunswick Historical Society; at Isle St. Croix, at the head of Passamaquoddy Bay, the 25th, by the Maine Historical Society.

The Bay of Chaleurs was so named by Cartier, who (1534) experienced great heat therein. — ED.

² St. John (St. Jean) was the present Prince Edward's Island. Harisse has shown (Découverte de Terre-Neuve) that the former name was first (1505) applied to the northeastern portion of Cape Breton Island, and afterwards by a misconception given to the smaller island in the Gulf of St. Lawrence. Cape Breton was the name used first for the southeast extremity of the island, now known by that name, because it was the haunt of certain fishers from Brittany. Later, the term was extended to the entire island, thus succeeding the name St. John.—ED.

³ Three sons of Mathieu d'Amours, councillor of the King at Quebec, received

for Beaver-hunting upon the River of St. John; which is a very pleasant River, and adorn'd with Fields that are very fertile in Grain. 'Tis Navigable for twelve Leagues up, from its Mouth. Between the point of Acadia, and the Island [221] of Cape Breton, there is a Channel or Streight about two Leagues in breadth, which is deep enough to carry the greatest Ships in France. 'Tis call'd the pass des Canseaux, and would be much more frequented than it is, if the Merchant-men bound to Canada, would set out from France about the 15th of March; for then they might pass that way, being affur'd of a clear passage at all seasons of the year, whereas the Channel of Cape de Raye, is oftentimes cover'd with Ice in April: And by this contrivance, the Ships would arrive at Quebec in the beginning of May.

Most of the Countries of Acadia abound with Corn, Pease, Fruit, and Pulse; and have a plain distinction of the four Seasons of the year, nothwithstanding that 'tis extream cold for three Months in Winter. Several places of Acadia, afford Masts as strong as those we have from Norway; and if there were occasion, all forts of Ships might be built there: For if you'll believe the Carpenters, the Oak of that Country is

grants on St. John River in 1684, and established what was known as "seigneuries sauvages"—stations for trade, hunting, and fishing—and a kind of pre-eminence over the neighboring Indians. Two of this family, Réné and Mathieu, aided (1696) in the defense of the St. John against the English.—ED.

¹The strait of Canso (Campceaux, Canseaux) lies between Nova Scotia and Cape Breton Island. The word is undoubtedly of Indian origin, and was first applied to the point at the southeastern extremity of the mainland. On his map of 1612 Champlain called the strait "Le Passage Courant"; but by 1632 it appears as that of Campseau.—ED.

better than ours in Europe. In a word, 'tis a very fine Country; the Climate is indifferent temperate, the Air is pure and wholesom, the Waters clear and light, and there's good accommodation for Hunting, Shooting, and Fishing. The Animals that we meet with there most commonly, are Beavers, Otters, and Sea-Calves, all of 'em being very numerous. Those who love Meat are indebted to the Doctors, who perswaded the Popes to Metamorphose these terrestrial Animals into Fish; for they are allow'd to eat of 'em without scruple in the time of Lent. To be plain, the knowledge I have of that Country, makes me foresee that the English will be masters of it some time or other. I could give very plaufible reasons for the Prophecy. They have already begun to ruine the Commerce that the French had with the Savages, and in a short time, they'll compass its intire Destruction. The [222] French they will prize their Goods too high, though they are not fo good as those of the English; and yet the English sell their Commodities cheaper. 'Twere a pity that we should tamely leave to the English a Country, the Conquest of which they have attempted fo often, in confideration of our Fur-trade and Cod-fishing. 'Tis impossible to hinder 'em to possess themselves of the Settlements upon the Coast of Acadia, by reason that they lye at such a distance from one another; so that they'll certainly fucceed in fuch Enterprises, as indeed they have done already. The French Governours, they act with the same view, as many of those who are imploy'd in Posts beyond Sea. They look upon their place as a Gold Mine given 'em, in order to enrich themselves; so that the

publick Good, must always march behind private Interest. Mr. de Meneval suffer'd the English to possess themselves of Port Royal, because that place was cover'd with nothing but fingle Palissado's. But why was it not better fortified? I can tell you the reason; he thought he had time enough to fill his Pockets, before the English would attack it. This Governour succeeded to Mr. Perrot, who was broke with Disgrace, for having made it his chief business to enrich himself; and after returning to France, went back again with feveral Ships laden with Goods, in order to set up for a private Merchant in that Country. While Mr. Perrot was Governour, he fuffer'd the English to possess themselves of several advantageous Posts, without offering to stir. His chief business was to go in Barques from River to River, in order to traffick with the Savages: And after he was difgrac'd, he was not contented with a Commerce upon the Coasts of Acadia, but would needs extend it to the English Plantations; but it cost him dear, for fome Pyrates fell in with him, and after feizing his Barques, duck'd himself, upon which he died immediately.1

[223] The three principal Savage Nations that live upon the Coasts of Acadia, are the Abenakis, the Mikemak, and the Canibas.² There are some other erratick Nations, who go and

¹ For a sketch of Perrot see p. 53, note 2, ante; it is generally believed that Lahontan's strictures upon his rapacious conduct are justifiable. He was not killed by the pirates (1690), but rescued by a French privateer, being again in Acadia in 1691. See N. Y. Col. Docs., ix, p. 475.—ED.

² Abenaki was a generic term for the Algonquian Indians of Maine and New Brunswick. They were a powerful but mild people, dwelling in villages when first encountered by the French; but later losing their village habit to some extent, under the influence of the French, who induced them to revert to the hunting stage, in the

come from Acadia, to New-England, and go by the names of Mabingans, Soccokis, and Openango.¹ The first three (having fix'd Habitations) are intirely in the interests of the French; and I must say, that in time of War they gall the English Colonies with their Incursions, so much, that we ought to take care to perpetuate a good understanding between them and us. The Baron of Saint Casteins, a Gentleman of Oleron in Bearn, having liv'd among the Abenakis after the Savage way, for above twenty years, is so much respected by the Savages, that they look upon him as their Tutelar God.² He was formerly an Officer of the Carignan Regiment in Canada; and upon the breaking of that Regiment, threw himself among the Savages, whose Language he had learn'd. He married among 'em after their fashion, and prefer'd the Forrests of

interest of the all-absorbing fur-trade. The name Abenaki is said to mean "people of the East." See Vetromile, Abnakis and their History (New York, 1866); Maurault, Histoire des Abenakis (1866). They are now represented by the Penobscot and Passamaquoddy Indians in Maine, and a few at the mission village in Canada. See p. 49, note 1, ante.

The Micmac were dwellers in Nova Scotia and Cape Breton — a large confederated tribe, of whom Membertou was the chief when Port Royal was founded (1605). They were frequently called Souriquois by the French, and not only were devoted to the latter's interests, but many were converted to Christianity.

The Canibas were an Abenaki tribe settled around Naroutsouat (Norridgewock), Maine. Their name was a variant of Kennebec.—ED.

¹ See p. 90, note 1, ante. - ED.

² Jean Vincent St. Castin, of whom Lahontan gives so succinct an account, was born about 1636, and settled in the forests of Maine in 1667. After 1676 he was commandant of Pentagoët, the French fort upon the Penobscot. For many years he traded with the English, but aided his own people in King William's War (1689-97), leading his savage allies against the English settlements. Late in the century he inherited a considerable fortune in France, whither he returned about 1700. His son Anselm succeeded to his influence among the Penobscot Indians, to whom he was allied on his mother's side. See Maine Hist. Colls., vii, pp. 42-72.—ED.

Acadia to the Pyrenean Mountains, that encompass the place of his Nativity: For the first years of his abode with the Savages, he behav'd himself so, as to draw an inexpressible esteem from 'em. They made him their Great Chief or Leader, who is in a manner the Soveraign of the Nation; and by degrees he has work'd himself into such a Fortune, which any Man but he would have made fuch use of, as to draw out of that Country above two or three hundred thousand Crowns, which he has now in his Pocket in good dry Gold. But all the use he makes of it, is, to buy up Goods for Prefents to his Fellow-Savages, who upon their return from Hunting, present him with Beaver-Skins to a treble value. The Governours General of Canada keep in with him, and the Governours of New-England are afraid of him. He has several Daughters, who are, all of [224] 'em, married very handfomly to Frenchmen, and had good Dowries. He has never chang'd his Wife; by which means he mean'd to give the Savages to understand, that God do's not love inconstant Folks. 'Tis faid, that he indeavour'd to convert these poor People, but his indeavours prov'd fuccessless; so that 'tis in vain for the Jesuits to preach up the Truths of Christianity to 'em; though after all, these good Fathers are not discourag'd, nav, they think that the administring of Baptism to a dying Child, is worth ten times the pains and uneafiness of living among that People.1

¹ Lahontan here belittles the Jesuit missions, which nevertheless had a considerable success among the Acadian Indians. Druillettes began his visits to the Kennebec about 1646, and by 1680 a large number of converts had been removed to the mission

Port-Royal, the Capital or the only City of Acadia, is in effect no more than a little paultry Town, that is somewhat inlarg'd fince the War broke out in 1689. by the accession of the Inhabitants that liv'd near Boston, the Metropolitan of New-England. A great many of these People retir'd to Port-Royal, upon the apprehension that the English would pillage 'em, and carry 'em into their Country. Mr. de Meneval surrendred this place to the English, as I said before; he could not maintain such a post with the handful of Men that he had, because the Palissadoes were low, and out of order. He made a Capitulation with the Commander of the Party that made the Attack; but the English Officer broke his word to him, and us'd him both ignominiously and harshly. Port-Royal is seated in the Latitude of 44 Degrees, and 40 Minutes, upon the edge of a very fine Basin, which is a League

colony. See p. 49, note 1, ante. For a fuller account of the Acadian mission, see Jesuit Relations, i, Introduction. — ED.

¹ For a good summary of the history of Port Royal, the settlement at which was decided upon in 1604, but not actually undertaken until the following year, see Hannay, History of Acadia (St. John, N. B., 1879); Hannay, Story of Acadia (Kentville, N. S., 1904); Acadiensis (special number, June, 1904); Savary, History of the County of Annapolis (Toronto, 1897). The census of 1686 gave 885 persons in all Nova Scotia, of whom 592 were at Port Royal, exclusive of 30 soldiers. See Sulte, Les Canadiens Français (Montreal, 1882), vi, pp. 8, 9.—ED.

² The reference is here to the siege of Port Royal by Sir William Phips in May, 1690. Menneval, son of the Baron de Portneuf, had but recently succeeded Perrot as governor of Acadia. The fort was inefficiently garrisoned and provisioned, and was entirely unable to resist the demand for surrender made by the well-equipped English fleet. The charge that Phips broke the terms of capitulation, seems to be sustained. Menneval was carried captive to Boston, where after a short imprisonment he was sent to England, afterwards exchanged, and returned to Canada, where he was useful in affording information of New England conditions. — ED.

³ First called Port Royal Basin, but now Annapolis Basin. Situated on the northwest coast of Nova Scotia, and pouring its enormous tide into the Bay of Fundy

broad, and two Leagues long, having at the entry about fixteen or eighteen fathom Water on one fide, and fix or feven on the other; for you must know that the Island call'd l'Isle aux Chevres which stands in the middle, divides the Channel into two. There's excellent anchorage all over the Basin; and at the bottom of it, there's a Cape or point of Land that parts two Rivers, at which the tide rises ten or [225] twelve Foot. These Rivers are bounded by pleasant Meads, which in Spring and Autumn are cover'd with all forts of fresh Water-foul. In fine, Port-Royal is only a handful of Houses two Story high, and has but sew Inhabitants of any Note. It subsists upon the trassick of the Skins, which the Savages bring thither to truck for European Goods. In former times, the Farmer's Company had Magazins in this place, which were under the care of the Governours. I could

Along the east shore of the basin is now a continuous and prosperous farming community, chiefly the descendants of early Scotch settlers and American Loyalists, with several small towns. Digby is a considerable summer resort, chiefly for New Englanders; Annapolis Royal (1000 inhabitants) is a quiet market town. Concerning the tercentenary celebration of the landfall of the early French, see p. 324, note 1, ante. — Ep.

through the narrow Digby Gut, this strikingly-beautiful fjord appealed strongly to the French explorers — De Monts, Champlain, and Poutrincourt — who discovered it about the twenty-fourth of June, 1604. Poutrincourt obtained from De Monts a grant of the region, and determined to settle there; but the ill-fated winter of 1604–05 was actually spent by the party on Island St. Croix, at the mouth of St. Croix River, where it empties into Passamaquoddy Bay. The next year, the remnant of the company settled on Poutrincourt's grant, on the shores of Annapolis Basin. This first settlement of the French in Canada was on the mainland, in Lower Granville, opposite Goat Island (the "Isle aux Chevres" of our author), about seven miles below and on the opposite shore to the present Annapolis Royal, at the head of the basin — whither the colony removed in later years. Annapolis Basin was too far removed from the fur trade of the interior, also was subject to English attacks, for which reasons Champlain wisely decided to found Quebec (1608) as the capital of New France.

eafily mention fome of 'em, if I were not apprehensive that these Memoirs may be seen by others besides your self.

The Island of Newfound-Land, is three hundred Leagues in Circumference. It lies at the distance of fix hundred and fifty Leagues from France, and forty or fifty Leagues from the Bank of the same name. The South fide of the Island belongs to the French, who have feveral Settlements there for the fishing of Cod. The East side is inhabited by the English, who are poffess'd of several confiderable Posts, situated in certain Ports, Bays, and Havens, which they have taken care to fortifie. The West of the Island is waste, and was never yet posses'd. The Island is of a triangular Figure, and full of Mountains, and impracticable Forrests. It has some great Meadows, or rather Heaths, which are covered with a fort of Moss instead of Grass. The Soil of this Country is good for nothing, as being a mixture of Gravel, Sand and Stones; fo that the Fishery was the only motive that induc'd the French and the English to settle there. It affords great store of Game, for Water-fowl, Patridges and Hairs; but as for the Stags, 'tis almost impossible to come at 'em, by reason that the Mountains are fo high, and the Woods fo thick. In this

The area of Newfoundland, which in its extreme length from north to south is 350 miles and in its average breadth from east to west 130 miles, is 40,200 square miles. Its population in 1901 was 216,215, for the most part littoral; the interior being still a wilderness, chiefly forested, although there are several broad rocky plateaus which yield little beyond moss and low-growing shrubs. The lumbering industry is being rapidly developed, the lakes and rivers furnishing easy timber highways to mill and port; mining interests are also fast growing in importance—the present annual output of copper, pyrites, iron ore, and other products amounting to a million dollars; under recent governmental bounties, the area of cultivation has been

Island, as well as in that of Cape Breton, we find Porphyry of feveral colours; and care has been taken to send to France some pieces of it for a Pattern, which were [226] found to be very pretty, only they were hard to cut. I have seen some of 'em that were red streak'd with green, and seem'd to be extream sine; but the mischief is, it splits so when 'tis taken out of the Quarries, that it cannot be made use of, but by way of incrustation.

This Island of Cape Breton affords likewise black Marble, or a fort of Bresche with grey Veins, which is hard, and not

extended to upwards of 100,000 acres, largely along the coast, by fishermen; the fisheries, however, are, as in Lahontan's day, still the chief industry, employing in all branches of that pursuit nearly 60,000 of the inhabitants - while American, French, and a few Portuguese vessels are also engaged in the catch. The total annual value of the cod-fish catch in this region is \$10,000,000, Newfoundland's share being \$600,000; to these, may be added herring, lobsters, seal, and whale - while the interior waters abound in salmon and trout, which attract tourists from Canada, England, and the United States. The principal manufacturing establishments are in St. Johns; but factories for canning lobsters, and making seal and cod-liver oil, and guano, are numerous along the coast. The island is for the most part a plateau, creased by numerous river gorges and lake basins, and capped by a few mountains of not more than 2000 feet above sea-level, with a deeply-indented, fjord-like coast - more rugged on the west, north, and east sides than on the south. The numerous fjords are valuable to fishermen as land-locked harbors, and the population, as in Norway, clings closely to the ragged fringe of shore. For a century and a half, French fishermen have controlled the west and north coasts, from Cape Ray to Notre Dame Bay; but a recent treaty between England and France (1904) has effectively disposed of this long-pending source of discontent on the part of the English residents, and England now dominates (or will, when the stipulation is formally confirmed by both parliaments) the entire island. Newfoundland is not a part of the Dominion of Canada, preferring to remain a separate colony of the British Empire. Reid's Transinsular Railroad (narrow gauge), built in 1893-98, now runs from Port-au-Basques to St. Johns, but thus far has had but slight effect in developing the island, for the cheaper water carriage is still quite generally preferred. Labrador is owned by Newfoundland, and many of the tourists who now flock to the island for fishing and hunting, take pleasure trips on Newfoundland steamers as far north as Nain. - ED.

eafily polish'd.¹ This Stone is apt to split, for 'tis not equally hard, and it has knots in it. There are no setled Savages in the Island of Newfound-Land.² 'Tis true, the Eskimaux do sometimes cross over to it at the Streight of Belle Isle in great Sloops, with intent to surprise the Crew of the Fishermen upon the Coast call'd Petit Nord. Our Settlements are at Placentia, at the Island of St. Peter, and in the Bay of Trepassez.³ From Cape Rase to Chapeau Rouge, the Coast is very clean, but from Chapeau Rouge to Cape Rase, the Rocks render it dangerous.⁴ There are two considerable Inconveniences, that attend the landing upon this Island. In the first place, the Fogs are here so thick in the Summer, for twenty Leagues off into the Main, that the ablest and most expert Sailor dare not stand into the Land while they last: So that all Ships are oblig'd to lye bye for a clear day, in order to make the Land.

Trepassey Bay is the first large indentation southwest of Cape Race. The permanent French settlement here was broken up in 1713. See Prowse, History of Newfoundland (London, 1895), p. 542.—ED.

The author probably means breccia, a conglomerate of angular fragments. — ED.

² The aborigines of Newfoundland were few in number, and occupied chiefly the northern portion. They were known to the early French as Beothics, and exhibited an ineradicable hatred of the whites. After an act of treachery on their part, in 1810, they were nearly all exterminated. — Ed.

³ For Placentia, see p. 275, note 1, ante. The little island of St. Pierre was one of the earliest visited by French fishers in the sixteenth century, and by 1670 became a permanent French settlement, with slight fortifications. After the Treaty of Utrecht (1713), all French inhabitants were expelled; but in 1763, the islands of St. Pierre and Miquelon were retroceded to France, as a refuge for fishermen; the sovereignty is still in her hands, these now being, after the Newfoundland French Shore treaty (1904), her only possessions in North America, save those in the West Indies.

⁴ The first should be Cape Ray, not Race. Chapeau Rouge is the extremity of the great peninsula between Fortune and Placentia Bays. Eastward from this point, the coast is more wild and rocky than that to the west.—ED.

The fecond Inconveniency, which is yet greater, proceeds from the Currents which run to and again, without any perceivable variation, by which means the Ships are fometimes drove in upon the Coast, when they reckon upon ten Leagues offing. But, which is worst of all, the insensible motion of the rowling Waves, throw's 'em insensibly upon the Rocks, which they cannot possibly avoid, for want of ground to anchor upon. 'Twas by this means that the King's Ship the *Pretty* was lost in 1692, as well as a great many others upon several occasions.¹

[227] Of all our Settlements in North-America, Placentia is the Post of the greatest Importance and Service to the King, in regard that 'tis a place of refuge to the Ships that are oblig'd to put into a Harbour, when they go or come from Canada, and even to those which come from South-America, when they want to take in fresh Water or Provisions, and have sprung their Mast, or been dammag'd in a Storm. This place is situated in the Latitude of 47 Degrees, and some Minutes, almost at the bottom of the Bay that goes by the same name. The Bay is ten or twelve Leagues broad, and twenty odd Leagues long. The Fort stands upon the side of a Neck or narrow Streight, which is sixty Paces over, and six Fathoms water deep. The Ships that enter into the Port, are oblig'd to graze, (so to speak) upon the angle of the Bastions. The Port or Harbour is a League long, and a

¹ This was probably the ship "Joli," which under command of Monsieur Beaujeu conveyed La Salle's ill-fated colony to the Gulf of Mexico (1684). See Thwaites, *Hennepin's New Discovery* (Chicago, 1903), pp. 388-392, where in the original text of the reprint (London, 1698) it is misprinted "Toby."—ED.

quarter of a League over: Before the Port there's a large, fine road, which is a League and a half wide; but lies fo bleak to the North-West, and West-North-West Winds, the ftrongest and most boisterous Winds that are, that neither Cables nor Anchors, nor large flout Ships can withfland their furious shocks; tho' indeed these violent storms seldom happen but in the latter end of Autumn. The fame year that the Pretty was loft, the King loft another of 69 Guns call'd the Good, in this Road; and if the four or five other Ships that belong'd to the fame Squadron, had not took the precaution of steering into the Port, they had certainly underwent the same fate. This Road then which is only expos'd to the North-West, and West-North-West Winds, has some hidden Rocks on the North fide, befides those at Pointe Verte, where feveral of the Inhabitants are wont to fish. All these things you may see plainly upon the Plan that I sent you along with my 23d Letter.

[228] Commonly, there comes thirty or forty Ships from France to Placentia every year, and sometimes sixty. Some come with intent to sish, and others have no other design than to truck with the Inhabitants, who live in the Summer time on the other side of the Fort. The ground upon which their Houses stand, is call'd La grand Grave, for in effect, they have nothing but Gravel to spread their Cod-sish upon, in order to have 'em dry'd by the Sun after they are salted. The Inhabitants and the French Fishermen, send their Sloops every day two Leagues off the Port to pursue the Fishery; and some

times the Sloops return fo over-loaded, that they are in a manner bury'd in the Water. You cannot imagine how deep they fink, and 'tis impossible you should believe it, unless you saw it. The Fishery commences in the beginning of June, and is at an end about the middle of August. In the Harbour they catch a little fort of a fish, which they put upon their Hooks as a bait for the Cod.

Placentia is in great want of Gravel, which occasions the thinnels of the Inhabitants. If the Governours prefer'd the King's Service to Avarice, they might make it a confiderable Post, and a great many would make gravel Walks at their own charge; but as long as the Governours prey upon the fortunes of private Men, under the fair pretence of the King's Service, which is always in their Mouths, I can't fee that this Settlement will ever be inlarg'd or improv'd. Do's not the Governour difgrace his Prince, and fink the character of his Post, in turning Fisherman, Merchant, Vintner, and acting in the way of a thousand meaner and more Mechanical Trades? Is not this a piece of Tyranny? To force the Inhabitants to buy what Goods they want, out of fuch and fuch a Ship, and to fell their Cod to fuch other Ships as the Governour is interess'd in, and that as a principal Owner: To [229] appropriate to himself the Rigging and Tackle of the Ships that are cast away upon the Coast, to stop the Crew of Merchantmen for his own Fishery, to sell Habitations or Settlements, to stifle the bidding up for Effects fold by way of Auction that he may ingrofs them by his fole Authority, to change

the Provisions laid up in Magazines for his Majesty's Troops, to carry off the good Biskuit and put bad in the room of it, to make so much Beef and Bacon for the subsistance of the Garrison, to force the Inhabitants to send their Servants and Carpenters to some work, in which his Majesty's Service is less concern'd than his own Pocket: These, I say, are things that I take to be plain infractions of the Orders issued forth by Lewis the XIV. These are abuses that must be redress'd, if we would have the King to be well serv'd: And yet there's nothing done in it. For my part, I am unacquainted with the reason of the delay; those that have a mind to know, had best ask the Deputies of Monsieur de P * * *. I am fully perswaded, that all these Pyracies do not come to the King's Ear, for he's too just to suffer 'em.

To conclude; *Placentia* bears neither Corn, nor Rie, nor Peafe, for the Soil is good for nothing; not to mention, that if it were as good and as fertile as any in *Canada*, yet no body would give themselves the trouble to cultivate it; for one Man earns more in Cod-sishing in one Summer, than ten would do in the way of Agriculture. In the great Bay of *Placentia*, there are some little Harbours, (besides that of the Fort) which the *Biscay* Fishermen resort to. Such are the little and the great *Burin*, St. *Laurence*, *Martir*, *Chapeau Rouge*, ¹ &c.

The inlets here mentioned are all upon the western coast of Placentia Bay, and still retain practically their old names. Burin Inlet has at its entrance an island of the same name. "Martir" is the present Mortier Bay, being thus named for two well-known cartographers of the seventeenth century, Corneille and Pierre Mortier. Burin and St. Lawrence were early seats of shipbuilding.—ED.

A List of the Savage Nations of Canada.

Those in Acadia.

The Abenakis.

The Micmac.

The Canibas.

The Mabingans.

The Openangos.

The Soccokis.

The Etechemins.

These are all of 'em good Warriours; they are more active and less cruel than the Iroquese. Their Language differs a little from that of the Algonkins.1

The Nations that lye upon the River of St. Laurence, from the Sea to Monreal.

The Papinachois.

The Mountaneers. \range These speak the Algonkin Language.

The Gaspesians.

The Hurons of Loreto, the Iroquese Tongue.

The Abenakis of Scilleri.

The Algonkin Language.

The Algonkins.

The Agnies of the Fall call'd Saut St. Louis; they speak the Iroquese Language, and are good Warriours.

The Iroquese of the Mountain of Monreal; they speak the Iroquese Language, and are a brave People.2

¹ For these tribes see pp. 90, 327, 328, ante. The Etechemins - nomads, whom the French found it difficult to convert - occupied the region from the Penobscot east to beyond St. John River, and in 1677 numbered from four to five hundred. The remnants of one Etechemin tribe are the so-called Quoddy Indians of to-day. - ED.

² For the Papinachois, see p. 261, note 2, ante. They were one of the tribe of the Montagnais (Mountaineers), by which term the French designated the wander-

Those upon the Lake of Hurons.

The Hurons, the Iroquese Language.

The Outaouas.

The Nockes.

The Attikamek.

The Nockes.
The Missingues.
The Algorian Language.

The Outebipoues, alias Sauteurs, good Warriours.1

ing Algonquian bands north of the St. Lawrence, among whom they had missions. As the name indicates, the Gaspesiens were the aborigines of Gaspé, extending

from the territory of the Etechemins northeast to the St. Lawrence. In 1677 there were from four to five hundred of these savages, whom the Jesuits found gentle and tractable.

The other tribes mentioned in this division are the Indians of the mission colonies. For Lorette, see p. 48, note 1, ante; for Sillery, p. 49, note 1; for the mission of Sault St. Louis to the Agnies (Mohawks), p. 56, note 1; for that of La Montagne, p. 55, note 2. - ED.

¹ The Huron confederacy was one of the largest and most enlightened bodies of North American Indians. When first encountered by the French they numbered about 16,000, and had agricultural villages in the region between Lake Simcoe and Georgian Bay — see p. 154, note 2, ante. An important Jesuit mission was founded in the Huron country (Huronia, in Jesuit annals), but was destroyed and the Hurons dispersed by Iroquois war-raids (1648-49) — see Jesuit Relations, i, pp. 21-27.

Ottawa (Outaouat) was the name applied by the early French to the Northwestern Algonquians. When first encountered, they dwelt chiefly upon Manitoulin Island, in Lake Huron, whither they had sought an asylum from the Iroquois - see p. 153, note 2, ante. Later, their chief habitat was about Mackinac. They were especially faithful to French interests, and Pontiac was an Ottawa chief. The remnants of this tribe were removed to Indian Territory.

For the Nockés and Mississagues, see p. 317, note 1, ante.

The Attikamek (Attikamègues) were a Montagnais tribe dwelling chiefly upon the upper St. Maurice River, and trading with the Western Indians. They were destroyed by the ravages of the Iroquois, and an epidemic of small-pox.

For the Saulteurs (men of the Sault), by which term the French designated the entire Chippewa (Ojibwa) nation, whether living at Sault Ste. Marie or elsewhere, see p. 149, note 1, ante. - ED.

[231] Upon the Ilinese Lake, and the adjacent Country.

Some Ilinese at Chegakou.

The Oumamis, good Warriours.

The Maskoutens.

The Kikapous, good Warriours.

The Outagamis, good Warriours.

The Malomimis.

The Pouteouatamis.

The Ojatinons, good Warriours.

The Sakis.

They speak the Algonkin Language, and are a sprightly active fort of People.¹

In the Neighbourhood of the Lake of Frontenac.

The Tonontouans.

The Goyoguans.

The Onnotagues.

These speak a different Language from the Algonkin.

The Onnoyoutes and Agnies, at a small distance.2

¹ For the Illinois (Ilinese) and Miami (Oumamis), see p. 77, note 1, ante. The Ouiatonon (Ojatinons) were a Miami tribe, later settled in western Indiana, and known to the English as Weas.

For the Mascouten and Kickapoo, see p. 174, note 2; for the Outagami (Fox) and Sauk (Sakis), p. 175, note 2; for the Menominee (Malomimis) and Potawatomi (Pouteouatamis), p. 168, note 2. These dwelt for the most part in Wisconsin, which was more densely populated with aborigines than any other Northwestern state.—Ed.

² These were the Iroquois, for whom see p. 58, note 1, ante. — Ed.

Near the River of the Outaouas.

The Tabitibi.

The Monzoni.

The Machakandibi.

The Nopemen d'Achirini.

The Nepisirini.

The Temiskamink.

They speak the Algonkin Language, and all of 'em are very cowardly.1

To the North of Mississipi, and upon the Confines of the Upper Lake, and Hudson's Bay.

The Nadouessis.

The Assimpouals.

The Sonkaskitons.

The Ouadbatons.

The Atintons.

The Cliftinos brave Warriour's and active brisk Men.

The Ekimaux.

These speak Algonkin.2

¹The Abittibi (Tabitibi) were the Indians of the lake and river of that name, tributary of the Moose. In 1760 the French maintained a post upon Abittibi Lake. The Monsoni lived in the eastern part of Rupert Land, but wandered widely, some of that nation being present at Sault Ste. Marie when St. Lusson took possession of the Northwest (1671).

For the identification of Machakandibi, see p. 315, note 1, ante.

The Achirigouans (Nopemen d'Achirini) and Nipissing (Nepisirini) were kindred tribes, living north of the lake named for the latter. Charlevoix says that they were the original Algonquians, and spoke the language in its purity. There are now about two hundred of the tribe on their reservation on Lake Nipissing.

The Temiscaming (Temiskamink) Indians took their name from that of the lake, which signified "deep." About two hundred still frequent the agency on Lake

Temiscaming in northern Ontario. - ED.

² Lahontan is mistaken in stating that these tribes spoke the Algonquian language

[232] A List of the Animals of the South Countries of Canada.

Wild Beeves.

Little Stags or Harts.

Roebucks of three different Species.

Wolves, such as we have in Europe.

Lynx's, fuch as we have in Europe.

Michibichi, a fort of bastard Tygre.

Ferrets
Weefels. fuch as we have in Europe.

Ash-colour'd Squirrels.

Hares. Rabbets. fuch as we have in Europe.

Badgers, fuch as we have in Europe.

White Beavers, but very scarce.

Reddish Bears.

Musk Rats.

Reddish Foxes, as in Europe.

Crocodiles in the Missipi.

Offa, an Animal like a Hare, upon the Miffifipi.

[—] another evidence of his lack of knowledge of the Siouan country. Of all the tribes enumerated, the Cristinaux (Clistini, Cree) were the only members of that stock, although intimately associated with the Assinboin (Assimpouals) — see p. 309, note 1, ante.

With the exception of the Eskimo (Ekimaux), the other tribes are all Siouan (Dakotan)—see p. 175, note 3, ante. The Assiniboin separated from the Yankton tribe of Dakota, moved north and west, and are still one of the strongest bands of the Northwest. The Chonkasketons (Sonkaskitons) were "people of the fortified village"; the Wahpetons (Ouadebatons), a branch of the Issati (Santee); the Tetons (Atintons) a fierce tribe of western Sioux, whose later habitat was the Upper Missouri River. See Thwaites (ed.), Original Journals of Lewis and Clark Expedition (New York, 1904), index; also Wis. Hist. Colls., xvi, pp. 193, 194.—Ed.

A List of the Animals of the North Countries of Canada.

Orignals or Elks.

Caribous or wild Affes.

Black Foxes.

Silver colour'd Foxes.

A fort of wild Cats, call'd Enfans du Diable, or the Devil's Children.

Carcaious, an Animal not unlike a Badger.

Porcupines.

Fontereaux, an Amphibious fort of little Pole-Cats.

Martins.

Pole-Cats, fuch as we have in Europe.

Black Bears.

[233] White Bears.

Siffleurs, an Animal that makes a whizzing noife.

Flying Squirrels.

White Hares.

Beavers.

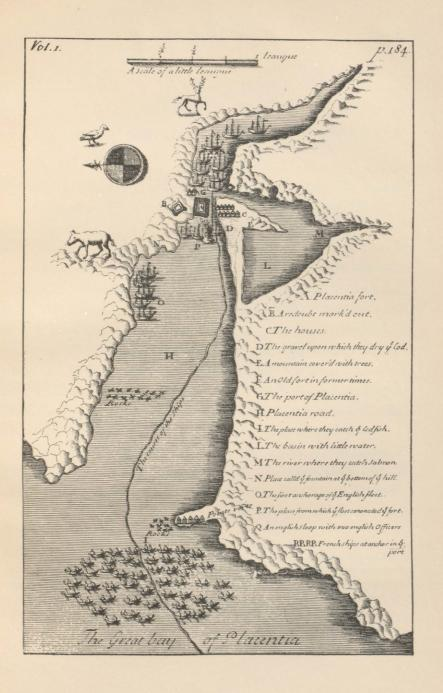
Otters.


Musk-Rats.

Suisse Squirrels, or a fort of Squirrels, whose Hair resembles a Suisse's Doublet.

Great Harts.

Sea-Wolves or Calves.





A Description of such Animals or Beasts, as are not mention'd in the Letters.

THE Michibichi is a fort of Tyger, only 'tis The Animals lefs than the common Tyger, and not fo of the South much speckl'd. As soon as it descries a Man, it runs away, and climbs up the first Tree it meets with. It attacks all brute Animals whatsoever, and conquers 'em with ease; and, which is very singular and peculiar to it above all other Animals, it runs in to the affistance of the Savages, when they pursue Bears and wild Beeves; upon such occasions it makes as if 'twere affraid of no body, and fally's out with sury upon the hunted Animal. The Savages call these Animals a fort of Manitous, that is, Spirits that love Men; and 'tis upon that score they esteem and respect 'em to such a degree, that they would choose rather to die, than to kill one of 'em.1

The white Beavers are much valued, upon the account of their being uncommon, though at the same time, their Hair is neither so large nor so fine as that of the common Beavers. As there are but few of these white Beavers, so those which are quite black are very scarce.²

¹ The animal here described as "Michibichi" is undoubtedly the puma or American tiger-cat (Felis concolor). Marquette describes one that he saw swimming a river, and one of the Jesuit missionaries gives this title to a manitou. Consult Jesuit Relations, lix, p. 109; lxvii, pp. 159, 161.—ED.

² The white beaver is an albino of the ordinary Castor canadensis, and is very

[234] The Reddish Bears are mischievous Creatures, for they fall siercely upon the Huntsmen, whereas the black ones fly from 'em. The former sort are less, and more nimble than the latter.¹

The Crocodiles of Missippi, are exactly the same with those of the Nile and other places. I have feen that Crocodile that is at Engolisma in Aquitaine, and find that it has the same figure with these, only 'tis somewhat less. The most usual method that the Savages have for taking 'em alive, is to throw great Wreaths or Cords made of the barks of Trees with a running knot, upon their Neck, the middle of their Body, their Paws, &c. After they are thus fiez'd, they shut 'em up between ten or twelve Stakes, and there tie 'em after their Belly is turn'd upwards. While they lie in this posture, they flea 'em without touching their Head or their Tail, and give 'em a Coat of Fir-bark, to which they fet fire, having cut the Ropes that keep'd 'em fast. Upon such occasions, these Animals make a fearful houling and crying. To conclude, the Savages are frequently swallow'd up by these Creatures, whether in swimming over a River, or in sleeping upon its Banks. Arioste in the 68 Diapason of his 15th Song, gives this Description of a Crocodile.

> Vive sub lito è dentro a la Riviera, Ei Corpi Umani son le sue Vivande, De le Persone misere è incaute, Di Viandanti è d'inselice naute.

rare. The black beaver is less unusual, but only about one in ten thousand is found of this color. See Martin, Castorologia, p. 39.—Ed.

¹ It is still a question among naturalists whether the cinnamon bear and the ordi-

That is, it lives both in the River, and upon its Banks; it squashes People with its murdering Tooth; it feeds upon the Bodies of poor Travellers, of unfortunate Passengers, and Sailours.¹

The Ossa, are little Animals like Hares, and resemble 'em in every thing, excepting the Ears and Hind-seet. They run, and cannot climb. Their [235] Females have a Bag under their Belly, where their young ones enter upon a pursuit, in order to save themselves along with the Mother, who immediately betakes her self to slight.²

The Silver-colour'd Foxes are of the same The Animals shape with those of Europe, as well as the black or Beasts of the ones. The black ones are very scarce, and who-sover catches one, is sure to sell it for its weight tries. in Gold. This species is met with only in the coldest Countries.

The White Bears are a monstrous Animal, and extraordinary long; their Head has a formidable Aspect, and their Hair is very large and thick; they are so fierce, that they'll come and attack a Sloop in the Sea, with seven or eight Men in it. 'Tis said, that they'll swim six or seven Leagues without being tyr'd. They live upon Fish and Shells upon the Sea-

nary black bear (*Ursus americanus*) are two species or one. Huntsmen, however, usually discriminate, as Lahontan does. — Ed.

¹ It is possible that Lahontan received his description of the crocodile (Alligator mississippiensis) from some members of La Salle's ill-fated colony, whose survivors he met at Mackinac. See p. 145, ante. — Ed.

² The ordinary opossum of North America (Didelphys virginiana). — ED.

shoar, from whence they seldom straggle far. I never saw but one of 'em in my Life-time, which had certainly tore me to pieces, if I had not spy'd it at a distance, and so had time to run back for shelter to Fort Louis at Placentia.¹

The Flying Squirrels are as big as a large Rat, and of a greyish white colour. They are as drousie, as those of the other Species are watchful. They are call'd Flying Squirrels, in regard that they sly from one Tree to another, by the means of a certain Skin which stretches it self out in the form of a Wing, when they make these little Flights.

The White Hares are only fuch in Winter, for as foon as the Spring comes on, they begin to turn grayish, and by degrees recover the same colour as our Hares have in France, which they hold till the end of Autumn.

The Suisse Squirrels are little Animals, refembling little Rats.² The Epithet of Suisse is bestow'd upon 'em, in regard that the Hair which covers their Body, [236] is streak'd with black and white, and resembles a Suisse's Doublet; and that these streaks make a ring on each Thigh, which bears a great deal of resemblance to a Suisse's Cap.

The large Stags are neither higher nor thicker, than those we have in Europe; but they are call'd large in proportion

¹ Lahontan must refer here to the polar bear (*Thallassartos maritimus*), which occasionally ventures as far as the southern coast of Newfoundland.—ED.

² The well-known flying squirrel (Sciuropterus volucella) is well described. Several of the North American hares change color as thus noted; probably Lahontan means Lepus timidus, var. arcticus. The Swiss squirrel is either a chipmunk (Tamias striatus) or a ground-squirrel (Spermophile tridecemlineatus). See Jesuit Relations, vi, p. 315.—Ed.

to two other Species of Harts that frequent the Southern Countries. The leffer fort affords the most delicious Meat.

The Sea-Wolves, which some call Sea-Calves, are as big as Mastiss. They are almost always in the Water, or at least they never go far from the Sea side. These Animals do not walk so much as they crawl, for when they raise themselves out of the Water, they only creep upon the Sand or Clay. Their Head has the form of an Otter's Head, and their Feet, which have no Legs, resemble those of a Goose. The Female kind bring forth their young ones upon the Rocks, or upon some little Islands, just by the Sea. The Sea-Wolves live upon Fish, and resort to cold Countries. There's a prodigious number of 'em about the Mouth of the River of St. Laurence.

As for the remaining Animals of Canada, I gave you an account of 'em in my Letters. I will not offer to shew you what methods the Savages take to catch or kill all these Animals, for such an undertaking would be endless. This I can assure you of in the general, that they rarely go a Hunting to no purpose, and that they make no use of their Dogs, but in the Hunting of Elks, and sometimes in Hunting of Beavers, as you shall see under the Head of the Diversions of Hunting and Shooting among the Savages.

¹ The ordinary seal (*Phoca vitulina*), often called sea-calf, from the sound it emits. — Ep.

[237] A List of the Fowl or Birds that frequent the South Countries of Canada.

fuch as we have in Europe.

Vultures.

Huards, a River-fowl as big as a Goofe.

Swans.

Black Geefe.

Black Ducks.

Plungeons.

Coots.

Rayles.

Turkeys.

Red Partridges.

Pheafants.

Large Eagles.

Cranes.

Blackbirds. \ fuch as we have in Europe.

Thrushes.

Wood-Pigeons.

Parrots.

Ravens. Swallows. I fuch as we have in Europe.

Several forts of Birds of Prey that are not known in Europe.

Nightingales unknown in Europe, as well as feveral other little Birds of different colours, particularly that call'd Oiseau Mouche, a very little Bird resembling a Fly; and great quantities of Pelicans.

The Birds of the North Countries of Canada.

Bustards.
White Geese.

Ducks of ten or twelve forts.

Teals.

Sea-Mews.

Grelans.

Sterlets.

[238] Sea-Parrots.

Moyacks.

Cormorants.

Heath-Cocks.

Snipes.

Plungeons.

Plovers.

Lapwings.

Herns.

Courbeious.

The Water-Fowl

call'd Chevalier.

Beateurs de Faux, a Fowl as big as a Quail.

White Partridges.

Large black Partridges.

Reddish Partridges.

Woodhens.

Turtledoves.

fuch as we have in Europe.