

ed. C 17666. - R. V.

SH 82-C1610d

# CANADIAN PACIFIC RAILWAY,

Sandford Fleming, Engineer-in-Chief.

## MAPS AND CHARTS

TO ACCOMPANY REPORT

ON THE

# EXPLORATIONS AND SURVEYS

Up to January, 1874.



Sheet No. 8.—MAP OF THE COUNTRY, WITHIN THE ROCKY MOUNTAIN ZONE, SHEWING THE SEVERAL ROUTES SURVEYED, EXPLORED AND PROJECTED.

Sheet No. 10.—MAP OF THE COUNTRY BETWEEN THE PROVINCES OF ONTARIO, QUEBEC AND MANITOBA.

Sheet No. 11.—DIAGRAMS RELATING TO NAVIGATION OF THE LAKES AND RIVERS OF THE PRAIRIE REGION.

Sheet No. 13.—CHART OF THUNDER BAY, LAKE SUPERIOR.

Sheet No. 14.—CHART OF NEPIGON BAY.

Sheet No. 15.—PLANS OF THE RIVERS KAMINISTIQUA AND NEPIGON.

Sheet No. 16.—CHART OF THE COAST OF BRITISH COLUMBIA BETWEEN THE 51ST AND 55TH PARALLELS OF NORTH LATITUDE.

*Sheets 1 to 7, and 9 and 12, are bound with the Report.*

SH 82  
C1610  
C.1

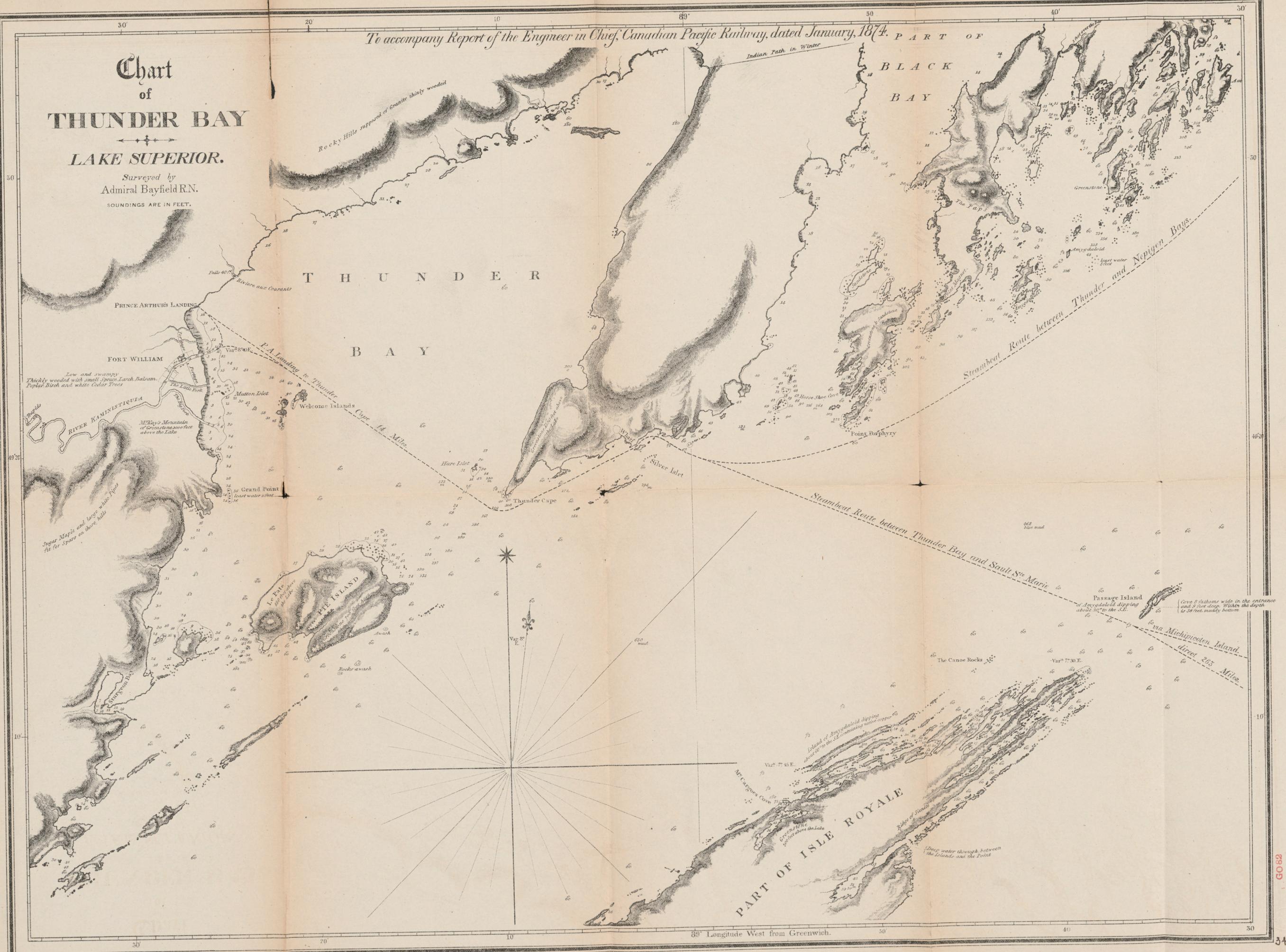




# Chart of THUNDER BAY LAKE SUPERIOR.

Surveyed by Admiral Bayfield R.N.  
SOUNDINGS ARE IN FEET.

To accompany Report of the Engineer in Chief, Canadian Pacific Railway, dated January, 1874.



Rocky Hills supposed of Granite thinly wooded

Indian Path in Winter

BLACK BAY

THUNDER BAY

Steamboat Route between Thunder and Nipigon Bays

Steamboat Route between Thunder Bay and Sault Ste Marie

Passage Island of Amygdaloid dipping about 30° to the S.E. (Cove 8 fathoms wide in the entrance and 3 feet deep. Water the depth to 30 feet muddy bottom)

Isle Michipicoten Island direct 205 Miles

PART OF ISLE ROYALE

89° Longitude West from Greenwich.

GO 82  
C 16  
1874

34640

To accompany Report of the Engineer-in-Chief, Canadian Pacific Railway, dated January, 1874.

# Chart of NEPIGON BAY LAKE SUPERIOR.

Surveyed by  
Admiral Bayfield, R.N.

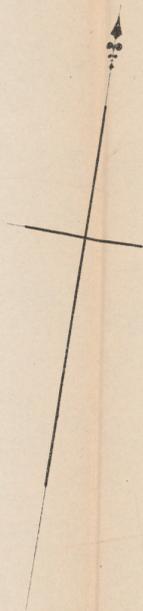
THE SOUNDINGS ARE IN FEET



G082  
C16  
1874


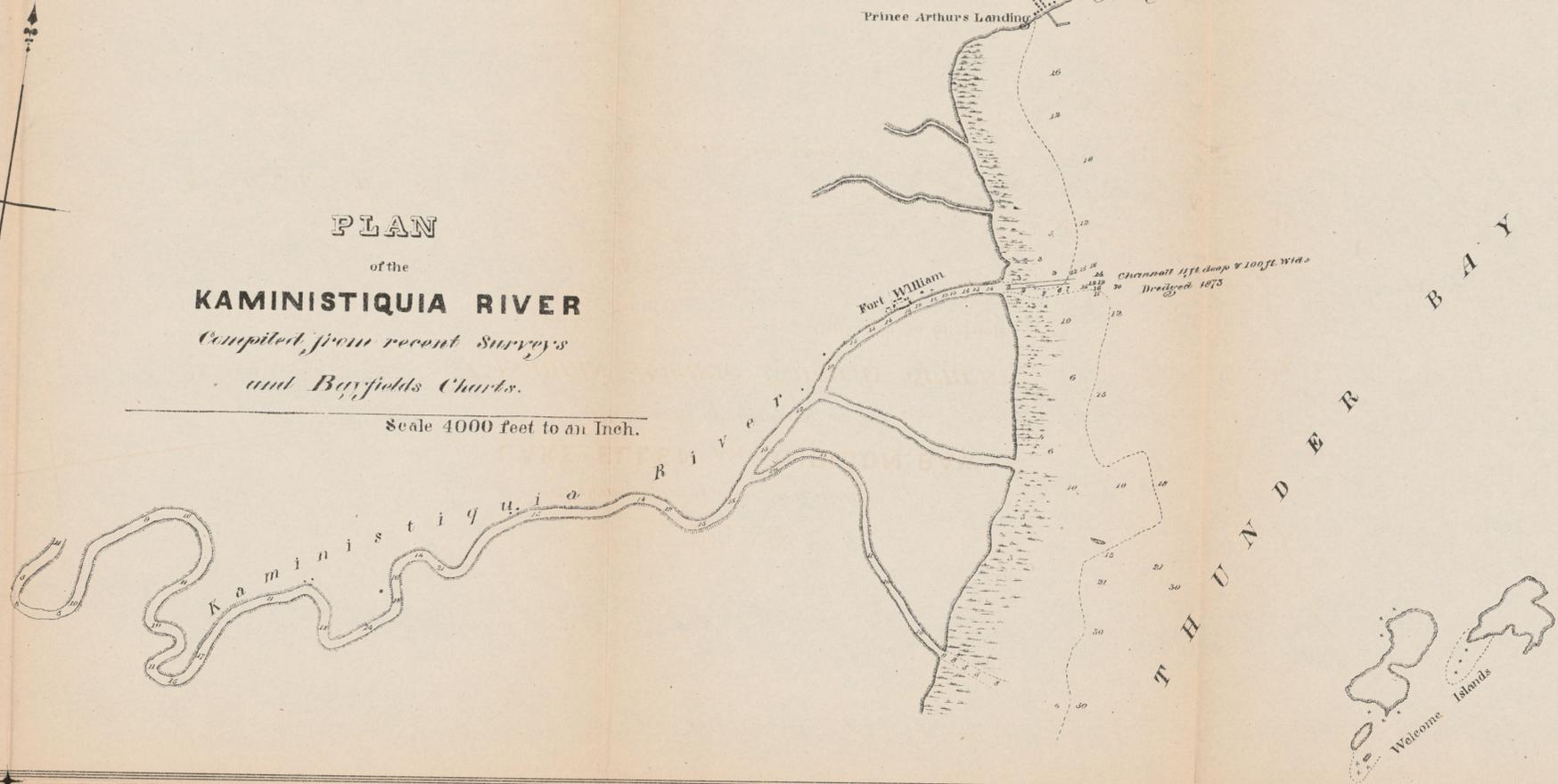
34C40

To accompany Report of the Engineer in Chief, Canadian Pacific Railway, dated January, 1874.



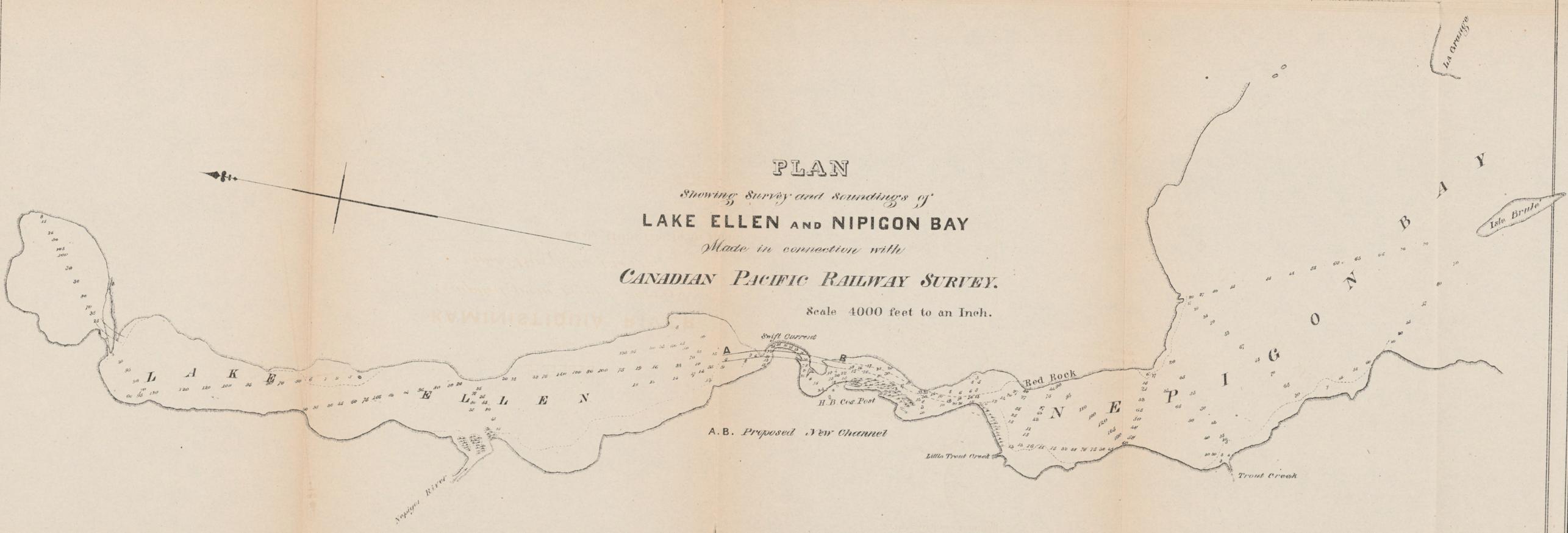
**PLAN**  
of the  
**KAMINISTIQUIA RIVER**  
*Compiled from recent Surveys  
and Bayfields Charts.*

Scale 4000 feet to an Inch.



**PLAN**  
*Showing Survey and Soundings of*  
**LAKE ELLEN AND NIPIGON BAY**  
*Made in connection with*  
**CANADIAN PACIFIC RAILWAY SURVEY.**

Scale 4000 feet to an Inch.



G082  
C16  
1874

To accompany Report of the Engineer in Chief, Canadian Pacific Railway, dated January, 1874.

# Chart OF THE COAST OF BRITISH COLUMBIA

North of Latitude 51°

CHIEFLY FROM CAPT. VANCOUVER'S SURVEYS  
IN 1792 AND 1793

SOUNDINGS IN FATHOMS



The Deshayes Litho & Publ. Comp Montreal, Lith.

4075579